Pedro "Pete" M. Sanchez, Mayor Lori Wilson, Mayor Pro-Tem Jane Day Michael J. Hudson Michael A. Segala



First and Third Tuesday Every Month

AGENDA

SPECIAL MEETING OF THE SUISUN CITY COUNCIL TUESDAY, MAY 19, 2015

5:30 P.M.

SUISUN CITY COUNCIL CHAMBERS -- 701 CIVIC CENTER BOULEVARD -- SUISUN CITY, CALIFORNIA

TELECONFERENCE NOTICE

Pursuant to Government Code Section 54953, Subdivision (b), the following City Council meeting includes teleconference participation by Council Member Jane Day from: 301 Morgan Street, Suisun City, CA 94585.

ROLL CALL

Council Members

PUBLIC COMMENT

(Requests by citizens to discuss any matter under our jurisdiction other than an item posted on this agenda per California Government Code §54954.3 allowing 3 minutes to each speaker).

CONFLICT OF INTEREST NOTIFICATION

(Any items on this agenda that might be a conflict of interest to any Councilmembers / Boardmembers should be identified at this time.)

CLOSED SESSION

Pursuant to California Government Code section 54950 the Suisun City Council will hold a Closed Session for the purpose of:

City Council

1. CONFERENCE WITH REAL PROPERTY NEGOTIATOR

Pursuant to California Government Code Section 54956.8., the City Council of the City of Suisun City will hold a Closed Session for the purpose of Conference with Real Property Negotiator.

Property Under Negotiation: APN 0174-160-070

Agency Negotiator: Suzanne Bragdon, City Manager, Ronald C. Anderson, Jr., Assistant City Manager/Administrative Services, Jason Garben, Development Services Director, Mick Jessop, Recreation and Community Services, Anne Lanphar, Attorney

Negotiating Parties: Pacific Infinity/Cepeda Baseball Under Negotiations: Real property terms and payment

2. CONFERENCE WITH LEGAL COUNSEL--ANTICIPATED LITIGATION

Significant exposure to litigation pursuant to Government Code Section 54956.9(b): One potential case.

CONVENE OPEN SESSION

Announcement of Actions Taken, if any, in Closed Session.

ADJOURNMENT

A complete packet of information containing staff reports and exhibits related to each item for the open session of this meeting, and provided to the City Council, are available for public review at least 72 hours prior to a Council/Agency/Authority Meeting at Suisun City Hall 701 Civic Center Blvd., Suisun City. Agenda related writings or documents provided to a majority of the Council/Board/Commissioners less than 72 hours prior to a Council/Agency/Authority meeting related to an agenda item for the open session of this meeting will be made available for public inspection during normal business hours. An agenda packet is also located at the entrance to the Council Chambers during the meeting for public review. The City may charge photocopying charges for requested copies of such documents. Assistive listening devices may be obtained at the meeting

PLEASE NOTE:

- The City Council/Agency/Authority hopes to conclude its public business by 11:00 P.M. Ordinarily, no new items will be taken up after the 11:00 P.M. cutoff and any items remaining will be agendized for the next meeting. The agendas have been prepared with the hope that all items scheduled will be discussed within the time allowed.
- Suisun City is committed to providing full access to these proceedings; individuals with special needs may call 421-7300.
- Agendas are posted at least 72 hours in advance of regular meetings a Suisun City Hall, 701 Civic Center Boulevard, Suisun City, CA.
 Agendas may be posted at other Suisun City locations including the Suisun City Fire Station, 621 Pintail Drive, Suisun City, CA, and the Suisun City Senior Center, 318 Merganser Drive, Suisun City, CA.

Pedro "Pete" M. Sanchez, Mayor Lori Wilson, Mayor Pro-Tem Jane Day Michael J. Hudson Michael A. Segala



CITY COUNCIL MEETING

First and Third Tuesday Every Month

AGENDA

REGULAR MEETING OF THE SUISUN CITY COUNCIL

SUISUN CITY COUNCIL ACTING AS SUCCESSOR AGENCY TO THE REDEVELOPMENT AGENCY OF THE CITY OF SUISUN CITY,

AND HOUSING AUTHORITY

TUESDAY, MAY 19, 2015

7:00 P.M.

SUISUN CITY COUNCIL CHAMBERS -- 701 CIVIC CENTER BOULEVARD -- SUISUN CITY, CALIFORNIA

NOTICE

Pursuant to Government Code Section 54953, Subdivision (b), the following Council/Successor Agency/Housing Authority includes teleconference participation by Councilmember Jane Day from: 301 Morgan Street, Suisun City, CA 94585.

(Next Ord. No. -730)

(Next City Council Res. No. 2 015 – 49)

Next Suisun City Council Acting as Successor Agency Res. No. SA2015 – 01)

(Next Housing Authority Res. No. HA2015 – 03)

ROLL CALL

Council / Board Members Pledge of Allegiance Invocation

PUBLIC COMMENT

(Requests by citizens to discuss any matter under our jurisdiction other than an item posted on this agenda per California Government Code §54954.3 allowing 3 minutes to each speaker).

REPORTS: (Informational items only.)

- 1. Mayor/Council Chair/Boardmembers
- 2. City Manager/Executive Director/Staff
 - a. Traffic Committee Report May 19, 2015 (O'Brien)

PRESENTATIONS/APPOINTMENTS

(Presentations, Awards, Proclamations, Appointments).

3. Introduction and Swearing-in of new Suisun City Police Commander Andrew White-(Mattos).

- 4. Presentation of Proclamation to Building and Public Works Department Proclaiming May 10 17, 2015 as "Public Works Week".
- 5. Presentation by Nathaniel Atherstone, Transportation Manager, Fairfield and Suisun Transit (FAST) Regarding FAST Route Changes Related to Walmart.

CONSENT CALENDAR

Consent calendar items requiring little or no discussion may be acted upon with one motion.

City Council

- Council Adoption of Resolution No. 2015—: Authorizing the City Manager to Execute a
 Memorandum of Understanding with Rising Sun Energy Center for Its California Youth Energy
 Services (CYES) Program (Kasperson).
- 7. Council Adoption of Resolution No. 2015-___: Adopting the 13th Amendment to the Annual Appropriation Resolution No. 2014-46 to Appropriate a Donation Made by the Suisun City Police and Fire Boosters to the Fire Department for Remodeling the Kitchen and Bathroom at the Fire Station (O'Brien).
- 8. Council Adoption of Resolution No. 2015-___: Initiating Proceedings, Preliminarily Approving the Annual Engineer's Reports, and Declaring Its Intention to Levy and Collect Assessments for the Suisun City Maintenance Assessment Districts for Fiscal Year 2015-16 (Kasperson).
- 9. Initiate and Provide Intent to the Levy and Collection of Assessments for the Parking Benefit Assessment District (Kasperson).
 - a. Council Adoption of Resolution No. 2015-___: Initiating Proceedings for the Levy and Collection of Assessments for the McCoy Creek Parking Benefit Assessment District for Fiscal Year 2015-16
 - b. Council Adoption of Resolution No. 2015-___: Declaring Its Intention to Order Assessments for a Previously Approved Benefit Assessment District Pursuant to the Benefit Assessment Act of 1982, Preliminary Approving an Engineer's Report in Connection with Such District and Appointing a Time and Place for the Comment (Public Hearing) on the Engineer's Report for Fiscal Year 2015-16
- 10. Council Adoption of Resolution No. 2015-___: Authorizing the City Manager to Enter into a Construction Contract on the City's Behalf with St Francis Electric for the Walters Road and Pintail Drive Traffic Signal Project (Kasperson).
- 11. Council Adoption of Resolution No. 2015-__: Authorizing the City Manager to Execute a Professional Services Agreement on the City's Behalf with Athens Administrators for Workers' Compensation Claims Administration Services (Anderson).
- 12. Council Adoption of Resolution No. 2015-__: Adopting Terms and Conditions for Reimbursements for Suisun City Fire Department Mutual Aid Responses under the California Fire Assistance Agreement (O'Brien).
- 13. Council Adoption of Resolution No. 2015-__: Joining with Solano County to Recognize and Commemorate the Eight Solano County Residents Who Have Lost Their Lives Since September 11, 2001 in the Global War on Terror (Bragdon).

Joint City Council / Suisun City Council Acting as Successor Agency/Housing Authority

14. Council/Agency Authority Accept the Investment Report for the Quarter Ending March 31, 2015 – (Anderson).

Joint City Council / Suisun City Council Acting as Successor Agency

15. Council/Agency Approval of the April 2015 Payroll Warrants in the amount of \$348,350.23. Council/Agency Approval of the April 2015 Payable Warrants in the amount of \$640,360.25 – (Finance).

GENERAL BUSINESS

- 16. Establishment of an Industrial Land Use Category for the Community Facilities District (Anderson).
 - a. Council Adoption of Resolution No. 2015-__: Approving Amended and Restated Local Goals and Policies Concerning Use of Mello-Roos Community Facilities Act of 1982; and
 - b. Council Adoption of Resolution No. 2015-__: Accepting a Petition from Four Seasons Self Storage and Determining that the Special Tax shall not be Levied on Certain Property; and
 - c. Council Adoption of Resolution No. 2015-__: Adopting a Resolution of Intention to Establish a Community Facilities District.

PUBLIC HEARINGS

City Council

- 17. Public Hearing: 2015-2023 Housing Element Update (Kearns/Garben)
 - a. Council Adoption of Resolution No. 2015-___: Adopting an Initial Study/Negative Declaration for the 2015-2023 Housing Element Update.
 - b. Council Adoption of Resolution No. 2015-___: Adopting the 2015-2023 Housing Element Update.

<u>ADJOURNMENT</u>

A complete packet of information containing staff reports and exhibits related to each item for the open session of this meeting, and provided to the City Council, are available for public review at least 72 hours prior to a Council/Agency/Authority Meeting at Suisun City Hall 701 Civic Center Blvd., Suisun City. Agenda related writings or documents provided to a majority of the Council/Board/Commissioners less than 72 hours prior to a Council/Agency/Authority meeting related to an agenda item for the open session of this meeting will be made available for public inspection during normal business hours. An agenda packet is also located at the entrance to the Council Chambers during the meeting for public review. The City may charge photocopying charges for requested copies of such documents. Assistive listening devices may be obtained at the meeting

PLEASE NOTE:

- The City Council/Agency/Authority hopes to conclude its public business by 11:00 P.M. Ordinarily, no new items will be taken up after the 11:00 P.M. cutoff and any items remaining will be agendized for the next meeting. The agendas have been prepared with the hope that all items scheduled will be discussed within the time allowed.
- Suisun City is committed to providing full access to these proceedings; individuals with special needs may call 421-7300.
- Agendas are posted at least 72 hours in advance of regular meetings at Suisun City Hall, 701 Civic Center Boulevard, Suisun City, CA. Agendas
 may be posted at other Suisun City locations including the Suisun City Fire Station, 621 Pintail Drive, Suisun City, CA, and the Suisun City Senior
 Center, 318 Merganser Drive, Suisun City, CA.

AGENDA TRANSMITTAL

MEETING DATE: May 19, 2015

CITY AGENDA ITEM: Traffic Committee Report May 19, 2015.

FISCAL IMPACT: None at this time.

BACKGROUND: The Traffic Committee (TC) is a made up with department heads or their assignees to advise the City Council and/or make recommendations on traffic issues. The TC investigates complaints from the community, reviews plans for new development and streets, and reviews ongoing traffic issues.

The committee membership includes the Police, Fire, Building, Planning and Engineering. The TC meets and reports to the City Council quarterly, unless pressing issues require immediate attention.

STAFF REPORT: The May 19, 2015 Traffic Report is as follows:

- Police will continue enhanced traffic enforcement patrols and place the radar trailer to slow traffic on:
 - o Fulmar
 - o Klamath
 - o Lawler Ranch Parkway
- Public Works is looking for engineering solutions for traffic calming on Lawler Ranch Parkway. Some considerations are:
 - o Small traffic islands at a cross street.
 - o Adding a bike lane to narrow the street.
- Sunset and Railroad east side; will look for funds to add more lane direction signs:
 - o Merge arrow and right-turn arrows near the Railroad (west) and Sunset.
- Parking
 - o Public Works will place "Park in designated spaces only" at the four main entrances to Petersen Ranch. This will allow PD to issue citations.
 - Victorian Village PD will write an informational letter to the residents to correct parking issues in the alleys. Then enforcement will be started.

STAFF RECOMMENDATION: It is recommended that the City Council receive and file the Traffic Report.


ATTACHMENTS:


1. PowerPoint


PREPARED BY: REVIEWED/APPROVED BY:


Mike O'Brien, Fire Chief Suzanne Bragdon, City Manager


ITEM 2.a Attachment 1











Office of the Mayor

Suisun City, California

Proclamation



WHEREAS, Public Works services provided in our community, such as water supply, sewers, streets and highways, solid waste collection, weed abatement & landscape maintenance beautification efforts on City-owned rights of way, public buildings, and trees throughout the City, are an integral part of our citizens' everyday lives that affect the health, safety, welfare and comfort of this community; and

WHEREAS, the quality and effectiveness of our facilities, as well as their planning, design, and construction, is vitally dependent upon the efforts, skill and efficiency of our qualified Public Works Staff, and

WHEREAS, the health, safety and comfort of this community greatly depends on these facilities and services and contribute to the quality of life that residents and visitors alike enjoy and rely upon from the City of Suisin City; and

WHEREAS, it is our desire to demonstrate the City's appreciation for the efforts and activities performed by employees in the Public Works Department and our belief that our employees are truly among our most valuable assources.

WHEREAS, the year 2015 marks the 55th annual National Public Works Week sponsored by the American Public Works Association;

NOW, THEREFORE, I Pete Sanchez, Mayor of the City of Suisun City, on behalf of the City Council, do hereby proclaim May 17-23, 2015, as


"Public Works Week"

in the City of Suisun City, and encourage residents to acquaint themselves with the issues involved in providing our community public works services and to recognize the contributions which public works officials make every day to our health, safety, comfort, and quality of life.

In witness	whereof A	have h	ereunto	set my
hand and c	oused this	seal to	be affix	εd.

Pete Sanchez, Nayor

DATE ______ May-5, 2015





Y OF FAIRFIELD

Founded 1856

Incorporated December 12, 1903

707.434.3800 FAX: 707.426.3298

Home of Travis Air Force Base

May 6, 2015

2000 CADENASSO DRIVE

FAIRFIELD, CA 94533

COUNCIL

Mayor Harry T. Price 707.428.7395

Vice-Mayor Chuck Timm 707 429 6298

Councilmembers 707.429.6298

Pam Bertani

Catherine Mov

Rick Vaccaro

City Manager David A. White 707.428.7400

City Attorney Gregory W. Stepanicich 707.428.7419

City Clerk Karen L. Rees 707.428.7384

City Treasurer Oscar G. Reyes Jr. 707.428.7498

DEPARTMENTS

City Manager's Office 707.428.7400

Community Development 707 428 7461

Community Resources 707.428.7465

Finance

707.428.7498 ...

707.428.7375

707.428.7362

...

Public Works 707,428,7485 Daniel A. Kasperson Building and Public Works Director. City of Suisun City 701 Civic Center Blvd. Suisun City, CA 94585

FAIRFIELD TRANSPORTATION CENTER

Re: FAST Service Change Proposal effective July 1, 2015


Dear Mr. Kasperson:

The City of Fairfield appreciates our continued relationship in providing public transportation services to Suisun City with Fairfield and Suisun Transit (FAST). It is our goal to provide the best possible service to our community within our available financial means. With this in mind, it is our intent to improve services in Suisun City in July 2015 by modifying existing routes to serve the newly opened Suisun City Walmart.

The Suisun City Walmart, located at 350 Walters Road, opened in March 2015. Currently FAST does not provide fixed-route transportation service to the Walmart. It is evident that transit-dependent residents will need transportation to shop or work at the largest general merchandise retailer in Suisun City.

Currently, there are two routes that serve Suisun City: Routes 5 and 6. Route 5 serves the Fairfield Transportation Center, Suisun Amtrak, Suisun Senior Center. and Lawler Ranch. Route 6 serves the Solano Town Center, Suisun Senior Center, the KROC Center, and the west side of Suisun City along Montebello Drive and Bella Vista Drive.

FAST staff reviewed the productivity level of each route to identify opportunities for improvement. In FY14, Route 5 averaged 7.7 passengers per revenue hour and Route 6 averaged 13.3 passengers per hour. Route 5 has demonstrated lower service productivity and has a history of running late at peak travel times. Route 5 also does not currently provide regular service to Suisun City Hall, or enter the Suisun Amtrak Station on the westbound trip, due to time constraints. In light of this, staff is recommending to alter Route 5 and add a new Route 9 to serve Walmart.



Letter to Daniel A. Kasperson

Re: FAST Service Change Proposal effective July 1, 2015

May 6, 2015 Page 2

Attached is a map of the proposed service modification, including the new Route 9. The proposal adds service to Walmart with a minimal increase in the total revenue hours, making it a sustainable service change.

Route 5 currently operates every 30 minutes on weekdays and hourly on Saturdays. The proposed new service will alter the Route 5 to hourly frequencies on weekdays and Saturdays, and provide regular stops at the Suisun City Hall. Route 5 will end at the Senior Center, connecting to Routes 6 and 9, before returning back to the FTC. This will shorten the route and increase service reliability and timeliness.

The new Route 9 will operate every 30 minutes on both weekdays and Saturdays, which is an increase of service on Saturdays. The new Route 9 will provide service from the Suisun Senior Center, Pintail Drive, Walters Road, Lawler Ranch Parkway, and include the new stop at Walmart. FAST will also add 3 new bus stops in the community: two new bus stops on Lawler Ranch Parkway and one new bus stop on Walters Road, across the street from the existing bus shelter in front of Walmart.

It is our intent to present this service recommendation to the Fairfield City Council on June 2, 2015 for adoption.

We appreciate the opportunity to present this information to the Suisun City Council on May 19, 2015 and forward the City's support for this new service to the Fairfield City Council. Please let me know if you have any questions regarding this effort.

Sincerely,

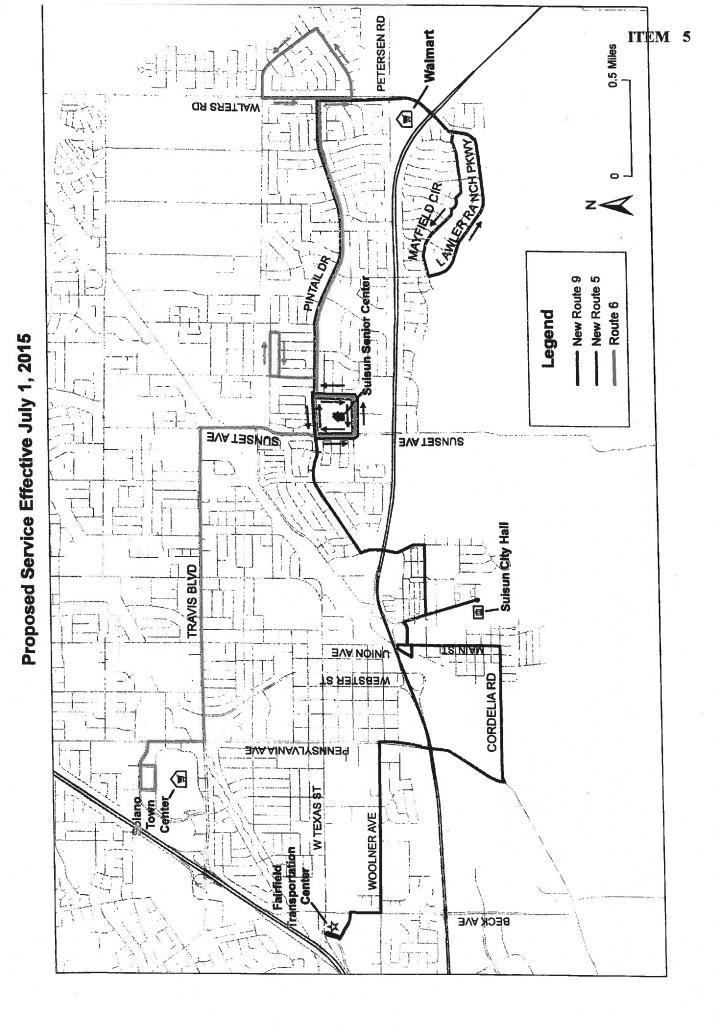
NATHANIEL ATHERSTONE Transportation Manager

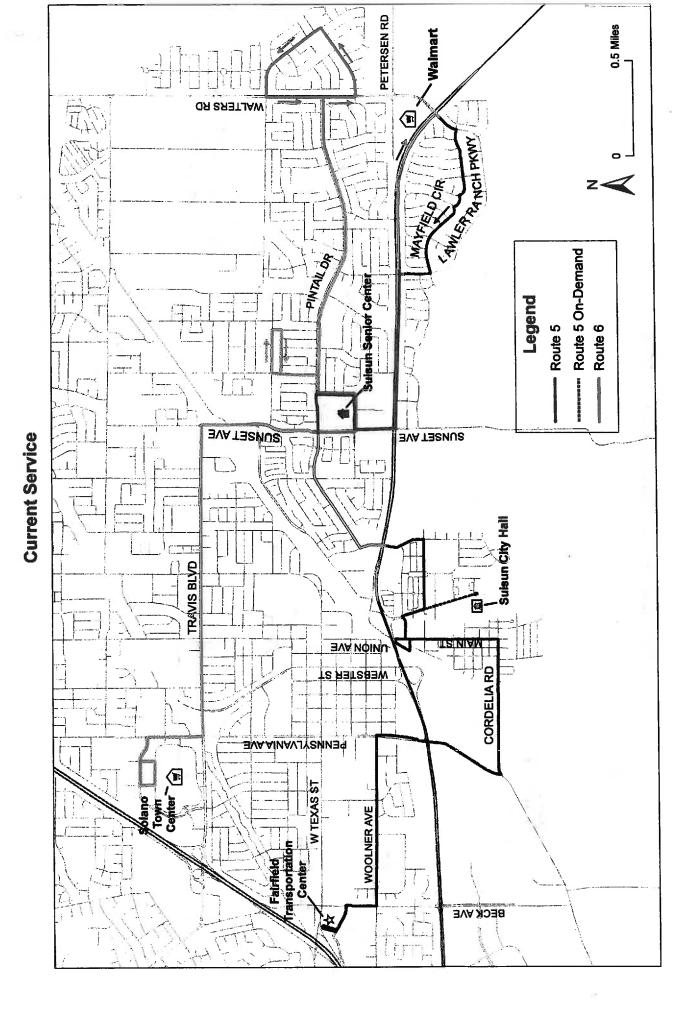
City of Fairfield

Attachments:

- Image: Proposed Services Effective July 1, 2015
- Image: Current Service in Suisun City

cc: George Hicks, Director, Public Works (Fairfield) (Name)





AGENDA TRANSMITTAL

MEETING DATE: May 19, 2015

CITY AGENDA ITEM: Council Adoption of Resolution No. 2015-__: Authorizing the City Manager to Execute a Memorandum of Understanding with Rising Sun Energy Center for Its California Youth Energy Services (CYES) Program.

FISCAL IMPACT: There is no impact to the General Fund or other City fund for this Program.

BACKGROUND: The California Public Utilities Commission (CPUC) has provided funding for the Rising Sun Energy Center California Youth Energy Services Program. Rising Sun Energy Center focuses on reaching hard-to-reach households and employing local youth.

STAFF REPORT: Rising Sun Energy Center (Rising Sun) is a Bay Area nonprofit workforce development organization established in 1994. Since 2000, Rising Sun has promoted local resource conservation via a young adult employment program, California Youth Energy Services (CYES). As the residential program arm of the East Bay, Marin, San Joaquin, Solano, and Sonoma County Energy Watch partnerships, the CYES program trains and employs young adults ages 15-22 to provide energy and water conservation assessments and installations to local residents at no cost to the customer. This service, called a Green House Call, is offered to both homeowners and renters, and checks homes for efficiency, installs equipment, and provides personalized recommendations for further savings.

CYES has two goals that set it apart from other youth programs. First, it provides direct-install energy and water-efficiency services to the community at no cost, with a focus on hard-to-reach households. These include:

- Non-English speakers, who often miss out on services due to language barriers.
- Renters
- Moderate-income households.
- Multifamily dwellings.
- Senior citizens.

Second, CYES Energy Specialists are local youth (age 15 to 22), who often struggle to find paid work experience on a meaningful career track. At the end of the program, the participants receive a letter of recommendation and numerous new jobs skills they would be unlikely to learn otherwise.

Rising Sun operates the CYES program by setting up satellite CYES site offices in partner cities. Youth Energy Specialists are hired locally from the partner city and serve the local community. The average total cost of running of a CYES satellite office is approximately \$150,000 per site. This cost includes youth salaries, manager salaries, site set-up and breakdown, outreach and marketing, equipment and materials, transportation, planning, coordination, and all overhead costs. All costs will be covered by the Program.

PREPARED BY:

REVIEWED BY:

APPROVED BY:

Amanda Dum, Management Analyst I Daniel Kasperson, Building & Public Works Director Suzanne Bragdon, City Manager



Rising Sun will operate and manage a California Youth Energy Services program site office in Suisun City during the 2015 summer season (approximately June to August) out of the Burdick Center. "Green House Calls" would begin on June 30, 2015 and run through August 6, 2015. The City would not be providing the Program with any space beyond the space at the Burdick Center. The County of Solano has volunteered to provide the Program with laptops for the length of the program in Solano County. The City would not be providing any equipment to the Program beyond what is currently available at the Burdick Center.

No other action is required from the Council beyond approval for the City Manager to execute a Memorandum of Understanding with the Program.

STAFF RECOMMENDATION: It is recommended that the City Council adopt Resolution No. 2015-__: Authorizing the City Manager to Execute a Memorandum of Understanding with Rising Sun Energy Center for Its California Youth Energy Services (CYES) Program.

ATTACHMENTS:

- 1. Resolution No. 2015-__: Authorizing the City Manager to Execute a Memorandum of Understanding with Rising Sun Energy Center for Its California Youth Energy Services (CYES) Program.
- 2. Memorandum of Understanding Rising Sun Energy Center.

RESOLUTION NO. 2015-___

A RESOLUTION OF THE CITY COUNCIL OF THE CITY OF SUISUN CITY AUTHORIZING THE CITY MANAGER TO EXECUTE A MEMORANDUM OF UNDERSTANDING WITH RISING SUN ENERGY CENTER FOR ITS CALIFORNIA YOUTH ENGERGY SERVICES (CYES) PROGRAM

WHEREAS, Rising Sun Energy Center is a non-profit agency funded by California utility rate payers under the auspices of the Calfornia Public Utilities Commission; and

WHEREAS, their California Youth Energy Services (CYES) Program will provide Suisun City residents with in-home, no-cost energy and water conservation services; and

WHEREAS, Rising Sun Energy Center will hire and utilize Suisun City resident youth to staff their program; and

WHEREAS, the purpose of the MOU is to define and formalize the working relationship between the City of Suisun City and Rising Sun Energy Center.

NOW, THEREFORE, BE IT RESOLVED that the City Council of the City of Suisun City does hereby authorize the City Manager to execute a Memorandum of Understanding with Rising Sun Energy Center and is authorized to take all actions necessary to implement the program.

PASSED AND ADOPTED at a regular meeting of the City Council of the City of Suisun City held on this 19th of May 2015 by the following vote:

AYES: NOES: ABSENT: ABSTAIN:	Councilmembers: Councilmembers: Councilmembers: Councilmembers:	
WITN	ESS my hand and the	seal of said Agency this 19 th of May 2015.
		Linda Hobson, CMC City Clerk

RISING SUN ENERGY CENTER

2998 San Pablo Avenue, Berkeley, CA 94702 | www.risingsunenergy.org | Tel: 510.665.1501 | Fax: 510.665.1502

Memorandum of Understanding

This Memorandum of Understanding is entered into this 19th day of May, 2015 by and between Suisun City and Rising Sun Energy Center (Rising Sun). It addresses the processes by which Suisun City and Rising Sun will collaborate to implement the California Youth Energy Services program, detailing the responsibilities of Rising Sun as the program implementer, and the support provided by the City.

Rising Sun's California Youth Energy Services program is offered in Solano County through the Pacific Gas and Electric Company and the Solano County Energy Watch.

SCOPE OF WORK

Rising Sun Energy Center (Rising Sun) is a Bay Area nonprofit workforce development organization established in 1994. Since 2000, Rising Sun has promoted local resource conservation via a young adult employment program, California Youth Energy Services (CYES). As the residential program arm of the East Bay, Marin, San Joaquin, Solano, and Sonoma County Energy Watch partnerships, the CYES program trains and employs young adults ages 15-22 to provide energy and water conservation assessments and installations to local residents at no cost to the customer. This service, called a Green House Call, is offered to both homeowners and renters, and checks homes for efficiency, installs equipment, and provides personalized recommendations for further savings.

CYES has two goals that set it apart from other youth programs. First, it provides direct-install energy and water efficiency services to the community at no cost, with a focus on hard-to-reach households. These include:

- Non-English speakers, who often miss out on services due to language barriers
- Renters
- Moderate income households
- Multifamily dwellings
- Senior citizens

Second, CYES Energy Specialists are local youth, who often struggle to find paid work experience on a meaningful career track.

Rising Sun operates the CYES program by setting up satellite CYES site offices in partner cities. Youth Energy Specialists are hired locally from the partner city and serve the local community. The average total cost of running of a CYES satellite office is approximately \$150,000 per site. This cost includes youth salaries, manager salaries, site set-up and breakdown, outreach and marketing, equipment and materials, transportation, planning, coordination, and all overhead costs.

Rising Sun will run and manage a California Youth Energy Services program site office in Suisun City during the 2015 summer season. Rising Sun will execute the CYES program in Suisun in three phases: Design and Planning, Training and Implementation, and Closing and Reporting.

Location of Work

The Suisun site office will be set up in a suitable working space contributed in-kind by Suisun City. The details regarding site requirements are further outlined in Appendix A. Youth Energy Specialists will be based out of the CYES site office, and will perform field work in local residents' homes.

LOGISTICS

Each CYES site is run by an adult Site Manager and a Site Outreach Manager. The Site Outreach Manager markets the service to the local community and identifies residents interested in Green House Calls, signing them up for scheduled appointments. Outreach techniques include event tabling, bill inserts, social and traditional media, neighborhood canvassing, and partnerships with community groups and property management companies. The Site Manager is responsible for overseeing the physical site office and coordinating logistics and administration.

Both the Site Manager and the Site Outreach Manger are responsible for training and supervising the youth Energy Specialists, of whom there are eight at each site. The youth are chosen for their professionalism, ability to work in teams, critical thinking skills, and self-motivation. Both adult staff are trained and supervised by permanent Rising Sun staff who work throughout the year to ensure the program's success.

Energy Specialists work in pairs composed of a minor and a youth aged 18 or over, so that there is always a legal adult on each assignment. Comprehensive field monitoring policies are in place to ensure the quality of the work. A pair of Energy Specialists can visit three to six households a day.

WORK SCHEDULE

Program Design and Planning: February - May 2015

Upon finalizing the contract, Rising Sun will begin program planning and design. Rising Sun will also launch its community marketing and outreach campaign to generate a waitlist of residents for the summer. In order to meet outreach and recruitment goals, a contract should be in place no later than January 31, 2015. Rising Sun will also conduct a youth and manager recruitment campaign in the spring, as well as site office setup. Rising Sun will set up the Suisun site office in late May and early June. Access to the office space and keys will be given to Rising Sun by May 15 to ensure timely set-up. Program design and planning includes:

- Marketing and outreach to community renters and homeowners
- Youth recruitment and hiring
- LIFT recruitment and hiring
- Manager recruitment and hiring
- Inventorying and purchasing of tools, equipment, and materials
- Preparation of outreach and audit forms

• Site set-up (IT, etc.) and distribution of tools, equipment, and materials

Program Training and Implementation: June - August 2015

CYES program implementation begins with training. Rising Sun will conduct Manager and LIFT trainings, followed by youth training. Youth Energy Specialists will conduct field work for six weeks following training. Program training and implementation includes:

- Manager Training
- Youth Training
- LIFT Training
- Program Implementation (six weeks of field work/Green House Calls see below)

Green House Calls

CYES Energy Specialists perform Green House Calls that provide renters and homeowners with free energy and water conservation assessments, equipment installation, and education. Because the equipment installed does not alter the infrastructure of a home, renters are eligible for CYES services. The CYES program serves single-family, 2-4 plex, and multi-unit dwellings.

A CYES Green House Call consists of:

- A walkthrough energy assessment of the house with the client, looking for energy- and water-saving opportunities
- Direct installation of free energy and water saving measures; for example:
 - o Efficient-flow faucet bath and kitchen aerators
 - o Efficient-flow showerheads
 - Screw-in compact fluorescent lamps (CFLs)
 - o Screw-in light emitting diodes (LEDs)
 - Retractable clotheslines in qualifying homes, or a powerstrip or LED nightlight
 - o Fluorescent floor lamps, in exchange for halogen floor lamps
 - o Pipe insulation for water heaters
 - o Additional measures as available
- Checking for adequate attic insulation, pipe insulation, and a hot water heater blanket
- E-waste removal
- Testing gallon per minute (GPM) flow rate tests on all feasible shower, kitchen, and bathroom water fixtures
- Assessment of toilets for leaks and flush volume
- Assessment of refrigerator and water heater temperature settings
- Collection of irrigation information
- Energy and water conservation education, including personalized recommendations
- Customized report to the client documenting work completed and ways to further capture energy savings after the CYES appointment

Program Close and Reporting: August – November 2015

The reporting process begins in late August, after all CYES sites have been properly closed down, and continues through November. Due to the large amount of data collected across CYES

cities, the data analysis and translation process takes 2-3 months to complete. Final reports will be distributed to partner cities no later than November 15, 2015. Program close and reporting includes:

- Site breakdown and closeout
- Data analysis and translation
- Create and distribute all reports

DELIVERABLES AND OUTCOMES

Program Design and Planning: February - May 2015

- Develop program structure and work schedule
- Recruit and hire 8 Suisun City area youth at \$9.00 \$10.00 per hour
- Recruit and hire two summer CYES Managers to supervise youth and conduct local outreach (may not be from Suisun City)
- Recruit and hire one LIFT (Leader-in-Field-Training) Energy Specialist; a LIFT should be a returning Energy Specialist and may not be from Suisun City
- Execute client recruitment plan to build waitlist of residents interested in receiving Green House Calls
- Identify a program location space from local partners (Suisun City responsibility)
- Network with local partner organizations for outreach
- Solicit and partner with local water district/dept. to secure water measure donations needed for program (showerheads, kitchen aerators, bathroom aerators, water flow bags, toilet dye tablets, and pressure gauges)
- Host LIFT orientation
- Site setup

Program Training and Implementation: June - August 2015

- Implement technical training for CYES Managers
- Implement technical and professional training for LIFT employees
- Implement technical and professional training for youth Energy Specialist employees
- Provide 200 local residents of Suisun City and surrounding areas with energy and water conservation education and free hardware installation
- Provide ongoing professional development training to youth
- Conduct continuous in-field quality control through ride-alongs, drop-in visits, and client follow-up calls
- Assist Suisun City in reaching its Climate Action Plan goals

Program Close and Reporting: August - November 2015

- Move out of and close-out site office
- Generate and distribute a final City report for Suisun no later than November 15, 2015; the report will include:
 - o Number of homes served
 - o Number of each measure installed
 - Total energy and water savings
 - o Pounds of e-waste removed, and responsibly recycled

- o Total number of youth hired
- o Percentage of renters served
- Percentage of low-moderate income households served
- o Breakdown of client demographics

Terms

The effective date of this agreement is May 19, 2015 and its termination date is August 31, 2015 unless sooner terminated as provided herein. This Agreement may be extended by written agreement of all parties.

If modifications are necessary to complete this agreement, they will be added to this MOU by consent of all parties involved.

Termination

This Agreement may be terminated by either party upon thirty (30) days written notice. In the event this Agreement is terminated prior to completion, a revised set of responsibilities will be drafted and agreed upon by all parties. The Agreement may also be cancelled immediately by mutual written consent.

Attachment 2

IN WITNESS WHEREOF, the parties have executed this agreement on the day and year shown below the name of each of the parties:

Rising Sun Energy Center,	Suisun City,
A Non-Profit Organization	A Municipal Corporation
Ву:	Ву:
(NAME)	(NAME)
(TITLE)	(TITLE)
DATE:	DATE:
	ATTEST:
	Ву:
	(NAME)
	(TITLE)
(City Seal)	APPROVED AS TO CONTENT:
	Ву:
	(NAME)
×	(TITLE)
	APPROVED AS TO FORM AND INSURANCE:
	Ву:
	(NAME)
	(TITLE)

APPENDIX A

In-Kind Contributions

Suisun City will be responsible for the items listed below as available:

ce (Exclusive and secure access)
Location, if known: 600-1,000 sq ft May 15-August 31 Monday-Friday 9:00am-7:30pm, with extended hour access on two evenings during the summer Access to bathrooms Cell phone reception Safe area/safe building Access to free parking Access to residential neighborhoods High-speed internet service 3 computers (specify #) 1 or more printers (specify #) 3 desks (or tables for computer stations) One large conference table or smaller student desks for training (9 people) 1 additional larger table or space for storing outreach materials, collateral, paperwork, etc. 11 chairs Janitorial service
Assistance with resident/constituent outreach, including: Website/social media posting Newsletters/other print opportunities Permissions or permits to outreach on city and public property, including solicitor's permits Event connections/ideas Media, property manager, and other local outreach connections Co-branding opportunities Partnership on program kickoff/local PR event Provision of connections to youth organizations, schools, and community colleges for youth recruitment; local connections for manager recruitment Other support:

AGENDA TRANSMITTAL

MEETING DATE: May 19, 2015

CITY AGENDA ITEM: Council Adoption of Resolution No. 2015—: Adopting the 13th Amendment to the Annual Appropriation Resolution No. 2014-46 to Appropriate a Donation Made by the Suisun City Police and Fire Boosters to the Fire Department for Remodeling the Kitchen and Bathroom at the Fire Station.

FISCAL IMPACT: The Fire Department would be able to expend the money donated by the Suisun City Police and Fire Boosters.

BACKGROUND: In order to expend revenues received but not anticipated in the Annual Budget, an amendment to the Annual Appropriation Resolution is required to be adopted by the City Council.

STAFF REPORT: The Fire Department has received a donation from the Suisun City Police and Fire Boosters in the amount of \$8,000. The donation is being made to the Fire Department in order to repair and replace the kitchen cabinets, dishwasher, and refrigerator, as well as paint the kitchen. The men's bathroom will be painted, the sinks repaired or replaced and the wall behind the urinals replaced. The donation will assist in providing much-needed improvements to the building, which are in poor condition and almost 18 years old.

RECOMMENDATION: It is recommended that the City Council Adopt Resolution No. 2015—: Adopting the 13th Amendment to the Annual Appropriation Resolution No. 2014-46 to Appropriate a Donation Made by the Suisun City Police and Fire Boosters to the Fire Department for Remodeling the Kitchen and Bathroom at the Fire Station.

ATTACHMENTS:

1. Resolution No. 2015-__: Adopting the 13th Amendment to the Annual Appropriation Resolution No. 2014-46 to Appropriate a Donation Made by the Suisun City Police and Fire Boosters to the Fire Department for Remodeling the Kitchen and Bathroom at the Fire Station.

PREPARED BY: REVIEWED/APPROVED BY: Mike O'Brien, Fire Chief Suzanne Bragdon, City Manager

A RESOLUTION OF THE CITY COUNCIL OF THE CITY OF SUISUN CITY ADOPTING THE 13TH AMENDMENT TO THE ANNUAL APPROPRIATION RESOLUTION NO. 2014-46 TO APPROPRIATE A DONATION MADE BY THE SUISUN CITY POLICE AND FIRE BOOSTERS TO THE FIRE DEPARTMENT FOR REMODELING THE KITCHEN AND BATHROOM AT THE FIRE STATION

BE IT RESOLVED BY THE CITY COUNCIL OF THE CITY OF SUISUN CITY:

THAT Section 027 of Part III of the Annual Appropriation Resolution No. 2014-46 be and is hereby amended as follows:

Increase/ (Decrease) 8,000 FIRE DEPARTMENT TO: Fire Donations **TOTAL Section 027** 8,000

THAT account titles and numbers requiring adjustment by this Resolution are as follows:

		Sc	urces		Uses
Fire Donations Fund					
Revenues: A/C No. 027-79100-2630	Donations	\$	8,000	\$	<u>04</u> 6
Appropriations: A/C No. 027-93140-2630	Fire Donations Program	\$		<u>\$</u>	8,000
	Total Fire Donations Fund	\$	8,000	\$	8,000

THAT the purpose is to appropriate funds for improvements to the Fire Station.

ADOPTED AND PASSED at a regular meeting of the City Council of the City of Suisun City duly held on the 19th day of May, 2015 by the following vote:

AYES:

COUNCILMEMBERS

COUNCILMEMBERS NOES: ABSENT:

COUNCILMEMBERS

ABSTAIN:

COUNCILMEMBERS

WITNESS my hand and seal of the said City this 19th day of May 2015.

Linda Hobson, CMC City Clerk

AGENDA TRANSMITTAL

MEETING DATE: May 19, 2015

CITY AGENDA ITEM: Council Adoption of Resolution No. 2015-__: Initiating Proceedings, Preliminarily Approving the Annual Engineer's Reports, and Declaring Its Intention to Levy and Collect Assessments for the Suisun City Maintenance Assessment Districts for Fiscal Year 2015-16.

FISCAL IMPACT: The Maintenance Assessment Districts (MADs) are important components of the City's landscape and lighting maintenance program. Together they generate over \$1 million annually in assessments (Non-General Fund) to maintain the various District neighborhoods and to dredge the channels.

The proposed assessments would be collected for the City by the Solano County Auditor/Controller, via the secured property tax bills of the assessable parcels within each of the District boundaries, to fund the ongoing landscaping and lighting maintenance in each District. For Fiscal Year 2015-16, maximum assessments will vary from \$75.00 to \$3,374.89 per equivalent dwelling unit (EDU), depending on the District. These Districts provide services that benefit the properties assessed and that would otherwise be provided from the General Fund.

The maximum assessment for all the Districts, except for Heritage, Montebello and Marina Dredging, are subject to an annual inflation factor based on the Annual Construction Cost Index as published in the first issue of each April of the Engineering News Record magazine. This year the annual inflation factor was 2.457% increasing the assessments around \$0.00 to \$80.95 per equivalent dwelling unit, depending on the District. The total assessments collected, with CCI increases, will be around \$1,140,000.

STAFF REPORT: This resolution starts the routine annual process of ultimately levying assessments on the City's Maintenance Assessment Districts. The City of Suisun City has eight Maintenance Assessment Districts (Blossom, Heritage Park, Lawler Ranch, Marina Village, Montebello Vista, Peterson Ranch, Railroad Avenue and Victorian Harbor Maintenance Assessment Districts). Six were created in accordance with the Landscaping and Lighting Act of 1972. Two, Marina Village and Victorian Harbor, were created in accordance with the Municipal Improvement Act of 1913. The Acts require the preparation of annual Engineer's Reports for each MAD.

During the months of March and April, staff held meetings with the residents of each District to discuss District funding, the current landscape contract and any concerns or priorities for the coming year. Feedback from these meetings was overwhelmingly positive. During the meetings, City staff reports on accomplishments from the prior year and then discusses and gets input on the plans for the coming fiscal year. The meetings have been held on a regular basis over the last six years and this has allowed for greater communication between the attending residents and City staff.

PREPARED BY:
REVIEWED/APPROVED BY:

Amanda Dum, Management Analyst I Daniel Kasperson, Building & Public Works Director Suzanne Bragdon, City Manager

The Montebello Vista District is currently going through the process of attempting to realign the boundaries of the District to include all homes within the geographic subdivision boundary. This will be done through a mail-in ballot voting process. As it stands, only 486 homes out of the total of 685 homes in the District are assessed the levy amount. This leaves 199 homes that are within the geographic subdivision boundary and who receive benefits, but are not assessed the levy amount. If passed, the new rate would be in effect in Fiscal Year 2015-16. If proposed realignment is not passed by the voters, the existing Montebello Vista District would remain as is and the \$75 would be levied on those homes that currently pay into the District. The budget for Fiscal Year 2015-16 is based on the existing District rates. The budget would be updated, if the realignment is approved by the voters.

Today, the City Council is being asked to initiate the process, consider for approval the Preliminary Engineer's Reports for all Districts, declare the intent to levy and collect assessments for all Districts, and establish June 16, 2015, for the required Public Hearing. This would not be the final approval of the levy amount.

At the Public Hearing, Council should allow property owners the opportunity to address the Council concerning the Districts, and the Council may approve or amend the Preliminary Engineers Reports and order the levy and collection of taxes. Then NBS will prepare the taped Assessor Parcel Assessment Report to be sent to the County prior to the Assessor's deadline on August 3, 2015.

STAFF RECOMMENDATION: It is recommended that the City Council adopt Resolution No. 2015-___: Initiating Proceedings, Preliminarily Approving the Annual Engineer's Reports, and Declaring Its Intention to Levy and Collect Assessments for the Suisun City Maintenance Assessment Districts for Fiscal Year 2015-16.

ATTACHMENTS:

- 1. Table Summarizing Proposed District Assessments for FY 2015-16.
- 2. Resolution No. 2015-___: Initiating Proceedings, Preliminarily Approving the Annual Engineer's Reports, and Declaring Its Intention to Levy and Collect Assessments for the Suisun City Maintenance Assessment Districts for Fiscal Year 2015-16.
- 3. Engineer's Reports FY 2015-16 (due to size are available with the City Clerk).
- 4. FY 2015-16 Parcel Listing.

Summary of Proposed District Assessments - Fiscal Year 2015-16

District	Parcels & LEV		NEW PROPOSED EVY - FY 2015-16 Assessment per Unit		FY 2014-15 Assessment per Unit		CI (2.457%) se 2013-14	Last Non- Indexed Increased	Year First Assess ed
Blossom	113	\$	150.54	\$	146.92	\$	3.62	2-Jan	92/93
Heritage Park	759	\$	192.64	\$	192.64	\$	-	None	92/93
Lawler Ranch	1,304.30	\$	233.96	\$	228.35	\$	5.61	2-Jan	90/91
Marina Village	42	\$	1,199.92	\$	1,199.92	\$	-	None	95/96
Montebello Vista	486	\$	75.00	\$	75.00	\$	-	1994/199 5	89/90
Peterson Ranch	546	\$	321.22	\$	313.52	\$	7.70	N/A	02/03
Railroad Avenue	2	\$	3,374.89	\$	3,293.94	\$	80.95	None	91/92
Victorian Harbor A - Dredging	94	\$	250.25	\$	244.25	\$	6.00	None	94/95
Victorian H arbor A - Maint.	94	\$	693.86	\$	677.22	\$	16.64	2-Jan	94/95
Victorian Harbor B - Dredging	20.95	\$	250.25	\$	244.25	\$	6.00	None	94/95
Victorian Harbor B - Maint.	20.95	\$	693.86	\$	677.22	\$	16.64	2-Jan	94/95
Victorian Harbor C-D - Dredging	125.15	\$	250.25	\$	244.25	\$	6.00	None	94/95
Victorian Harbor C-D - Maint.	119.99	\$	1,041.12	\$	1,016.15	\$	24.97	2-Jan	94/9!
Victorian Harbor E - Dredging	55	\$	250.25	\$	244.25	\$	6.00	None	94/9
Victorian Harbor E - Maint.	55	\$	693.86	\$	677.22	\$	16.64	2-Jan	94/9
Victorian Harbor F - Dredging	89	\$	250.25	\$	244.25	\$	6.00	None	94/9
Victorian Harbor F - Maint.	89	\$	693.86	\$	677.22	\$	16.64	2-lan	94/9

EDU = Equivalent

Dwelling Unit

ENR CCI = Adjusted annual inflator produced by the Engineer's News Record Construction Cost Index.

RESOLUTION NO. 2015-

A RESOLUTION OF THE CITY COUNCIL OF THE CITY OF SUISUN CITY INITIATING PROCEEDINGS, PRELIMINARILY APPROVING THE ANNUAL ENGINEER'S REPORTS, AND DECLARING ITS INTENTION TO LEVY AND COLLECT ASSESSMENTS FOR THE SUISUN CITY MAINTENANCE ASSESSMENT DISTRICTS FOR FISCAL YEAR 2015-2016

WHEREAS, the City Council has by previous Resolutions formed and levied annual assessments for the Blossom Maintenance Assessment District, Heritage Park Maintenance Assessment District, Lawler Ranch Maintenance Assessment District, Marina Village Channel Improvement District, Montebello Vista Maintenance Assessment District, Peterson Ranch Maintenance Assessment District, Railroad Avenue Maintenance Assessment District and Victorian Harbor Maintenance Assessment District (hereafter referred to as the "Districts"), has initiated proceedings and declared its intention to levy and collect annual assessments in special maintenance districts created pursuant to the provisions of the Landscape and Lighting Act of 1972, Part 2, Division 15 of the California Streets and Highways Code (commencing with Section 22500) and the Municipal Improvement Act of 1913, Division 12 of the California Streets and Highways Code (commencing with Section 10000) (hereafter referred to as the "Acts") that provide for the levy and collection of assessments by the County of Solano for the City of Suisun City to pay the maintenance and services of all improvements and facilities related thereto; and

WHEREAS, the City Council has retained NBS for the purpose of assisting with the Annual Levy of the Districts and the preparation and filing of reports with the City Clerk in accordance with the Acts; and

WHEREAS, there has now been presented to this City Council the Reports as required by said Acts; and

WHEREAS, this City Council has carefully examined and reviewed the Reports as presented and is preliminarily satisfied with the Districts, each and all of the budget items and documents as set forth therein, and is satisfied that the levy amounts, on a preliminary basis, have been assessed in accordance with the special benefit received from the improvements,

Resolution No. 2015-Adopted May 19, 2015 Page 2 of 4

28

Resolution No. 2015-

Adopted May 19, 2015

Page 3 of 4

on a preliminary basis and ordered to be filed in the Office of the City Clerk as a permanent record and to remain open to public inspection.

<u>Section 7</u> <u>Description of Improvements:</u> The improvements within the Districts may include operation, maintenance, and servicing of landscaping, street lighting, channel maintenance, parks, median-island landscaping, alleyway landscaping, hardscape, sound walls, and appurtenant facilities within the boundaries of the Districts. Services provided include all necessary service, operations, administration and maintenance required to keep the improvements in a healthy, vigorous and satisfactory condition.

<u>Section 8 Proposed Assessment Amounts:</u> For Fiscal Year 2015-16, the proposed assessments are outlined in the Annual Engineer's Reports which detail any changes or increases in the annual assessment.

<u>Section 9 Public Hearing(s):</u> The City Council hereby declares its intention to conduct a Public Hearing annually concerning the levy of assessments for the Districts in accordance with *Chapter 3, Section 22626* of the Act.

Section 10 Notice: The City shall give notice of the time and place of the Public Hearing to all property owners within the Districts by causing the publishing of this Resolution once in the local newspaper, not less than ten (10) days before the date of the Public Hearing, and by posting a copy of this resolution on the official bulletin board customarily used by the City Council for the posting of notices. Any interested person may file a written protest with the City Clerk prior to the conclusion of the Public Hearing, or, having previously filed a protest, may file a written withdrawal of that protest. A written protest shall state all grounds of objection and a protest by a property owner shall contain a description sufficient to identify the property owned by such property owner. At the Public Hearing all interested persons shall be afforded the opportunity to hear and be heard.

Section 11 Notice of Public Hearing: Notice is hereby given that a Public Hearing on these matters will be held by the City Council on <u>Tuesday</u>, June 16, 2015, at 7:00 p.m. or as soon

1	thereafter as fea	asible in the City Coun	cil Chamber	s located at 701 Civ	ic Center Boulevard,
2	Suisun City.				
3	Section 12 Tha	t the City Clerk shall cer	tify to the pa	assage and adoption	of this Resolution and
4		this meeting shall so refl			
5		D AND ADOPTED at			
6	1	ly held on Tuesday, the			
7	AYES:	Councilmembers:	is day of in	ia, 2010, 0, 1110 1011	
8	NOES: ABSENT:	Councilmembers: Councilmembers:			
9	ABSTAIN:	Councilmembers:			
10	WITN	ESS my hand and the sea	l of said City	this 19 th day of May	2015.
11				D. Park CMC	
12				Donna Pock, CMC Deputy City Clerk	
13					
14					
15					ē
16					
17					
18					
19					
20	×				
21					
22					
23					
24					
25 26					
27 28			¥		ig IR
	Perchition No. 201				

Resolution No. 2015-Adopted May 19, 2015 Page 4 of 4

APPENDIX B - 2015/16 ASSESSMENT ROLL

The proposed assessment rolls for Fiscal Year 2015/16 for each of the Maintenance Districts are listed on the following pages.

City of Sulsun City Blossom Maintenance Assessment District Fiscal Year 2015/16 Assessment Roll

Assessor's Parcel No.	Units	2015/16 Levv	Rounding Adj	Actual 2015/16 Levy
0037311010	1.00	\$150.54	\$0.00	\$150.54
0037311020	1.00	150.54	0.00	150.54
0037311030	1.00	150.54	0.00	150.54
0037311040	1.00	150.54	0.00	150.54
0037311050	1.00	150.54	0.00	150.54
0037311060	1.00	150.54	0.00	150.54
0037311070	1.00	150.54	0.00	150.54
0037311080	1.00	150.54	0.00	150.54
0037311090	1.00	150.54	0.00	150.54
0037311100	1.00	150.54	0.00	150.54
0037311110	1.00	150.54	0.00	150.54
0037311120	1.00	150.54	0.00	150.54
0037311130	1.00	150.54	0.00	150.54
0037311140	1.00	150.54	0.00	150.54
0037311150	1.00	150.54	0.00	150.54
0037311160	1.00	150.54	0.00	150.54
0037311170	1.00	150.54	0.00	150.54
0037311180	1.00	150.54	0.00	150.54
0037311190	1.00	150.54	0.00	150.54
0037311200	1.00	150.54	0.00	150.54
0037311210	1.00	150.54	0.00	150.54
0037311220	1.00	150.54	0.00	150.54
0037311230	1.00	150.54	0.00	150.54
0037311240	1.00	150.54	0.00	150.54
0037311250	1.00	150.54	0.00	150.54
0037311260	1.00	150.54	0.00	150.54
0037311270	1.00	150.54		150.54
0037311280	1.00	150.54		150.54
0037311290	1.00	150.54		150.54
0037311300	1.00	150.54		150.54
0037311310	1.00	150.54		150.54
0037312010	1.00			150.54
0037312020	1.00			
0037312030	1.00			
0037312040	1.00	150.54		
0037312050	1.00			
0037312060	1.00			
0037312070	1.00			
0037312080	1.00			
0037312090	1.00			
0037312100	1.00			
0037312100	1.00			
0037312110	1.00			
0037312120	1.00			
0037312140	1.00			
0037312140	1.00			
	1.00			
0037312160	1.00	, 100.0-	. 0.00	,

Assessor's Parcel No.	Units	2015/16 Levy	Rounding Adj	Actual 2015/16 Levy
0037312170	1.00	150.54	0.00	150.54
0037312180	1.00	150.54	0.00	150.54
0037312190	1.00	150.54	0.00	150.54
0037312200	1.00	150.54	0.00	150.54
0037312210	1.00	150.54	0.00	150.54
0037312220	1.00	150.54	0.00	150.54
0037312230	1.00	150.54	0.00	150.54
0037312240	1.00	150.54	0.00	150.54
0037312250	1.00	150.54	0.00	150.54
0037312260	1.00	150.54	0.00	150.54
0037312270	1.00	150.54	0.00	150.54
0037312280	1.00	150.54	0.00	150.54
0037312290	1.00	150.54	0.00	150.54
0037312300	1.00	150.54	0.00	150.54
0037312310	1.00	150.54	0.00	150.54
0037312320	1.00	150.54	0.00	150.54
0037312330	1.00	150.54	0.00	150.54
0037313010	1.00	150.54	0.00	150.54
0037313020	1.00	150.54	0.00	150.54
0037313030	1.00	150.54	0.00	150.54
0037313040	1.00	150.54	0.00	150.54
0037313050	1.00	150.54	0.00	150.54
0037313060	1.00	150.54	0.00	150.54
0037313070	1.00	150.54	0.00	150.54
0037313080	1.00	150.54	0.00	150.54
0037313090	1.00	150.54	0.00	150.54
0037313100	1.00	150.54	0.00	150.54
0037313110	1.00	150.54	0.00	150.54
0037313120	1.00	150.54	0.00	150.54
0037313130	1.00	150.54	0.00	150.54
0037313140	1.00	150.54	0.00	150.54
0037313150	1.00	150.54	0.00	150.54
0037313160	1.00	150.54	0.00	150.54
0037313170	1.00	150.54	0.00	150.54
0037321010	1.00	150.54	0.00	150.54
0037321020	1.00	150.54	0.00	
0037321030	1.00	150.54	0.00	
0037321040	1.00	150.54	0.00	
0037321050	1.00	150.54	0.00	150.54
0037321060	1.00	150.54	0.00	150.54
0037321070	1.00	150.54	0.00	150.54
0037321080	1.00	150.54	0.00	
0037321090	1.00			150.54
0037321100	1.00			
0037321110	1.00			
0037321120	1.00			150.54
0037321130	1.00	150.54	1 0.00	150.54

Assessor's Parcel No.	Units	2015/16 Levy	Rounding Adj	Actual 2015/16 Levy
0037321140	1.00	150.54	0.00	150.54
0037321150	1.00	150.54	0.00	150.54
0037321160	1.00	150.54	0.00	150.54
0037321170	1.00	150.54	0.00	150.54
0037321180	1.00	150.54	0.00	150.54
0037321190	1.00	150.54	0.00	150.54
0037321200	1.00	150.54	0.00	150.54
0037322010	1.00	150.54	0.00	150.54
0037322020	1.00	150.54	0.00	150.54
0037322030	1.00	150.54	0.00	150.54
0037322040	1.00	150.54	0.00	150.54
0037322050	1.00	150.54	0.00	150.54
0037322060	1.00	150.54	0.00	150.54
0037322070	1.00	150.54	0.00	150.54
0037322080	1.00	150.54	0.00	150.54
0037322090	1.00	150.54	0.00	150.54
0037322100	1.00	150.54	0.00	150.54
0037322110	1.00	150.54	0.00	150.54
0037322120	1.00	150.54	0.00	150.54
Total	113.00	\$17,011.02	\$0.00	\$17,011.02

Assessor's Parcel No.	Units	2015/16 Levy
0032391240	1.00	\$192.64
0032391250	1.00	192.64
0032391260	1.00	192.64
0032391270	1.00	192.64
0032391280	1.00	192.64
0032391290	1.00	192.64
0032391300	1.00	192.64
0032391310	1.00	192.64
0032391320	1.00	192.64
0032391330	1.00	192.64
0032391340	1.00	192.64
0032391350	1.00	192.64
0032391360	1.00	192.64
0032391370	1.00	192.64
0032391380	1.00	192.64
0032391390	1.00	192.64
0032391400	1.00	192.64
0032391410	1.00	192.64
0032391420	1.00	192.64
0032391430	1.00	192.64
0032391440	1.00	192.64
0032391450	1.00	192.64
0032391460	1.00	192.64
0032391470	1.00	192.64
0032391480	1.00	192.64
0032391490	1.00	192.64
0032391500	1.00	192.64
0032391510	1.00	192.64
0032391520	1.00	192.64
0032391530	1.00	192.64
0032391540	1.00	192.64
0032431010	1.00	192.64
0032431020	1.00	192.64
0032431030	1.00	192.64
0032431040	1.00	192.64
0032431050	1.00	192.64
0032431060	1.00	192.64
0032431070	1.00	192.64
0032431080	1.00	192.64
0032431090	1.00	192.64
0032431100	1.00	192.64
0032431110	1.00	192.64
0032431120	1.00	192.64
0032431130	1.00	192.64
0032431140	1.00	192.64
0032431150	1.00	192.64

Page 4 of 81

Assessor's Parcel No.	Units	2015/16 Levy
0032431160	1.00	192.64
0032431170	1.00	192.64
0032431180	1.00	192.64
0032431190	1.00	192.64
0032431200	1.00	192.64
0032431210	1.00	192.64
0032431220	1.00	192.64
0032431230	1.00	192.64
0032431240	1.00	192.64
0032431250	1.00	192.64
0032431260	1.00	192.64
0032432010	1.00	192.64
0032432020	1.00	192.64
0032432030	1.00	192.64
0032432040	1.00	192.64
0032432050	1.00	192.64
0032432060	1.00	192.64
0032432070	1.00	192.64
0032432080	1.00	192.64
0032432090	1.00	192.64
0032432100	1.00	192.64
0032432110	1.00	192.64
0032432120	1.00	192.64
0032432130	1.00	192.64
0032432140	1.00	192.64
0032432150	1.00	192.64
0032432160	1.00	192.64
0032432170	1.00	192.64
0032451010	1.00	192.64
0032451020	1.00	192.64
0032451030	1.00	192.64
0032451040	1.00	192.64
0032451050	1.00	192.64
0032451060	1.00	192.64
0032451070	1.00	192.64
0032451080	1.00	192.64
0032451090	1.00	192.64
0032451100	1.00	
0032451110	1.00	
0032452010	1.00	
0032452020	1.00	
0032452030	1.00	
0032452040	1.00	
0032452050	1.00	
0032453010	1.00	
0032453020	1.00	192.64

Page 5 of 81

Assessor's Parcel No.	Units	2015/16 Levy
0032453030	1.00	192.64
0032453040	1.00	192.64
0032453050	1.00	192.64
0032453060	1.00	192.64
0032453070	1.00	192.64
0032453080	1.00	192.64
0032453090	1.00	192.64
0032453100	1.00	192.64
0032453110	1.00	192.64
0032453120	1.00	192.64
0032453130	1.00	192.64
0032453140	1.00	192.64
0032453150	1.00	192.64
0032453160	1.00	192.64
0032453170	1.00	192.64
0032453180	1.00	192.64
0032453190	1.00	192.64
0032453200	1.00	192.64
0032453210	1.00	192.64
0032453220	1.00	192.64
0032453230	1.00	192.64
0032453240	1.00	192.64
0032453250	1.00	192.64
0032453260	1.00	192.64
0032453270	1.00	192.64
0032454010	1.00	192.64
0032454020	1.00	192.64
0032454030	1.00	192.64
0032454040	1.00	192.64
0032454050	1.00	192.64
0032454060	1.00	192.64
0032461010	1.00	192.64
0032461020	1.00	192.64
0032461030	1.00	192.64
0032461040	1.00	192.64
0032461050	1.00	192.64
0032461060	1.00	192.64
0032461070	1.00	192.64
0032461080	1.00	192.64
0032461090	1.00	192.64
0032461100	1.00	192.64
0032461110	1.00	192.64
0032461120	1.00	192.64
0032461130	1.00	192.64
0032462010	1.00	192.64
0032462020	1.00	192.64

Page 6 of 81

Assessor's Parcel No.	Units	2015/16 Levy
0032462030	1.00	192.64
0032462040	1.00	192.64
0032462050	1.00	192.64
0032462060	1.00	192.64
0032462070	1.00	192.64
0032462080	1.00	192.64
0032462090	1.00	192.64
0032462100	1.00	192.64
0032462110	1.00	192.64
0032462120	1.00	192.64
0032462130	1.00	192.64
0032462140	1.00	192.64
0032462150	1.00	192.64
0032462160	1.00	192.64
0032462170	1.00	192.64
0032463010	1.00	192.64
0032463020	1.00	192.64
0032463030	1.00	192.64
0032463040	1.00	192.64
0032463050	1.00	192.64
0032463060	1.00	192.64
0032463070	1.00	192.64
0032463080	1.00	192.64
0032463090	1.00	192.64
0032463100	1.00	192.64
0032463110	1.00	192.64
0032463120	1.00	192.64
0037331010	1.00	192.64
0037331020	1.00	192.64
0037331030	1.00	192.64
0037331040	1.00	192.64
0037331050	1.00	192.64
0037331060	1.00	192.64
0037331070	1.00	192.64
0037331080	1.00	192.64
0037331090	1.00	192.64
0037331100	1.00	192.64
0037331110	1.00	192.64
0037331120	1.00	192.64
0037332010	1.00	192.64
0037332020	1.00	
0037332030	1.00	192.64
0037332040	1.00	192.64
0037333010	1.00	192.64
0037333020	1.00	
0037333030	1.00	192.64

Page 7 of 81

Assessor's Parcel No.	Units	2015/16 Levy
0037333040	1.00	192.64
0037333050	1.00	192.64
0037333060	1.00	192.64
0037333070	1.00	192.64
0173501010	1.00	192.64
0173501020	1.00	192.64
0173501030	1.00	192.64
0173501040	1.00	192.64
0173502010	1.00	192.64
0173502020	1.00	192.64
0173502030	1.00	192.64
0173502040	1.00	192.64
0173502050	1.00	192.64
0173502060	1.00	192.64
0173502070	1.00	192.64
0173502080	1.00	192.64
0173503010	1.00	192.64
0173503020	1.00	192.64
0173503030	1.00	192.64
0173503040	1.00	192.64
0173503050	1.00	192.64
0173503060	1.00	192.64
0173503070	1.00	192.64
0173503080	1.00	192.64
0173504010	1.00	192.64
0173504020	1.00	192.64
0173504030	1.00	192.64
0173504040	1.00	192.64
0173504050	1.00	192.64
0173504060	1.00	192.64
0173504070	1.00	192.64
0173504080	1.00	192.64
0173505010	1.00	192.64
0173505020	1.00	192.64
0173505030	1.00	192.64
0173505040	1.00	192.64
0173506010	1.00	192.64
0173506020	1.00	192.64
0173506030	1.00	192.64
0173506040	1.00	192.64
0173506050	1.00	192.64
0173506060	1.00	192.64
0173506070	1.00	192.64
0173506080	1.00	192.64
0173506090	1.00	192.64
0173511010	1.00	192.64

Page 8 of 81

Assessor's Parcel No.	Units	2015/16 Levy
0173511020	1.00	192.64
0173511030	1.00	192.64
0173511040	1.00	192.64
0173511050	1.00	192.64
0173511060	1.00	192.64
0173511070	1.00	192.64
0173511080	1.00	192.64
0173512010	1.00	192.64
0173512020	1.00	192.64
0173512030	1.00	192.64
0173512040	1.00	192.64
0173512050	1.00	192.64
0173512060	1.00	192.64
0173512070	1.00	192.64
0173512080	1.00	192.64
0173512090	1.00	192.64
0173512100	1.00	192.64
0173512110	1.00	192.64
0173512120	1.00	192.64
0173512130	1.00	192.64
0173512140	1.00	192.64
0173512150	1.00	192.64
0173512160	1.00	192.64
0173512170	1.00	192.64
0173512180	1.00	192.64
0173512190	1.00	192.64
0173512200	1.00	192.64
0173512210	1.00	192.64
0173512220	1.00	192.64
0173512230	1.00	192.64
0173512240	1.00	192.64
0173512250	1.00	192.64
0173512280	1.00	192.64
0173512300	1.00	192.64
0173512310	1.00	192.64
0173512330	1.00	192.64
0173512350	1.00	192.64
0173512360	1.00	192.64
0173513010	1.00	192.64
0173513020	1.00	
0173513030	1.00	
0173513040	1.00	
0173513050	1.00	
0173513060	1.00	
0173513070	1.00	
0173513080	1.00	192.64

Page 9 of 81

Assessor's Parcel No.	Units	2015/16 Levy
0173561010	1.00	192.64
0173561020	1.00	192.64
0173561030	1.00	192.64
0173561040	1.00	192.64
0173561050	1.00	192.64
0173561060	1.00	192.64
0173561070	1.00	192.64
0173561080	1.00	192.64
0173561090	1.00	192.64
0173561100	1.00	192.64
0173561110	1.00	192.64
0173561120	1.00	
0173561150		192.64
0173561160	1.00	192.64
0173561170	1.00	192.64
	1.00	192.64
0173561180	1.00	192.64
0173561190	1.00	192.64
0173561200	1.00	192.64
0173561210	1.00	192.64
0173561220	1.00	192.64
0173561230	1.00	192.64
0173561240	1.00	192.64
0173561250	1.00	192.64
0173561260	1.00	192.64
0173561270	1.00	192.64
0173561280	1.00	192.64
0173562010	1.00	192.64
0173562020	1.00	192.64
0173562030	1.00	192.64
0173562040	1.00	192.64
0173562050	1.00	192.64
0173562060	1.00	192.64
0173562070	1.00	192.64
0173562080	1.00	192.64
0173562090	1.00	192.64
0173562100	1.00	192.64
0173562110	1.00	192,64
0173562120	1.00	192.64
0173562130	1.00	192.64
0173562140	1.00	192.64
0173562150	1.00	192.64
0173562160	1.00	192.64
0173562170	1.00	192.64
0173562180	1.00	192.64
0173562190	1.00	192.64
0173562200	1.00	192.64
		IVEIVT

Assessor's Parcel No.	Units	2015/16 Levy
0173562210	1.00	192.64
0173562220	1.00	192.64
0173562230	1.00	192.64
0173562240	1.00	192.64
0173562250	1.00	192.64
0173562260	1.00	192.64
0173562270	1.00	192.64
0173562280	1.00	192.64
0173562290	1.00	192.64
0173562300	1.00	192.64
0173562310	1.00	192.64
0173562320	1.00	192.64
0173562330	1.00	192.64
0173563010	1.00	192.64
0173563020	1.00	192.64
0173563030	1.00	192.64
0173563040	1.00	192.64
0173631010	1.00	192.64
0173631020	1.00	192.64
0173631030	1.00	192.64
0173631040	1.00	192.64
0173631050	1.00	192.64
0173631060	1.00	192.64
0173631070	1.00	192.64
0173631080	1.00	192.64
0173631090	1.00	192.64
0173632010	1.00	192.64
0173632020	1.00	192.64
0173632030	1.00	192.64
0173632040	1.00	192.64
0173632050	1.00	192.64
0173632060	1.00	192.64
0173632070	1.00	192.64
0173632080	1.00	192.64
0173632090	1.00	192.64
0173632100	1.00	192.64
0173633010	1.00	192.64
0173633020	1.00	192.64
0173633030	1.00	192.64
0173633040	1.00	192.64
0173633050	1.00	192.64
0173633080	1.00	192.64
0173633090	1.00	
0173633100	1.00	
0173633110	1.00	
0173633120	1.00	192.64

Page 11 of 81

Assessor's Parcel No.	Units	2015/16 Levy
0173633130	1.00	192.64
0173633140	1.00	192.64
0173633150	1.00	192.64
0173633160	1.00	192.64
0173633170	1.00	192.64
0173633180	1.00	192.64
0173634010	1.00	192.64
0173634020	1.00	192.64
0173634030	1.00	192.64
0173634040	1.00	192.64
0173634050	1.00	192.64
0173634060	1.00	192.64
0173634070	1.00	192.64
0173634080	1.00	192.64
0173634090	1.00	192.64
0173634100	1.00	192.64
0173641010	1.00	192.64
0173641020	1.00	192.64
0173641030	1.00	
0173642010	1.00	192.64 192.64
0173642010		
0173642030	1.00	192.64
0173642040	1.00	192.64
0173642050	1.00	192.64
0173642060	1.00	192.64
0173643010	1.00	192.64
0173644010	1.00	192.64
	1.00	192.64
0173645010 0173645020	1.00	192.64
	1.00	192.64
0173645030	1.00	192.64
0173645040	1.00	192.64
0173645050	1.00	192.64
0173645060	1.00	192.64
0173645070	1.00	192.64
0173645080	1.00	192.64
0173645090	1.00	
0173645100	1.00	
0173645110	1.00	
0173645120	1.00	
0173645130	1.00	
0173645140	1.00	
0173645150	1.00	
0173645160	1.00	
0173645170	1.00	
0173645180	1.00	
0173645200	1.00	192.64

Assessor's Parcel No.	Units	2015/16 Levy
0173645210	1.00	192.64
0173645220	1.00	192.64
0173645230	1.00	192.64
0173645240	1.00	192.64
0173645250	1.00	192.64
0173645260	1.00	192.64
0173645270	1.00	192.64
0173645280	1.00	192.64
0173646010	1.00	192.64
0173646020	1.00	192.64
0173646030	1.00	192.64
0173651010	1.00	192.64
0173651020	1.00	192.64
0173651030	1.00	192.64
0173651040	1.00	192.64
0173651050	1.00	192.64
0173651060	1.00	192.64
0173651070	1.00	192.64
0173651080	1.00	192.64
0173651090	1.00	192.64
0173651100	1.00	192.64
0173651110	1.00	192.64
0173651120	1.00	192.64
0173651130	1.00	192.64
0173651140	1.00	192.64
0173651150	1.00	192.64
0173652010	1.00	192.64
0173652020	1.00	192.64
0173652030	1.00	192.64
0173652040	1.00	192.64
0173652050	1.00	192.64
0173652060	1.00	192.64
0173652070	1.00	192.64
0173652080	1.00	192.64
0173652090	1.00	192.64
0173652100	1.00	192.64
0173652110	1.00	192.64
0173652120	1.00	192.64
0173652130	1.00	192.64
0173652140	1.00	192.64
0173653010	1.00	192.64
0173653020	1.00	192.64
0173653030	1.00	192.64
0173653040	1.00	192.64
0173653050	1.00	
0173653060	1.00	192.64

Page 13 of 81

Assessor's Parcel No.	Units 20	15/16 Levy
0173653070	1.00	192.64
0173653080	1.00	192.64
0173661010	1.00	192.64
0173661020	1.00	192.64
0173661030	1.00	192.64
0173661040	1.00	192.64
0173661050	1.00	192.64
0173661060	1.00	192.64
0173662010	1.00	192.64
0173662020	1.00	192.64
0173662030	1.00	192.64
0173662040	1.00	192.64
0173662050	1.00	192.64
0173662060	1.00	192.64
0173662070	1.00	192.64
0173662080	1.00	192.64
0173662090	1.00	192.64
0173662100	1.00	192.64
0173663010	1.00	192.64
0173663020	1.00	192.64
0173663030	1.00	192.64
0173663040	1.00	192.64
0173663050	1.00	192.64
0173663060	1.00	192.64
0173663070	1.00	192.64
0173663080	1.00	192.64
0173663090	1.00	192.64
0173664010	1.00	192.64
0173664020	1.00	192.64
0173664030	1.00	192.64
0173664040	1.00	192.64
0173664050	1.00	192.64
0173664060	1.00	192.64
0173664070	1.00	192.64
0173664080	1.00	192.64
0173664090	1.00	192.64
0173664100	1.00	192.64
0173664110	1.00	192.64
0173664120	1.00	192.64
0173731010	1.00	192.64
0173731020	1.00	192.64
0173731030	1.00	192.64
0173731040	1.00	192.64
0173731050	1.00	192.64
0173731060	1.00	192.64
0173731070	1.00	192.64

Assessor's Parcel No.	Units	2015/16 Levy
0173731080	1.00	192.64
0173731090	1.00	192.64
0173731100	1.00	192.64
0173732010	1.00	192.64
0173732020	1.00	192.64
0173732030	1.00	192.64
0173732040	1.00	192.64
0173732050	1.00	192.64
0173732060	1.00	192.64
0173732070	1.00	192.64
0173732090	1.00	192.64
0173732100	1.00	192.64
0173732110	1.00	192.64
0173732120	1.00	192.64
0173732130	1.00	192.64
0173732140	1.00	192.64
0173732150	1.00	192.64
0173732160	1.00	192.64
0173733010	1.00	192.64
0173733020	1.00	192.64
0173733030	1.00	192.64
0173733040	1.00	192.64
0173733050	1.00	192.64
0173733060	1.00	192.64
0173733070	1.00	192.64
0173733080	1.00	192.64
0173733090	1.00	192.64
0173733100	1.00	192.64
0173733110	1.00	192.64
0173733120	1.00	192.64
0173733130	1.00	192.64
0173733140	1.00	192.64
0173733150	1.00	192.64
0173733160	1.00	192.64
0173733170	1.00	192.64
0173733180	1.00	192.64
0173734010	1.00	192.64
0173734020	1.00	192.64
0173734030	1.00	192.64
0173734040	1.00	192.64
0173734050	1.00	192.64
0173734060	1.00	192.64
0173734070	1.00	192.64
0173734080	1.00	192.64
0173741010	1.00	192.64
0173741020	1.00	192.64

Page 15 of 81

Assessor's Parcel No.	Units	2015/16 Levy
0173741030	1.00	192.64
0173741040	1.00	192.64
0173741050	1.00	192.64
0173741060	1.00	192.64
0173741070	1.00	192.64
0173741080	1.00	192.64
0173741090	1.00	192.64
0173741100	1.00	192.64
0173741110	1.00	192.64
0173741120	1.00	192.64
0173742010	1.00	192.64
0173742020	1.00	192.64
0173742030	1.00	192.64
0173742040	1.00	192.64
0173742050	1.00	192.64
0173742060	1.00	192.64
0173742070	1.00	192.64
0173742080	1.00	192.64
0173742090	1.00	192.64
0173742100	1.00	192.64
0173742110	1.00	192.64
0173742120	1.00	192.64
0173742130	1.00	192.64
0173742140	1.00	
0173742150	1.00	
0173742160	1.00	
0173742170	1.00	
0173742180	1.00	
0173742190	1.00	
0173742200	1.00	
0173742210	1.00	
0173742220	1.00	
0173743010	1.00	
0173743020	1.00	
0173743030	1.00	
0173743040	1.00	
0173743050	1.00	
0173743060	1.0	
0173743070	1.0	
0173743080	1.0	
0173743090	1.0	
0173743100	1.0	
0173743110	1.0	
0173743110	1.0	
0173743130	1.0	
0173743140	1.0	
\$110F10TU		102.07

Page 16 of 81

Assessor's Parcel No.	Units	2015/16 Levy
0173743150	1.00	192.64
0173743160	1.00	192.64
0173743170	1.00	192.64
0173743180	1.00	192.64
0173743190	1.00	192.64
0173743200	1.00	192.64
0173751020	1.00	192.64
0173751030	1.00	192.64
0173751040	1.00	192.64
0173751050	1.00	192.64
0173751060	1.00	192.64
0173751070	1.00	192.64
0173751080	1.00	192.64
0173751090	1.00	192.64
0173751100	1.00	192.64
0173751110	1.00	192.64
0173751130	1.00	192.64
0173751140	1.00	192.64
0173751150	1.00	192.64
0173751160	1.00	192.64
0173751170	1.00	192.64
0173751180	1.00	192.64
0173751190	1.00	192.64
0173751200	1.00	192.64
0173751210	1.00	192.64
0173751220	1.00	192.64
0173751230	1.00	192.64
0173751240	1.00	192.64
0173751250	1.00	192.64
0173751260	1.00	192.64
0173751270	1.00	192.64
0173751280	1.00	192.64
0173751290	1.00	192.64
0173751300	1.00	192.64
0173751310	1.00	192.64
0173751320	1.00	192.64
0173751330	1.00	192.64
0173751340	1.00	192.64
0173751350	1.00	192.64
0173751360	1.00	192.64
0173751370	1.00	192.64
0173751380	1.00	192.64
0173751390	1.00	192.64
0173751400	1.00	192.64
0173751410	1.00	192.64
0173751420	1.00	192.64

Page 17 of 81

Assessor's Parcel No.	Units	2015/16 Levy
0173751430	1.00	192.64
0173751440	1.00	192.64
0173751450	1.00	192.64
0173751460	1.00	192.64
0173752010	1.00	192.64
0173752020	1.00	192.64
0173752030	1.00	192.64
0173752040	1.00	192.64
0173752050	1.00	192.64
0173752060	1.00	192.64
0173752070	1.00	192.64
0173752080	1.00	192.64
0173753010	1.00	192.64
0173753020	1.00	192.64
0173753030	1.00	192.64
0173753040	1.00	192.64
0173753050	1.00	192.64
0173753060	1.00	192.64
0173753070	1.00	192.64
0173753080	1.00	192.64
0173753090	1.00	192.64
0173753100	1.00	192.64
0173753110	1.00	192.64
0173753120	1.00	192.64
0173753130	1.00	192.64
0173753140	1.00	192.64
0173753150	1.00	192.64
0173753160	1.00	192.64
0173761010	1.00	192.64
0173761020	1.00	192.64
0173761030	1.00	192.64
0173761040	1.00	192.64
0173761050	1.00	192.64
0173761060	1.00	192.64
01737610 70	1.00	192.64
0173761080	1.00	
0173761090	1.00	192.64
0173761100	1.00	192.64
0173761110	1.00	192.64
0173761120	1.00	192.64
0173762010	1.00	192.64
0173762020	1.00	192.64
0173762030	1.00	192.64
0173762040	1.0	0 192.64
0173762050	1.0	0 192.64
0173762060	1.0	0 192.64

Page 18 of 81

Assessor's Parcel No.	Units	2015/16 Levy
0173762070	1.00	192.64
0173762080	1.00	192.64
0173762090	1.00	192.64
0173762100	1.00	192.64
0173762110	1.00	192.64
0173762120	1.00	192.64
0173762130	1.00	192.64
0173762140	1.00	192.64
0173762150	1.00	192.64
0173762160	1.00	192.64
0173762170	1.00	192.64
0173762180	1.00	192.64
0173762190	1.00	192.64
0173762200	1.00	192.64
0173763010	1.00	192.64
0173763020	1.00	192.64
0173763030	1.00	192.64
0173763040	1.00	192.64
0173763050	1.00	192.64
0173763060	1.00	192.64
0173763070	1.00	192.64
0173763080	1.00	192.64
0173763090	1.00	192.64
0173763100	1.00	192.64
0173763110	1.00	192.64
0173771010	1.00	192.64
0173771020	1.00	192.64
0173771030	1.00	192.64
0173771040	1.00	192.64
0173771050	1.00	192.64
0173771060	1.00	192.64
0173771070	1.00	192.64
0173771080	1.00	192.64
0173771090	1.00	192.64
0173771100	1.00	192.64
0173771110	1.00	192.64
0173771120	1.00	192.64
0173771130	1.00	192.64
0173771140	1.00	192.64
0173771150	1.00	192.64
0173771160	1.00	192.64
0173771170	1.00	192.64
0173771180	1.00	192.64
0173771190	1.00	192.64
0173771200	1.00	192.64
0173772010	1.00	192.64

Page 19 of 81

Assessor's Parcel No.	Units	2015/16 Levy
0173772020	1.00	192.64
0173772030	1.00	192.64
0173772040	1.00	192.64
0173772050	1.00	192.64
0173772060	1.00	192.64
0173772070	1.00	192.64
0173772080	1.00	192.64
0173772090	1.00	192.64
0173772100	1.00	192.64
0173772110	1.00	192.64
0173772120	1.00	192.64
0173772130	1.00	192.64
0173772140	1.00	192.64
0173772150	1.00	192.64
0173772160	1.00	192.64
0173772170	1.00	192.64
0173772180	1.00	192.64
0173772190	1.00	192.64
0173772200	1.00	192.64
0173772210	1.00	192.64
0173772220	1.00	192.64
0173772230	1.00	192.64
0173772240	1.00	192.64
Total	759.00	\$146,213.76

ssessor's Parcel No.	Units	2015/16 Levy	Rounding Adj	Actual 2015/16 Levy
0173280450	0.00	\$0.00	\$0.00	\$0.00
0173461010	1.00	233.96	0.00	233.96
0173461020	1.00	233.96	0.00	233.96
0173461030	1.00	233.96	0.00	233.96
0173461040	1.00	233.96	0.00	233.96
0173461050	1.00	233.96	0.00	233.96
0173461060	1.00	233.96	0.00	233.96
0173461070	1.00	233.96	0.00	233.96
0173461080	1.00	233.96	0.00	233.96
0173461090	1.00	233.96	0.00	233.96
0173461100	1.00	233.96	0.00	233.96
0173461110	1.00	233.96	0.00	233.96
0173461120	1.00	233.96	0.00	233.96
0173461130	1.00	233.96	0.00	233.96
0173461140	1.00	233.96	0.00	233.96
0173461150	1.00	233.96	0.00	233.96
0173461160	1.00	233.96	0.00	233.96
0173461170	1.00	233.96	0.00	233.96
0173461180	1.00	233.96	0.00	233.96
0173461190	1.00	233.96	0.00	233.96
0173461200	1.00	233.96	0.00	233.96
0173461210	1.00	233.96	0.00	233.96
0173461220	1.00	233.96	0.00	233.96
0173461230	1.00	233.96	0.00	233.96
0173461240	1.00	233.96	0.00	233.96
0173461250	1.00	233.96	0.00	233.96
0173461260	1.00	233.96	0.00	233.96
0173461270	1.00	233.96	0.00	233.96
0173461280	1.00	233.96	0.00	233.96
0173461290	1.00	233.96	0.00	233.96
0173461300	1.00	233.96	0.00	233.96
0173461310	1.00	233.96	0.00	233.96
0173461320	1.00	233.96	0.00	233.96
0173461330	1.00	233.96	0.00	233.96
0173461340	1.00	233.96	0.00	233.96
0173461350	1.00	233.96	0.00	233.96
0173461360	1.00	233.96	0.00	233.96
0173461370	1.00	233.96	0.00	233.96
0173461380	1.00	233.96	0.00	233.96
0173461390	1.00		0.00	233.96
0173461400	1.00		0.00	233.96
0173461410	1.00		0.00	233.96
0173461420	1.00		0.00	233.96
0173461430	1.00		0.00	233.96
0173461440	1.00		0.00	233.96
0173462010	1.00		0.00	233.96
0173462020	1.00		0.00	233.96

Page 21 of 81

Assessor's Parcel No.	Units	2015/16 Levy	Rounding Adj	Actual 2015/16 Levy
0173462030	1.00	233.96	0.00	233.96
0173462040	1.00	233.96	0.00	233.96
0173462050	1.00	233.96	0.00	233.96
0173462060	1.00	233.96	0.00	233.96
0173462070	1.00	233.96	0.00	233.96
0173462080	1.00	233.96	0.00	233.96
0173462090	1.00	233.96	0.00	233.96
0173462100	1.00	233.96	0.00	233.96
0173462110	1.00	233.96	0.00	233.96
0173462120	1.00	233.96	0.00	233.96
0173462130	1.00	233.96	0.00	233.96
0173462140	1.00	233.96	0.00	233.96
0173462150	1.00	233.96	0.00	233.96
0173462160	1.00	233.96	0.00	233.96
0173462170	1.00	233.96	0.00	233.96
0173462180	1.00	233.96	0.00	233.96
0173462190	1.00	233.96	0.00	233.96
0173462200	1.00	233.96	0.00	233.96
0173462210	1.00	233.96	0.00	233.96
0173462220	1.00	233.96	0.00	233.96
0173462230	1.00	233.96	0.00	233.96
0173462240	1.00	233.96	0.00	233.96
0173471010	1.00	233.96	0.00	233.96
0173471020	1.00	233.96	0.00	233.96
0173471030	1.00	233.96	0.00	233.96
0173471040	1.00	233.96	0.00	233.96
0173471050	1.00	233.96	0.00	233.96
0173471060	1.00	233.96	0.00	233.96
0173471070	1.00	233.96	0.00	233.96
0173471080	1.00	233.96	0.00	233.96
0173471090	1.00	233.96	0.00	233.96
0173471100	1.00	233.96	0.00	233.96
0173471110	1.00	233.96	0.00	
0173472010	1.00	233.96	0.00	233.96
0173472020	1.00	233.96	0.00	
0173472030	1.00	233.96	0.00	233.96
0173472040	1.00	233.96	0.00	233.96
0173472050	1.00	233.96	0.00	233.96
0173472060	1.00	233.96	0.00	233.96
0173472070	1.00	233.96	0.00	233.96
0173472080	1.00	233.96	0.00	233.96
0173472110	1.00	233.96	0.00	233.96
0173472120	1.00	233.96	0.00	233.96
0173472130	1.00	233.96	0.00	233.96
0173472140	1.00	233.90	0.00	233.96
0173472150	1.00	0 233.90	0.00	233.96
0173472160	1.0	0 233.9	6 0.00	233.96

Assessor's Parcel No.	Units	2015/16 Levy	Rounding Adj	Actual 2015/16 Levy
0173472170	1.00	233.96	0.00	233.96
0173472180	1.00	233.96	0.00	233.96
0173473010	1.00	233.96	0.00	233.96
0173473020	1.00	233.96	0.00	233.96
0173473030	1.00	233.96	0.00	233.96
0173473040	1.00	233.96	0.00	233.96
0173473050	1.00	233.96	0.00	233.96
0173473060	1.00	233.96	0.00	233.96
0173473070	1.00	233.96	0.00	233.96
0173473080	1.00	233.96	0.00	233.96
0173473090	1.00	233.96	0.00	233.96
0173473100	1.00	233.96	0.00	233.96
0173473110	1.00	233.96	0.00	233.96
0173473120	1.00	233.96	0.00	233.96
0173473130	1.00	233.96	0.00	233.96
0173473140	1.00	233.96	0.00	233.96
0173473150	1.00	233.96	0.00	233.96
0173473160	1.00	233.96	0.00	233.96
0173473170	1.00	233.96	0.00	233.96
0173473180	1.00	233.96	0.00	233.96
0173473190	1.00	233.96	0.00	233.96
0173473190	1.00	233.96	0.00	233.96
0173473200	1.00	233.96	0.00	233.96
0173473210			0.00	
	1.00	233.96		233.96
0173473230	1.00	233.96	0.00	233.96
0173473240	1.00	233.96	0.00	233.96
0173473250	1.00	233.96	0.00	233.96
0173473260	1.00	233.96	0.00	233.96
0173473270	1.00	233.96	0.00	233.96
0173473280	1.00	233.96	0.00	233.96
0173473290	1.00	233.96	0.00	233.96
0173473300	1.00	233.96	0.00	233.96
0173473310	1.00	233.96	0.00	233.96
0173473320	1.00	233.96	0.00	233.96
0173473330	1.00	233.96	0.00	233.96
0173473340	1.00	233.96	0.00	233.96
0173473350	1.00	233.96	0.00	233.96
0173473360	1.00	233.96	0.00	233.96
0173473370	1.00	233.96	0.00	233.96
0173473380	1.00	233.96	0.00	233.96
0173474010	1.00	233.96	0.00	233.96
0173474020	1.00	233.96	0.00	233.96
0173474030	1.00	233.96	0.00	233.96
0173474040	1.00	233.96	0.00	233.96
0173474050	1.00	233.96	0.00	233.96
0173474060	1.00	233.96	0.00	233.96
0173474070	1.00	233.96	0.00	233.96

Page 23 of 81

Assessor's Parcel No.	Units	2015/16 Levy	Rounding Adj	Actual 2015/16 Levy
0173474080	1.00	233.96	0.00	233.96
0173474090	1.00	233.96	0.00	233.96
0173474100	1.00	233.96	0.00	233.96
0173474110	1.00	233.96	0.00	233.96
0173474120	1.00	233.96	0.00	233.96
0173474130	1.00	233.96	0.00	233.96
0173474140	1.00	233.96	0.00	233.96
0173474150	1.00	233.96	0.00	233.96
0173474160	1.00	233.96	0.00	233.96
0173474170	1.00	233.96	0.00	233.96
0173474180	1.00	233.96	0.00	233.96
0173475010	1.00	233.96	0.00	233.96
0173475020	1.00	233.96	0.00	233.96
0173475030	1.00	233.96	0.00	233.96
0173475040	1.00	233.96	0.00	233.96
0173475050	1.00	233.96	0.00	233.96
0173475060	1.00	233.96	0.00	233.96
0173475070	1.00	233.96	0.00	233.96
0173475080	1.00	233.96	0.00	233.96
0173475090	1.00	233.96	0.00	233.96
0173521010	1.00	233.96	0.00	233.96
0173521020	1.00	233.96	0.00	233.96
0173521030	1.00	233.96	0.00	233.96
0173521040	1.00	233.96	0.00	233.96
0173521050	1.00	233.96	0.00	233.96
0173521060	1.00	233.96	0.00	233.96
0173521070	1.00	233.96	0.00	233.96
0173521080	1.00	233.96	0.00	233.96
0173521090	1.00	233.96	0.00	233.96
0173521100	1.00	233.96	0.00	233.96
0173521110	1.00	233.96	0.00	233.96
0173521120	1.00	233.96	0.00	233.96
0173521130	1.00	233.96	0.00	233.96
0173521140	1.00	233.96	0.00	233.96
0173522010	1.00	233.96	0.00	233.96
0173522020	1.00	233.96	0.00	233.96
0173522030	1.00	233.96	0.00	233.96
0173522040	1.00	233.96	0.00	233.96
0173522050	1.00	233.96	0.00	233.96
0173522060	1.00	233.96	0.00	233.96
0173522070	1.00	233.96	0.00	233.96
0173522080	1.00	233.96	0.00	233.96
0173522090	1.00	233.96	0.00	233.96
0173522100	1.00	0 233.96	0.00	233.96
0173522110	1.00	0 233.90	6 0.00	233.96
0173522120	1.0	0 233.9	0.00	233.96
0173522130	1.0	0 233.9	6 0.00	233.96

Assessor's Parcel No.	Units	2015/16 Levy	Rounding Adj	Actual 2015/16 Levy
0173522140	1.00	233.96	0.00	233.96
0173523020	1.00	233.96	0.00	233.96
0173523030	1.00	233.96	0.00	233.96
0173523040	1.00	233.96	0.00	233.96
0173523050	1.00	233.96	0.00	233.96
0173523060	1.00	233.96	0.00	233.96
0173523070	1.00	233.96	0.00	233.96
0173523080	1.00	233.96	0.00	233.96
0173523090	1.00	233.96	0.00	233.96
0173523100	1.00	233.96	0.00	233.96
0173523110	1.00	233.96	0.00	233.96
0173523120	1.00	233.96	0.00	233.96
0173523130	1.00	233.96	0.00	233.96
0173523140	1.00	233.96	0.00	233.96
0173523150	1.00	233.96	0.00	233.96
0173523160	1.00	233.96	0.00	233.96
0173523170	1.00	233.96	0.00	233.96
0173523180	1.00	233.96	0.00	233.96
0173523190	1.00	233.96	0.00	233.96
0173523200	1.00	233.96	0.00	233.96
0173523210	1.00	233.96	0.00	233.96
0173523220	1.00	233.96	0.00	233.96
0173523230	1.00	233.96	0.00	233.96
0173523240	1.00	233.96	0.00	233.96
0173523250	0.00	0.00	0.00	0.00
0173523280	1.00	233.96	0.00	233.96
0173523290	1.00	233.96	0.00	233.96
0173524010	1.00	233.96	0.00	233.96
0173524020	1.00	233.96	0.00	233.96
0173524030	1.00	233.96	0.00	233.96
0173524040	1.00	233.96	0.00	233.96
0173524050	1.00	233.96	0.00	233.96
0173524060	1.00	233.96	0.00	233.96
0173524070	1.00	233.96	0.00	233.96
0173524080	1.00	233.96	0.00	233.96
0173524090	1.00	233.96	0.00	233.96
0173524100	1.00	233.96	0.00	233.96
0173531010	1.00	233.96	0.00	233.96
0173531020	1.00	233.96	0.00	233.96
0173531030	1.00	233.96	- 0.00	233.96
0173531040	1.00	233.96	0.00	233.96
0173531050	1.00	233.96	0.00	233.96
0173531060	1.00	233.96	0.00	233.96
0173531070	1.00	233.96	0.00	233.96
0173532010	1.00	233.96	0.00	233.96
0173532020	1.00	233.96	0.00	233.96
0173532030	1.00	233.96	0.00	233.96

Page 25 of 81

Assessor's Parcel No.	Units	2015/16 Levy	Rounding Adj	Actual 2015/16 Levy
0173532040	1.00	233.96	0.00	233.96
0173532050	1.00	233.96	0.00	233.96
0173532060	1.00	233.96	0.00	233.96
0173532070	1.00	233.96	0.00	233.96
0173532080	1.00	233.96	0.00	233.96
0173532090	1.00	233.96	0.00	233.96
0173532100	1.00	233.96	0.00	233.96
0173532110	1.00	233.96	0.00	233.96
0173532120	1.00	233.96	0.00	233.96
0173532130	1.00	233.96	0.00	233.96
0173532140	1.00	233.96	0.00	233.96
0173533010	1.00	233.96	0.00	233.96
0173533020	1.00	233.96	0.00	233.96
0173533030	1.00	233.96	0.00	233.96
0173533040	1.00	233.96	0.00	233.96
0173533050	1.00	233.96	0.00	233.96
0173533060	1.00	233.96	0.00	233.96
0173533070	1.00	233.96	0.00	233.96
0173533080	1.00	233.96	0.00	233.96
0173533090	1.00	233.96	0.00	233.96
0173534010	1.00	233.96	0.00	233.96
0173534020	1.00	233.96	0.00	233.96
0173534030	1.00	233.96	0.00	233.96
0173534040	1.00	233.96	0.00	233.96
0173534050	1.00	233.96	0.00	233.96
0173534060	1.00	233.96	0.00	233.96
0173535010	1.00	233.96	0.00	233.96
0173535020	1.00	233.96	0.00	233.96
0173535030	1.00	233.96	0.00	233.96
0173535040	1.00	233.96	0.00	233.96
0173535050	1.00	233.96	0.00	233.96
0173535060	1.00	233.96	0.00	233.96
0173535070	1.00	233.96	0.00	233.96
0173535080	1.00		0.00	233.96
0173535090	1.00	233.96	0.00	233.96
0173536010	0.00	0.00	0.00	0.00
0173536020	1.00			
0173536030	1.00			
0173536040	1.00			
0173536050	1.00			
0173536060	0.00			
0173536070	1.00			
0173536080	0.00			
0173541010	0.00			=
0173542010	1.00			
0173542020	1.00			
0173542030	1.00	0 233.9	6 0.00	233.96

Assessor's Parcel No.	Units	2015/16 Levy	Rounding Adj	Actual 2015/16 Levy
0173542040	1.00	233.96	0.00	233.96
0173542050	1.00	233.96	0.00	233.96
0173542060	1.00	233.96	0.00	233.96
0173542070	1:00	233.96	0.00	233.96
0173542080	1.00	233.96	0.00	233.96
0173542090	1.00	233.96	0.00	233.96
0173542100	1.00	233.96	0.00	233.96
0173542110	1.00	233.96	0.00	233.96
0173542120	1.00	233.96	0.00	233.96
0173542130	1.00	233.96	0.00	233.96
0173542140	1.00	233.96	0.00	233.96
0173542150	1.00	233.96	0.00	233.96
0173542160	1.00	233.96	0.00	233.96
0173542170	1.00	233.96	0.00	233.96
0173542180	1.00	233.96	0.00	233.96
0173542190	1.00	233.96	0.00	233.96
0173542200	1.00	233.96	0.00	233.96
0173542210	1.00	233.96	0.00	233.96
0173542220	1.00	233.96	0.00	233.96
0173542230	1.00	233.96	0.00	233.96
0173543010	1.00	233.96	0.00	233.96
0173543020	1.00	233.96	0.00	233.96
0173543030	1.00	233.96	0.00	233.96
0173543040	1.00	233.96	0.00	233.96
0173543050	1.00	233.96	0.00	233.96
0173543060	1.00	233.96	0.00	233.96
0173543070	1.00	233.96	0.00	233.96
0173551010	1.00	233.96	0.00	233.96
0173551020	1.00	233.96	0.00	233.96
0173551030	1.00	233.96	0.00	233.96
0173551040	1.00	233.96	0.00	233.96
0173551050	1.00	233.96	0.00	233.96
0173551060	1.00	233.96	0.00	233.96
0173551070	1.00	233.96	0.00	233.96
0173551080	1.00	233.96	0.00	233.96
0173551090	1.00	233.96	0.00	233.96
0173551100	1.00	233.96	0.00	233.96
0173551110	1.00	233.96	0.00	233.96
0173551120	1.00	233.96	0.00	233.96
0173551130	1.00	233.96	0.00	233.96
0173551140	1.00	233.96	0.00	233.96
0173551150	1.00	233.96	0.00	233.96
0173551160	1.00	233.96	0.00	233.96
0173551170	1.00	233.96	0.00	233.96
0173552050	1.00	233.96	0.00	233.96
0173552060	1.00	233.96	0.00	233.96
0173552070	1.00	233.96	0.00	233.96

Page 27 of 81

Assessor's Parcel No.	Units	2015/16 Levy	Rounding Adj	Actual 2015/16 Levy
0173552080	1.00	233.96	0.00	233.96
0173552090	1.00	233.96	0.00	233.96
0173552100	1.00	233.96	0.00	233.96
0173552110	1.00	233.96	0.00	233.96
0173552120	1.00	233.96	0.00	233.96
0173552130	1.00	233.96	0.00	233.96
0173552140	1.00	233.96	0.00	233.96
0173552150	1.00	233.96	0.00	233.96
0173552160	1.00	233.96	0.00	233.96
0173552170	1.00	233.96	0.00	233.96
0173552180	1.00	233.96	0.00	233.96
0173552260	1.00	233.96	0.00	233.96
0173552270	1.00	233.96	0.00	233.96
0173552280	1.00	233.96	0.00	233.96
0173552290	1.00	233.96	0.00	233.96
0173552300	1.00	233.96	0.00	233.96
0173552310	1.00	233.96	0.00	233.96
0173552320	1.00	233.96	0.00	233.96
0173552330	1.00	233.96	0.00	233.96
0173552340	1.00	233.96	0.00	233.96
0173552350	1.00	233.96	0.00	233.96
0173553010	1.00	233.96	0.00	233.96
0173553020	1.00	233.96	0.00	233.96
0173553030	1.00	233.96	0.00	233.96
0173553040	1.00	233.96	0.00	233.96
0173553050	1.00	233.96	0.00	233.96
0173553060	1.00	233.96	0.00	233.96
0173553070	1.00	233.96	0.00	233.96
0173553080	1.00	233.96	0.00	233.96
0173553090	1.00	233.96	0.00	233.96
0173553100	1.00		0.00	233.96
0173553110	1.00		0.00	233.96
0173553120	1.00		0.00	233.96
0173553130	1.00		0.00	233.96
0173553140	1.00		0.00	233.96
0173553150	1.00	233.96		
0173553160	1.00			
0173571010	1.00			
0173571020	1.00	233.96	0.00	
0173572010	1.00	233.96	0.00	
0173572020	1.00	233.96	0.00	
0173572030	1.00			-
0173572040	1.00	233.96	0.00	
0173572050	1.00	233.96		
0173572060	1.00	233.96	0.00	
0173572070	1.00	233.96	0.00	
0173572080	1.00	233.96	0.00	233.96

Assessor's Parcel No.	Units	2015/16 Levy	Rounding Adj	Actual 2015/16 Levy
0173572090	1.00	233.96	0.00	233.96
0173572100	1.00	233.96	0.00	233.96
0173573010	1.00	233.96	0.00	233.96
0173573020	1.00	233.96	0.00	233.96
0173573030	1.00	233.96	0.00	233.96
0173573040	1.00	233.96	0.00	233.96
0173573050	1.00	233.96	0.00	233.96
0173573060	1.00	233.96	0.00	233.96
0173573070	1.00	233.96	0.00	233.96
0173573080	1.00	233.96	0.00	233.96
0173573090	1.00	233.96	0.00	233.96
0173573100	1.00	233.96	0.00	233.96
0173573110	1.00	233.96	0.00	233.96
0173573120	1.00	233.96	0.00	233.96
0173573130	1.00	233.96	0.00	233.96
0173573140	1.00	233.96	0.00	233.96
0173573150	1.00	233.96	0.00	233.96
0173573160	1.00	233.96	0.00	233.96
0173573170	1.00	233.96	0.00	233.96
0173573180	1.00	233.96	0.00	233.96
0173573190	1.00	233.96	0.00	233.96
0173574010	1.00	233.96	0.00	233.96
0173574020	1.00	233.96	0.00	233.96
0173574030	1.00	233.96	0.00	233.96
0173574040	1.00	233.96	0.00	233.96
0173574050	1.00	233.96	0.00	233.96
0173574060	1.00	233.96	0.00	233.96
0173574070	1.00	233.96	0.00	233.96
0173574080	1.00	233.96	0.00	233.96
0173574090	1.00	233.96	0.00	233.96
0173574100	1.00	233.96	0.00	233.96
0173574110	1.00	233.96	0.00	233.96
0173574120	1.00	233.96	0.00	233.96
0173574130	1.00	233.96	0.00	233.96
0173574140	1.00	233.96	0.00	233.96
0173581010	1.00	233.96	0.00	233.96
0173581020	1.00	233.96	0.00	233.96
0173581030	1.00	233.96	0.00	233.96
0173581040	1.00	233.96	0.00	233.96
0173581050	1.00	233.96	0.00	233.96
0173581060	1.00	233.96	0.00	233.96
0173581070	1.00	233.96	0.00	233.96
0173581080	1.00	233.96	0.00	233.96
0173581090	1.00	233.96	0.00	233.96
0173581100	1.00	233.96	0.00	233.96
0173581110	1.00	233.96	0.00	233.96
0173581120	1.00	233.96	0.00	233.96

Page 29 of 81

Assessor's Parcel No.	Units	2015/16 Levy	Rounding Adj	Actual 2015/16 Levy
0173581130	1.00	233.96	0.00	233.96
0173581140	1.00	233.96	0.00	233.96
0173581150	1.00	233.96	0.00	233.96
0173581160	1.00	233,96	0.00	233.96
0173581170	1.00	233.96	0.00	233.96
0173581180	1.00	233.96	0.00	233.96
0173581190	1.00	233.96	0.00	233.96
0173581200	1.00	233.96	0.00	233.96
0173581210	1.00	233.96	0.00	233.96
0173581220	1.00	233.96	0.00	233.96
0173581230	1.00	233.96	0.00	233.96
0173581240	1.00	233.96	0.00	233.96
0173581250	1.00	233.96	0.00	233.96
0173581260	1.00	233.96	0.00	233.96
0173581270	1.00	233.96	0.00	233.96
0173581280	1.00	233.96	0.00	233.96
0173581290	1.00	233.96	0.00	233.96
0173581300	1.00	233.96	0.00	233.96
0173581310	1.00	233.96	0.00	233.96
0173581310	1.00	233.96	0.00	233.96
0173581330	1.00	233.96	0.00	233.96
0173581340	1.00	233.96	0.00	
0173581350			0.00	233.96
0173581360	1.00	233.96		233.96
0173581370	1.00	233.96	0.00	233.96
	1.00	233.96	0.00	233.96
0173581380 0173581390	1.00		0.00	233.96
	1.00		0.00	233.96
0173581400	1.00		0.00	233.96
0173581410	1.00		0.00	233.96
0173581420	1.00		0.00	233.96
0173581430	1.00			233.96
0173581440	1.00			
0173581450	1.00			
0173581460	1.00			
0173581470	1.00			
0173581480	1.00			
0173581490	1.00			
0173581500	1.00			
0173581510	1.00			
0173581520	1.00			
0173581530	1.00			
0173581540	1.0			
0173581550	1.0			
0173581560	1.0			
0173581570	1.0			
0173581580	1.0			
0173582010	1.0	0 233.9	6 0.0	0 233.96

Assessor's Parcel No. Units 20°	15/16 Levy	Rounding Adj	Actual 2015/16 Levy
0173582020 1.00	233.96	0.00	233.96
0173582030 1.00	233.96	0.00	233.96
0173582040 1.00	233.96	0.00	233.96
0173582050 1.00	233.96	0.00	233.96
0173582060 1.00	233.96	0.00	233.96
0173582070 1.00	233.96	0.00	233.96
0173582080 1.00	233.96	0.00	233.96
0173591010 1.00	233.96	0.00	233.96
0173591020 1.00	233.96	0.00	233.96
0173591030 1.00	233.96	0.00	233.96
0173591040 1.00	233.96	0.00	233.96
0173591050 1.00	233.96	0.00	233.96
0173591060 1.00	233.96	0.00	233.96
0173591070 1.00	233.96	0.00	233.96
0173591080 1.00	233.96	0.00	
0173591000 1.00	233.96	0.00	233.96
0173591100 1.00	233.96	0.00	233.96
0173591100 1.00			233.96
	233.96	0.00	233.96
	233.96	0.00	233.96
0173591130 1.00	233.96	0.00	233.96
0173591140 1.00	233.96	0.00	233.96
0173591150 1.00	233.96	0.00	233.96
0173591160 1.00	233.96	0.00	233.96
0173592010 1.00	233.96	0.00	233.96
0173592020 1.00	233.96	0.00	233.96
0173592030 1.00	233.96	0.00	233.96
0173592040 1.00	233.96	0.00	233.96
0173592050 1.00	233.96	0.00	233.96
0173592060 1.00	233.96	0.00	233.96
0173592070 1.00	233.96	0.00	233.96
0173592080 1.00	233.96	0.00	233.96
0173592090 1.00	233.96	0.00	233.96
0173592100 1.00	233.96	0.00	233.96
0173592110 1.00	233.96	0.00	233.96
0173592120 1.00	233.96	0.00	233.96
0173592130 1.00	233.96	0.00	233.96
0173592140 1.00	233.96	0.00	233.96
0173593010 1.00	233.96	0.00	233.96
0173593020 1.00	233.96	0.00	233.96
0173593030 1.00	233.96	0.00	233.96
0173593040 1.00	233.96	0.00	233.96
0173593050 1.00	233.96	0.00	233.96
0173593060 1.00	233.96	0.00	233.96
0173593070 1.00	233.96	0.00	233.96
0173593080 1.00	233.96	0.00	233.96
0173593090 1.00	233.96	0.00	233.96
0173593100 1.00	233.96	0.00	233.96

Page 31 of 81

Assessor's Parcel No.	Units	2015/16 Levy	Rounding Adj	Actual 2015/16 Levy
0173593110	1.00	233.96	0.00	233.96
0173593120	1.00	233.96	0.00	233.96
0173593130	1.00	233.96	0.00	233.96
0173593140	1.00	233.96	0.00	233.96
0173593150	1.00	233.96	0.00	233.96
0173593160	1.00	233.96	0.00	233.96
0173593170	1.00	233.96	0.00	233.96
0173593180	1.00	233.96	0.00	233.96
0173593190	1.00	233.96	0.00	233.96
0173593200	1.00	233.96	0.00	233.96
0173593210	1.00	233.96	0.00	233.96
0173593220	1.00	233.96	0.00	233.96
0173594010	1.00	233.96	0.00	233.96
0173594020	1.00	233.96	0.00	233.96
0173594030	1.00	233.96	0.00	233.96
0173594040	1.00	233.96	0.00	233.96
0173594050	1.00	233.96	0.00	233.96
0173594060	1.00	233.96	0.00	233.96
0173594070	1.00	233.96	0.00	233.96
0173594080	1.00	233.96	0.00	233.96
0173594090	1.00	233.96	0.00	233.96
0173594100	1.00	233.96	0.00	233.96
0173594110	1.00	233.96	0.00	233.96
0173594120	1.00	233.96	0.00	233.96
0173594130	1.00	233.96	0.00	233.96
0173594140	1.00	233.96	0.00	233.96
0173594150	1.00	233.96	0.00	233.96
0173594160	1.00	233.96	0.00	233.96
0173594170	1.00	233.96	0.00	233.96
0173594180	1.00	233.96	0.00	233.96
0173594190	1.00	233.96	0.00	233.96
0173594200	1.00	233.96	0.00	233.96
0173594210	1.00	233.96	0.00	233.96
0173595010	1.00	233.96	0.00	233.96
0173595020	1.00	233.96	0.00	233.96
0173595030	1.00	233.96	0.00	233.96
0173595040	1.00	233.96	0.00	233.96
0173595050	1.00	233.96	0.00	233.96
0173595060	1.00	233.96	0.00	233.96
0173595070	1.00	233.96	0.00	233.96
0173595080	1.00	233.96	0.00	233.96
0173595090	1.00			
0173595100	1.00			
0173595110	1.00			
0173601010	1.00			
0173601020	1.0			
0173601030	1.0	0 233.9	6 0.00	233.96

Assessor's Parcel No.	Units	2015/16 Levy	Rounding Adj	Actual 2015/16 Levy
0173601040	1.00	233.96	0.00	233.96
0173601050	1.00	233.96	0.00	233.96
0173601060	1.00	233.96	0.00	233.96
0173601070	1.00	233.96	0.00	233.96
0173601080	1.00	233.96	0.00	233.96
0173601090	1.00	233.96	0.00	233.96
0173601100	1.00	233.96	0.00	233.96
0173601110	1.00	233.96	0.00	233.96
0173601120	1.00	233.96	0.00	233.96
0173602010	1.00	233.96	0.00	233.96
0173602020	1.00	233.96	0.00	233.96
0173602030	1.00	233.96	0.00	233.96
0173602040	1.00	233.96	0.00	233.96
0173602050	1.00	233.96	0.00	233.96
0173602060	1.00	233.96	0.00	233.96
0173602070	1.00	233.96	0.00	233.96
0173602080	1.00	233.96	0.00	233.96
0173602090	1.00	233.96	0.00	233.96
0173602100	1.00	233.96	0.00	233.96
0173602110	1.00	233.96	0.00	233.96
0173602120	1.00	233.96	0.00	233.96
0173602130	1.00	233.96	0.00	233.96
0173602140	1.00	233.96	0.00	233.96
0173602150	1.00	233.96	0.00	233.96
0173602160	1.00	233.96	0.00	233.96
0173602170	1.00	233.96	0.00	233.96
0173602180	1.00	233.96	0.00	233.96
0173602190	1.00	233.96	0.00	233.96
0173602200	1.00	233.96	0.00	233.96
0173602210	1.00	233.96	0.00	233.96
0173602220	1.00	233.96	0.00	233.96
0173602230	1.00	233.96	0.00	233.96
0173602240	1.00	233.96	0.00	233.96
0173602250	1.00	233.96	0.00	233.96
0173602260	1.00	233.96	0.00	233.96
0173602270	1.00	233.96	0.00	233.96
0173603010	1.00	233.96	0.00	233.96
0173603020	1.00	233.96	0.00	233.96
0173603030	1.00	233.96	0.00	233.96
0173603040	1.00	233.96	0.00	233.96
0173603050	1.00	233.96	0.00	233.96
0173603060	1.00	233.96	0.00	233.96
0173603070	1.00		0.00	233.96
0173603080	1.00	233.96	0.00	233.96
0173603090	1.00		0.00	233.96
0173603100	1.00		0.00	233.96
0173603110	1.00		0.00	233.96
0170000110	1.50	200.00	0.00	200.00

Page 33 of 81

Assessor's Parcel No.	Units	2015/16 Levy	Rounding Adj	Actual 2015/16 Levy
0173603120	1.00	233.96	0.00	233.96
0173603130	1.00	233.96	0.00	233.96
0173603140	1.00	233.96	0.00	233.96
0173603150	1.00	233.96	0.00	233.96
0173603160	1.00	233.96	0.00	233.96
0173603170	1.00	233.96	0.00	233.96
0173603180	1.00	233.96	0.00	233.96
0173603190	1.00	233.96	0.00	233.96
0173603200	1.00	233.96	0.00	233.96
0173603210	1.00	233.96	0.00	233.96
0173603220	1.00	233.96	0.00	233.96
0173603230	1.00	233.96	0.00	233.96
0173603240	1.00	233.96	0.00	233.96
0173603250	1.00	233.96	0.00	233.96
0173603260	1.00	233.96	0.00	233.96
0173603270	1.00	233.96	0.00	233.96
0173603280	1.00	233.96	0.00	
0173603290	1.00	233.96	0.00	233.96 233.96
0173603300	1.00	233.96	0.00	233.96
0173604010	1.00	233.96	0.00	233.96 233.96
0173604020	1.00	233.96	0.00	233.96
0173604030	1.00	233.96	0.00	233.96
0173604040	1.00	233.96	0.00	233.96
0173604050	1.00	233.96	0.00	233.96
0173604060	1.00	233.96	0.00	233.96
0173604070	1.00	233.96	0.00	233.96
0173604080	1.00	233.96	0.00	233.96
0173604090	1.00	233.96	0.00	233.96
0173604100	1.00	233.96	0.00	233.96
0173604110	1.00	233.96	0.00	233.96
0173604120	1.00	233.96	0.00	233.96
0173604130	1.00	233.96	0.00	233.96
0173604140	1.00	233.96	0.00	233.96
0173604150	1.00	233.96	0.00	233.96
0173604160	1.00	233.96	0.00	233.96
0173604170	1.00	233.96	0.00	233.96
0173604180	1.00	233.96	0.00	233.96
0173604190	1.00	233.96	0.00	233.96
0173604200	1.00	233.96		233.96
0173604210	1.00	233.96		233.96
0173604220	1.00	233.96		233.96
0173604230	1.00			233.96
0173604240	1.00			
0173605010	1.00			
0173605020	1.00			
0173605030	1.00			
0173605040	1.00	233.96		

Assessor's Parcel No.	Units	2015/16 Levy	Rounding Adj	Actual 2015/16 Levy
0173605050	1.00	233.96	0.00	233.96
0173605060	1.00	233.96	0.00	233.96
0173605070	1.00	233.96	0.00	233.96
0173605080	1.00	233.96	0.00	233.96
0173605090	1.00	233.96	0.00	233.96
0173605100	1.00	233.96	0.00	233.96
0173605110	1.00	233.96	0.00	233.96
0173605120	1.00	233.96	0.00	233.96
0173605130	1.00	233.96	0.00	233.96
0173605140	1.00	233.96	0.00	233.96
0173605150	1.00	233.96	0.00	233.96
0173605160	1.00	233.96	0.00	233.96
0173605170	1.00	233.96	0.00	233.96
0173605180	1.00	233.96	0.00	233.96
0173605190	1.00	233.96	0.00	233.96
0173611010	1.00	233.96	0.00	233.96
0173611020	1.00	233.96	0.00	233.96
0173611030	1.00	233.96	0.00	233.96
0173611040	1.00	233.96	0.00	233.96
0173611050	1.00	233.96	0.00	233.96
0173612010	0.00	0.00	0.00	0.00
0173612020	1.00	233.96	0.00	233.96
0173612030	1.00	233.96	0.00	233.96
0173612040	1.00	233.96	0.00	233.96
0173612050	1.00	233.96	0.00	233.96
0173612060	1.00	233.96	0.00	233.96
0173612070	1.00	233.96	0.00	233.96
0173612080	1.00	233.96	0.00	233.96
0173612160	1.00	233.96	0.00	233.96
0173612170	1.00	233.96	0.00	233.96
0173612180	1.00	233.96	0.00	233.96
0173612190	1.00	233.96	0.00	233.96
0173612200	1.00	233.96	0.00	233.96
0173612210	1.00	233.96	0.00	233.96
0173612220	1.00	233.96	0.00	233.96
0173612230	1.00	233.96	0.00	233.96
0173612240	1.00	233.96	0.00	233.96
0173612250	1.00	233.96	0.00	233.96
0173612260	1.00	233.96	0.00	233.96
0173612270	1.00	233.96		233.96
0173612280	1.00	233.96		233.96
0173612310	1.00	233.96		233.96
0173612320	1.00	233.96		233.96
0173612330	1.00	233.96		233.96
0173612340	1.00	233.96		233.96
0173612350	1.00			233.96
0173612360	1.00	233.96	0.00	233.96

Page 35 of 81

Assessor's Parcel No.	Units	2015/16 Levy	Rounding Adj	Actual 2015/16 Levy
0173612370	1.00	233.96	0.00	233.96
0173612380	1.00	233.96	0.00	233.96
0173612390	1.00	233.96	0.00	233.96
0173612400	1.00	233.96	- 0.00	233.96
0173612410	1.00	233.96	0.00	233.96
0173612420	0.00	0.00	0.00	0.00
0173612430	1.00	233.96	0.00	233.96
0173612440	1.00	233.96	0.00	233.96
0173612450	1.00	233.96	0.00	233.96
0173612460	1.00	233.96	0.00	233.96
0173612470	1.00	233.96	0.00	233.96
0173612480	1.00	233.96	0.00	233.96
0173612490	1.00	233.96	0.00	233.96
0173613080	1.00	233.96	0.00	233.96
0173613090	1.00	233.96	0.00	233.96
0173613100	1.00	233.96	0.00	233.96
0173613110	1.00	233.96	0.00	233.96
0173613120	1.00	233.96	0.00	233.96
0173613130	1.00	233.96	0.00	233.96
0173613140	1.00	233.96	0.00	233.96
0173613150	1.00	233.96	0.00	233.96
0173613160	1.00	233.96	0.00	233.96
0173613170	1.00	233.96	0.00	233.96
0173613180	1.00	233.96	0.00	233.96
0173621010	1.00	233.96	0.00	233.96
0173621020	1.00	233.96	0.00	233.96
0173621030	1.00		0.00	233.96
0173621040	1.00		0.00	233.96
0173621050	1.00	233.96	0.00	233.96
0173621060	1.00		0.00	233.96
0173621070	1.00	233.96	0.00	233.96
0173621080	1.00	233.96	0.00	233.96
0173621090	1.00	233.96	0.00	233.96
0173621100	1.00	233.96	0.00	233.96
0173621110	1.00	233.96	0.00	233.96
0173621120	1.00	233.96	0.00	233.96
0173621130	1.00	233.96	0.00	233.96
0173621140	1.00	233.96	0.00	233.96
0173621170	1.00	233.96	0.00	233.96
0173621180	1.00	233.96	0.00	233.96
0173621190	1.00	233.96	0.00	233.96
0173621200	1.00	233.96	0.00	233.96
0173621210	1.00	233.96	0.00	233.96
0173621220	1.00	0 233.96	0.00	233.96
0173621230	1.00	0 233.96	0.00	233.96
0173621240	1.00	0 233.90	0.00	233.96
0173621250	1.0	0 233.9	0.00	233.96

	2015/16 Levy	Rounding Adj	Actual 2015/16 Levy
0173621260 1.0	0 233.96	0.00	233.96
0173621270 1.0	00 233.96	0.00	233.96
0173621280 1.0	00 233.96	0.00	233.96
0173621290 1.0	0 233.96	0.00	233.96
0173621300 1.0	00 233.96	0.00	233.96
0173621310 1.0	00 233.96	0.00	233.96
0173621320 1.0	00 233.96	0.00	233.96
0173621330 1.0	00 233.96	0.00	233.96
0173621340 1.0	00 233.96	0.00	233.96
0173621350 1.0	00 233.96	0.00	233.96
0173621360 1.0	00 233.96	0.00	233.96
0173621370 1.	00 233.96	0.00	233.96
0173621380	00 233.96	0.00	233.96
0173621390 1.0	00 233.96	0.00	233.96
0173621400 1.	00 233.96	0.00	233.96
0173621410 1.	00 233.96	0.00	233.96
0173621420 1.	00 233.96	0.00	233.96
0173621430 1.	00 233.96	0.00	233.96
0173621440 1.	00 233.96	0.00	233.96
0173621450 1.	00 233.96	0.00	233.96
0173621460 1.	00 233.96	0.00	233.96
0173621470 1.	00 233.96	0.00	233.96
0173621480 1.	00 233.96	0.00	233.96
0173621490 1.	00 233.96	0.00	233.96
0173621500 1.	00 233.96	0.00	233.96
0173621510 1.	00 233.96	0.00	233.96
0173621520 1.	.00 233.96	0.00	233.96
0173621530 1	.00 233.96	0.00	233.96
0173621540 1	.00 233.96	0.00	233.96
0173621550 1	.00 233.96	0.00	233.96
0173621560 1	.00 233.96	0.00	233.96
0173670020 5	.20 1,216.59	(0.01)	1,216.58
0173670040 6	.00 1,403.76	0.00	1,403.76
0173670210 2	.55 596.60		596.60
0173670220 2	.10 491.32	0.00	491.32
0173670230 4	.00 935.84	0.00	935.84
0173670240 1	.85 432.83	(0.01)	432.82
0173670250 2	.50 584.90	0.00	584.90
0173670260 12	.65 2,959.59	(0.01)	
0173670270 4	.25 994.33	• •	
0173670280 4	.05 947.54		947.54
0173670290 4	.40 1,029.42		1,029.42
0173670300 2	.35 549.81	, ,	
0173670310 2	2.30 538.1		
0173670320	1.10 959.24		959.24
0173670330 2	2.45 573.20		573.20
	2.45 573.20	0.00	573.20

Page 37 of 81

Assessor's Parcel No.	Units	2015/16 Levy	Rounding Adj	Actual 2015/16 Levy
0173670350	3.40	795.46	0.00	795.46
0173670360	3.60	842.26	0.00	842.26
0173670370	3.30	772.07	(0.01)	772.06
0173670380	2.20	514.71	(0.01)	514.70
0173681010	1.00	233.96	0.00	233.96
0173681020	1.00	233.96	0.00	233.96
0173681030	1.00	233.96	0.00	233.96
0173681040	1.00	233.96	0.00	233.96
0173681050	1.00	233.96	0.00	233.96
0173681060	1.00	233.96	0.00	233.96
0173681070	1.00	233.96	0.00	233.96
0173681080	1.00	233.96	0.00	233.96
0173681090	1.00	233.96	0.00	233.96
0173681100	1.00	233.96	0.00	233.96
0173681110	1.00	233.96	0.00	233.96
0173681120	1.00	233.96	0.00	233.96
0173681130	1.00	233.96	0.00	233.96
0173681140	1.00	233.96	0.00	233.96
0173681150	1.00	233.96	0.00	233.96
0173681160	1.00	233.96	0.00	233.96
0173682010	1.00	233.96	0.00	233.96
0173682020	1.00	233.96	0.00	233.96
0173682030	1.00	233.96	0.00	233.96
0173682080	1.00	233.96	0.00	233.96
0173682090	1.00	233.96	0.00	233.96
0173682100	1.00	233.96	0.00	233.96
0173682110	1.00	233.96	0.00	233.96
0173682120	1.00	233.96	0.00	233.96
0173682130	1.00	233.96	0.00	233.96
0173682140	1.00	233.96	0.00	233.96
0173682150	1.00	233.96	0.00	233.96
0173682160	1.00	233.96	0.00	233.96
0173682170	1.00	233.96	0.00	233.96
0173682180	1.00	233.96	0.00	233.96
0173682190	1.00		0.00	233.96
0173682200	1.00		0.00	233.96
0173682210	1.00		0.00	
0173683020	1.00		0.00	
0173683030	1.00			
0173683040	1.00			
0173683050	1.00			
0173683060	1.00			
0173683070	1.00			
0173683080	1.00			
0173683090	1.00			
0173683100	1.00			
0173683110	1.00	233.96	0.00	233.96

Assessor's Parcel No.	Units	2015/16 Levy	Rounding Adj	Actual 2015/16 Levy
0173683120	1.00	233.96	0.00	233.96
0173683170	1.00	233.96	0.00	233.96
0173683180	1.00	233.96	0.00	233.96
0173683190	1.00	233.96	0.00	233.96
0173683200	1.00	233.96	0.00	233.96
0173683210	1.00	233.96	0.00	233.96
0173683220	1.00	233.96	0.00	233.96
0173683230	1.00	233.96	0.00	233.96
0173683240	1.00	233.96	0.00	233.96
0173683250	1.00	233.96	0.00	233.96
0173684010	0.00	0.00	0.00	0.00
0173684020	1.00	233.96	0.00	233.96
0173684030	1.00	233.96	0.00	233.96
0173684040	1.00	233.96	0.00	233.96
0173684050	1.00	233.96	0.00	233.96
0173684060	1.00	233.96	0.00	233.96
0173684070	1.00	233.96	0.00	233.96
0173684090	1.00	233.96	0.00	233.96
0173691010	1.00	233.96	0.00	233.96
0173691020	1.00	233.96	0.00	233.96
0173691030	1.00	233.96	0.00	233.96
0173691040	1.00	233.96	0.00	233.96
0173691050	1.00	233.96	0.00	233.96
0173691060	1.00	233.96	0.00	233.96
0173691070	1.00	233.96	0.00	233.96
0173691080	1.00	233.96	0.00	233.96
0173691090	1.00	233.96	0.00	233.96
0173691100	1.00	233.96	0.00	233.96
0173691110	1.00	233.96	0.00	233.96
0173691120	1.00	233.96	0.00	233.96
0173691130	1.00	233.96	0.00	233.96
0173691140	1.00	233.96	0.00	233.96
0173691150	1.00	233.96	0.00	233.96
0173691160	1.00	233.96	0.00	233.96
0173691170	1.00	233.96	- 0.00	233.96
0173691180	1.00	233.96	0.00	233.96
0173691190	1.00	233.96	0.00	233.96
0173691200	1.00		0.00	233.96
0173691210	1.00		0.00	233.96
0173691220	1.00		0.00	233.96
0173691230	1.00		0.00	233.96
0173701010	1.00		0.00	233.96
0173701020	1.00		0.00	233.96
0173701030	1.00		0.00	233.96
0173701040	1.00		0.00	233.96
0173701050	1.00		0.00	233.96
0173701060	1.00	233.96	0.00	233.96

Page 39 of 81

Assessor's Parcel No.	Units	2015/16 Levy	Rounding Adj	Actual 2015/16 Levy
0173701070	1.00	233.96	0.00	233.96
0173701080	1.00	233.96	0.00	233.96
0173701090	1.00	233.96	0.00	233.96
0173701100	1.00	233.96	0.00	233.96
0173701110	1.00	233.96	0.00	233.96
0173701120	1.00	233.96	0.00	233.96
0173701130	1.00	233.96	0.00	233.96
0173701140	1.00	233.96	0.00	233.96
0173701150	1.00	233.96	0.00	233.96
0173701160	1.00	233.96	0.00	233.96
0173701170	1.00	233.96	0.00	233.96
0173701180	1.00	233.96	0.00	
0173701190	1.00	233.96	0.00	233.96
0173701200	1.00	233.96	0.00	233.96
0173701210	1.00	233.96		233.96
0173701210	1.00		0.00	233.96
0173701220		233.96	0.00	233.96
0173701230	1.00	233.96	0.00	233.96
0173701240	1.00	233.96	0.00	233.96
	1.00	233.96	0.00	233.96
0173701260	1.00	233.96	0.00	233.96
0173701270	1.00	233.96	0.00	233.96
0173701280	1.00	233.96	0.00	233.96
0173701290	1.00	233.96	0.00	233.96
0173701300	1.00	233.96	0.00	233.96
0173701310	1.00	233.96	0.00	233.96
0173702010	1.00	233.96	0.00	233.96
0173702020	1.00	233.96	0.00	233.96
0173702030	1.00	233.96	0.00	233.96
0173702040	1.00	233.96	0.00	233.96
0173702050	1.00	233.96	0.00	233.96
0173702060	1.00		0.00	233.96
0173702070	1.00		0.00	233.96
0173702080	1.00	233.96	0.00	233.96
0173702090	1.00	233.96	0.00	233.96
0173702100	1.00	233.96	0.00	233.96
0173703010	1.00	233.96	0.00	233.96
0173703020	1.00	233.96	0.00	233.96
0173703030	1.00	233.96	0.00	233.96
0173703040	1.00	233.96	0.00	233.96
0173703050	1.00	233.96	0.00	233.96
0173703060	1.00	233.96	0.00	
0173703070	1.00	233.96	0.00	
0173703080	1.00	233.96	0.00	
0173703090	1.00	233.96	0.00	
0173703100	1.00			
0173703110	1.00			
0173703120	1.00	233.96	0.00	

Assessor's Parcel No.	Units	2015/16 Levy	Rounding Adj	Actual 2015/16 Levy
0173703130	1.00	233.96	0.00	233.96
0173703140	1.00	233.96	0.00	233.96
0173703150	1.00	233.96	0.00	233.96
0173711010	1.00	233.96	0.00	233.96
0173711020	1.00	233.96	0.00	233.96
0173711030	1.00	233.96	0.00	233.96
0173711040	1.00	233.96	0.00	233.96
0173711050	1.00	233.96	0.00	233.96
0173711060	1.00	233.96	0.00	233.96
0173711070	1.00	233.96	0.00	233.96
0173711080	1.00	233.96	0.00	233.96
0173711090	1.00	233.96	0.00	233.96
0173712010	1.00	233.96	0.00	233.96
0173712020	1.00	233.96	0.00	233.96
0173712030	1.00	233.96	0.00	233.96
0173712040	1.00	233.96	0.00	233.96
0173712050	1.00	233.96	0.00	233.96
0173712060	1.00	233.96	0.00	233.96
0173712070	1.00	233.96	0.00	233.96
0173712080	1.00	233.96	0.00	233.96
0173712090	1.00	233.96	0.00	233.96
0173712100	1.00	233.96	0.00	233.96
0173712110	1.00	233.96	0.00	233.96
0173712120	1.00	233.96	0.00	233.96
0173712130	1.00	233.96	0.00	233.96
0173712140	1.00	233.96	0.00	233.96
0173712150	1.00	233.96	0.00	233.96
0173712160	1.00	233.96	0.00	233.96
0173712170	1.00	233.96	0.00	233.96
0173712180	1.00	233.96	0.00	233.96
0173712190	1.00	233.96	0.00	233.96
0173712200	1.00	233.96	0.00	233.96
0173712210	1.00	233.96	0.00	233.96
0173712220	1.00	233.96	0.00	233.96
0173712230	1.00	233.96	0.00	233.96
0173712240	1.00	233.96	0.00	233.96
0173712250	1.00	233.96	0.00	233.96
0173712260	1.00	233.96	0.00	233.96
0173712270	1.00	233.96	0.00	233.96
0173713010	1.00	233.96	0.00	233.96
0173713020	1.00	233.96	0.00	233.96
0173713030	1.00	233.96	0.00	233.96
0173713040	1.00	233.96	0.00	233.96
0173713050	1.00	233.96	0.00	233.96
0173713060	1.00	233.96	0.00	233.96
0173713070	1.00	233.96	0.00	233.96
0173713080	1.00	233.96	0.00	233.96

Page 41 of 81

Assessor's Parcel No.	Units	2015/16 Levy	Rounding Adj	Actual 2015/16 Levy
0173713090	1.00	233.96	0.00	233.96
0173713100	1.00	233.96	0.00	233.96
017 3713110	1.00	233.96	0.00	233.96
0 1 7 3713120	1.00	233.96	0.00	233.96
0173713130	1.00	233.96	0.00	233.96
0173713140	1.00	233.96	0.00	233.96
0173713150	1.00	233.96	0.00	233.96
0173713160	1.00	233.96	0.00	233.96
0173721010	1.00	233.96	0.00	233.96
0173721020	1.00	233.96	0.00	233.96
0173721030	1.00	233.96	0.00	233.96
0173721040	1.00	233.96	0.00	233.96
0173721050	1.00	233.96	0.00	233.96
0173721060	1.00	233.96	0.00	233.96
0173721070	1.00	233.96	0.00	233.96
0173721080	1.00	233.96	0.00	233.96
0173721090	1.00	233.96	0.00	233.96
0173721100	1.00	233.96	0.00	233.96 .
0173721110	1.00	233.96	0.00	233.96
0173721120	1.00	233.96	0.00	233.96
0173721130	1.00	233.96	0.00	233.96
0173721140	1.00	233.96	0.00	233.96
0173721150	1.00	233.96	0.00	233.96
0173721160	1.00	233.96	0.00	233.96
0173721170	1.00	233.96	0.00	233.96
0173721180	1.00	233.96	0.00	233.96
0173721190	1.00	233.96	0.00	233.96
0173721200	1.00	233.96	0.00	233.96
0173721210	1.00		0.00	233.96
0173721220	1.00	233.96	0.00	233.96
0173721230	1.00			233.96
0173721240	1.00	233.96	0.00	233.96
0173722050	1.00			233.96
0173722060	1.00	233.96	0.00	233.96
0173722070	1.00	233.96	0.00	233.96
0173722080	1.00	233.96	0.00	
0173722090	1.00	233.96	0.00	
0173722100	1.00	233.96	0.00	
0173722110	1.00		0.00	233.96
0173722120	1.00	233.96	0.00	233.96
0173722130	1.00	233.96	0.00	233.96
0173722140	1.00	233.96	0.00	233.96
0173722150	1.00	233.96	0.00	233.96
0173722160	1.0		0.00	
0173722170	1.00	0 233.90	0.00	
0173781010	1.0		0.00	
0173781020	1.0	0 233.9	0.0	233.96

Assessor's Parcel No.	Units	2015/16 Levy	Rounding Adj	Actual 2015/16 Levy
0173781030	1.00	233.96	0.00	233.96
0173781040	1.00	233.96	0.00	233.96
0173781050	1.00	233.96	0.00	233.96
0173781060	1.00	233.96	0.00	233.96
0173781070	1.00	233.96	0.00	233.96
0173781080	1.00	233.96	0.00	233.96
0173781090	1.00	233.96	0.00	233.96
0173781100	1.00	233.96	0.00	233.96
0173781110	1.00	233.96	0.00	233.96
0173781120	1.00	233.96	0.00	233.96
0173781130	1.00	233.96	0.00	233.96
0173781140	1.00	233.96	0.00	233.96
0173781150	1.00	233.96	0.00	233.96
0173781160	1.00	233.96	0.00	233.96
0173781170	1.00	233.96	0.00	233.96
0173781180	1.00	233.96	0.00	233.96
0173781190	1.00	233.96	0.00	233.96
0173781200	1.00	233.96	0.00	233.96
0173781210	1.00	233.96	0.00	233.96
0173781220	1.00	233.96	0.00	233.96
0173781230	1.00	233.96	0.00	233.96
0173781240	1.00	233.96	0.00	233.96
0173781250	1.00	233.96	0.00	233.96
0173781260	1.00	233.96	0.00	233.96
0173781270	1.00	233.96	0.00	233.96
0173781280	1.00	233.96	0.00	233.96
0173781290	1.00	233.96	0.00	233.96
0173781300	1.00	233.96	0.00	233.96
0173781310	1.00	233.96	0.00	233.96
0173781320	1.00	233.96	0.00	233.96
0173781330	1.00	233.96	0.00	233.96
0173781340	1.00	233.96	0.00	233.96
0173782010	1.00	233.96	0.00	233.96
0173782020	1.00	233,96	0.00	233.96
0173782030	1.00	233.96	0.00	233.96
0173782040	1.00	233.96	0.00	233.96
0173782050	1.00	233.96	0.00	233.96
0173782060	1.00	233.96	0.00	233.96
0173782070	1.00	233.96	0.00	233.96
0173782080	1.00	233.96	0.00	233.96
0173782090	1.00	233.96	0.00	233.96
0173782100	1.00	233.96	0.00	233.96
0173782110	1.00	233.96	0.00	233.96
0173782120	1.00	233.96	0.00	233.96
0173782130	1.00	233.96	0.00	233.96
0173782140	1.00		0.00	233.96
0173782150	1.00	233.96	0.00	233.96

Page 43 of 81

Assessor's Parcel No.	Units	2015/16 Levy	Rounding Adj	Actual 2015/16 Levy
0173782160	1.00	233.96	0.00	233.96
0173782170	1.00	233.96	0.00	233.96
0173782180	1.00	233.96	0.00	233.96
0173782190	1.00	233.96	0.00	233.96
0173782200	1.00	233.96	0.00	233.96
0173782210	1.00	233.96	0.00	233.96
0173782220	1.00	233.96	0.00	233.96
0173782230	1.00	233.96	0.00	233.96
0173782240	1.00	233.96	0.00	233.96
0173790010	1.00	233.96	0.00	233.96
0173790020	1.00	233.96	0.00	233.96
0173790030	1.00	233.96	0.00	233.96
0173790040	1.00	233.96	0.00	233.96
0173790050	1.00	233.96	0.00	233.96
0173790060	1.00	233.96	0.00	233.96
0173790070	1.00	233.96	0.00	233.96
0173790080	1.00	233.96	0.00	233.96
0173790090	1.00	233.96	0.00	233.96
0173790100	1.00	233.96	0.00	233.96
0173790110	1.00	233.96	0.00	233.96
0173790120	1.00	233.96	0.00	233.96
0173790130	1.00	233.96	0.00	233.96
0173790140	1.00	233.96	0.00	233.96
0173790150	1.00	233.96	0.00	233.96
0173790160	1.00	233.96	0.00	233.96
0173790170	1.00	233.96	0.00	233.96
0173790180	1.00	233.96	0.00	233.96
0173790190	1.00	233.96	0.00	233.96
0173790200	1.00	233.96	0.00	233.96
0173790210	1.00	233.96	0.00	233.96
0173790220	1.00	233.96	0.00	233.96
0173790230	1.00		0.00	233.96
0173790240	1.00		0.00	233.96
0173790250	1.00		0.00	233.96
0173790260	1.00		0.00	233.96
0173790270	1.00	233.96	0.00	233.96
0173790280	1.00	233.96	0.00	233.96
0173790290	1.00	233.96		233.96
0173790300	1.00	233.96	0.00	233.96
0173790310	1.00	233.96	0.00	233.96
0173790320	1.00	233.96	0.00	
0173790330	1.00	233.96	0.00	
0173790340	1.00	233.96	0.00	
0173790350	1.00	233.96	0.00	
0173790360	1.00	233.96	0.00	
0173790370	1.00	233.96	0.00	233.96
0173790380	1.00	233.96	0.00	233.96

ssessor's Parcel No.	Units _	2015/16 Levy	Rounding Adj	Actual 2015/16 Levy
0173790390	1.00	233.96	0.00	233.96
0173790400	1.00	233.96	0.00	233.96
0173790410	1.00	233.96	0.00	233.96
0173790420	_1.00	233.96	0.00	233.96
0173790430	1.00	233.96	0.00	233.96
0173790440	1.00	233.96	0.00	233.96
0173790450	1.00	233.96	0.00	233.96
0173801010	1.00	233.96	0.00	233.96
0173801020	1.00	233.96	0.00	233.96
0173801030	1.00	233.96	0.00	233.96
0173801040	1.00	233.96	0.00	233.96
0173801050	1.00	233.96	0.00	233.96
0173801060	1.00	233.96	0.00	233.96
0173801070	1.00	233.96	0.00	233.96
0173801080	1.00	233.96	0.00	233.96
0173801090	1.00	233.96	0.00	233.96
0173801100	1.00	233.96	0.00	233.96
0173801110	1.00	233.96	0.00	233.96
0173801120	1.00	233.96	0.00	233.96
0173801130	1.00	233.96	0.00	233.96
0173801140	1.00	233.96	0.00	233.96
0173801150	1.00	233.96	0.00	233.96
0173801160	1.00	233.96	0.00	233.96
0173801170	1.00	233.96	0.00	233.96
0173801180	1.00	233.96	0.00	233.96
0173801190	1.00	233.96	0.00	233.96
0173801200	1.00	233.96	0.00	233.96
0173801210	1.00	233.96	0.00	233.96
0173801220	1.00	233.96	0.00	233.96
0173802010	1.00	233.96	0.00	233.96
0173802020	1.00	233.96	0.00	233.96
0173802030	1.00	233.96	0.00	233.96
0173802040	1.00	233.96	0.00	233.96
0173802050	1.00	233.96	0.00	233.96
0173802060	1.00	233.96	0.00	233.96
0173802070	1.00	233.96	0.00	233.96
0173802080	1.00	233.96	0.00	233.96
0173802090	1.00	233.96	0.00	233.96
0173802100	1.00	233.96	0.00	233.96
0173802110	1.00	233.96	0.00	233.96
0173802110	1.00	233.96	0.00	233.96
0173803010	1.00	233.96	0.00	233.96
0173803020	1.00	233.96		233.96
0173803030	1.00			233.96
0173803040	1.00			233.96
0173803050	1.00			233.96
0173803060	1.00			233.96

Assessor's Parcel No.	Units	2015/16 Levy	Rounding Adj	Actual 2015/16 Levy
0173803070	1.00	233.96	0.00	233.96
0173803080	1.00	233.96	0.00	233.96
0173803090	1.00	233.96	0.00	233.96
0173803100	1.00	233.96	0.00	233.96
0173803110	1.00	233.96	0.00	233.96
0173803120	1.00	233.96	0.00	233.96
0173803130	1.00	233.96	0.00	233.96
0173803140	1.00	233.96	0.00	233.96
0173803150	1.00	233.96	0.00	233.96
0173803160	1.00	233.96	0.00	233.96
0173803170	1.00	233.96	0.00	233.96
0173803180	1.00	233.96	0.00	233.96
0173803190	1.00	233.96	0.00	233.96
0173803200	1.00	233.96	0.00	233.96
0173803210	1.00	233.96	0.00	233.96
0173803220	1.00	233.96	0.00	233.96
0173803230	1.00	233.96	0.00	233.96
0173803240	1.00	233.96	0.00	233.96
0173804010	1.00	233.96	0.00	233.96
0173804020	1.00	233.96	0.00	233.96
0173804030	1.00	233.96	0.00	233.96
0173804040	1.00	233.96	0.00	233.96
0173804050	1.00	233.96	0.00	233.96
0173804060	1.00	233.96	0.00	233.96
0173804070	1.00	233.96	0.00	233.96
0173804080	1.00	233.96	0.00	233.96
0173804090	1.00	233.96	0.00	233.96
0173804100	1.00	233.96	0.00	233.96
0173804110	1.00		0.00	233.96
0173804120	1.00		0.00	233.96
0173804130	1.00		0.00	233.96
0173804140	1.00		0.00	233.96
0173804150	1.00		0.00	
0173804160	1.00			
0173804170	1.00			
0173804180	1.00			
0173804190	1.00			
0173804200	1.00			
0173804210	1.00			
0173805010	1.00			
0173805020	1.00			
0173805030	1.00			
0173805040	1.00			
0173805050	1.00			
0173805060	1.00			
0173805070	1.0			
0173805080	1.0			
0173003000	1.0	U 200.8	0.00	233.90

Assessor's Parcel No.	Units	2015/16 Levy	Rounding Adj	Actual 2015/16 Levy
0173805090	1.00	233.96	0.00	233.96
0173805100	1.00	233.96	0.00	233.96
0173805110	1.00	233.96	0.00	233.96
0173805120	1.00	233.96	0.00	233.96
0173805130	1.00	233.96	0.00	233.96
0173811010	1.00	233.96	0.00	233.96
0173811020	1.00	233.96	0.00	233.96
0173811030	1.50	350.94	0.00	350.94
0173811040	1.00	233.96	0.00	233.96
0173811050	1.00	233.96	0.00	233.96
0173811060	1.00	233.96	0.00	233.96
0173811070	1.00	233.96	0.00	233.96
0173811080	1.00	233.96	0.00	233.96
0173811090	1.00	233.96	0.00	233.96
0173811100	1.00	233.96	0.00	233.96
0173811110	1.00	233.96	0.00	233.96
0173811120	1.00	233.96	0.00	233.96
0173812010	1.00	233.96	0.00	233.96
0173812020	1.00	233.96	0.00	233.96
0173812030	1.00	233.96	0.00	233.96
0173812040	1.00	233.96	0.00	233.96
0173812050	1.00	233.96	0.00	233.96
0173812060	1.00	233.96	0.00	233.96
0173812070	1.00	233.96	0.00	233.96
0173812080	1.00	233.96	0.00	233.96
0173812090	1.00	233.96	0.00	233.96
0173812100	1.00	233.96	0.00	233.96
0173812110	1.00	233.96	0.00	233.96
0173812120	1.00	233.96	0.00	233.96
0173812130	1.00	233.96	0.00	233.96
0173812140	1.00	233.96	0.00	233.96
0173812150	1.00	233.96	0.00	233.96
0173812160	1.00	233.96	0.00	233.96
0173812170	1.00	233.96	0.00	233.96
0173812180	1.00	233.96	0.00	233.96
Total	1,304.20	\$305,130.64	(\$0.08)	\$305,130.56

City of Suisun City Marina Village Improvement District Fiscal Year 2015/16 Assessment Roll

Assessor's Parcel No.	Location	Units	2015/16 Levy
0032303010	InletMain	1.0000	\$1,199.92
0032303030	Inlet	0.9398	1,127.68
0032303040	inlet	0.9398	1,127.68
0032303050	Inlet	0.9398	1,127.68
0032303060	Inlet	0.9398	1,127.68
0032303070	Inlet	0.9398	1,127.68
0032303080	InletMain	1.0000	1,199.92
0032303090	In ietMa in	1.0000	1,199.92
0032303100	InletMain	1.0000	1,199.92
0032303110	Inlet	0.9398	1,127.68
0032303120	Inlet	0.9398	1,127.68
0032303130	Inlet	0.9398	1,127.68
0032303140	Inlet	0.9398	1,127.68
0032303150	Inlet	0.9398	1,127.68
0032303160	InletMain	1.0000	1,199.92
0032303170	InletMain	1.0000	1,199.92
0032303180	InletMain	1.0000	1,199.92
0032303190	Inlet	0.9398	1,127.68
0032303200	Inlet	0.9398	1,127.68
0032303210	Inlet	0.9398	1,127.68
0032303220	Inlet	0.9398	1,127.68
0032303230	Inlet	0.9398	1,127.68
0032303240	InletMain	1.0000	1,199.92
0032303250	InletMain	1.0000	1,199.92
0032303260	InletMain	1.0000	1,199.92
0032303270	Inlet	0.9398	1,127.68
0032303280	Inlet	0.9398	1,127.68
0032303290	Inlet	0.9398	1,127.68
0032303300	Inlet	0.9398	1,127.68
0032303310	Inlet	0.9398	1,127.68
0032303320	InletMain	1.0000	1,199.92
0032303330	InletMain	1.0000	1,199.92
0032303340	InletMain	1.0000	1,199.92
0032303350	inlet	0.9398	1,127.68
0032303360	Inlet	0.9398	1,127.68
0032303370	InletMain	1.0000	1,199.92
0032331010	Inlet	0.9398	
0032331020	Inlet	0.9398	,
0032331030	Inlet	0.9398	• • • •
0032331040	InletMain	1.0000	•
0032331050	InletMain	1.0000	,
0032331060	Commercial	3.9072	,
Total		43.4022	

Assessor's Parcel No.	Units 2	015/16 Levy
0174231010	1.00	\$75.00
0174231020	1.00	75.00
0174231030	1.00	75.00
0174231040	1.00	75.00
0174231050	1.00	75.00
0174231060	1.00	75.00
0174231070	1.00	75.00
0174231080	1.00	75.00
0174231090	1.00	75.00
0174231100	1.00	75.00
0174231110	1.00	75.00
0174231120	1.00	75.00
0174231130	1.00	75.00
0174231140	1.00	75.00
0174231150	1.00	75.00
0174231160	1.00	75.00
0174231170	1.00	75.00
0174231180	1.00	75.00
0174231190	1.00	75.00
0174231200	1.00	75.00
0174231210	1.00	75.00 75.00
0174231210	1.00	75.00
0174231230	1.00	75.00
0174231240	1.00	75.00 75.00
0174231250	1.00	75.00 ⁻
	1.00	75.00 75.00
0174231260	1.00	75.00 75.00
0174231270	1.00	
0174231280 0174232010	1.00	75.00 75.00
	1.00	75.00 75.00
0174232020		
0174232030	1.00	75.00
0174232040	1.00	75.00
0174232050	1.00	75.00
0174232060	1.00	75.00
0174232070	1.00	75.00
0174232080	1.00	75.00
0174232090	1.00	75.00
0174232100	1.00	75.00
0174232110	1.00	75.00
0174232120	1.00	75.00
0174232130	1.00	75.00
0174232140	1.00	75.00
0174232150	1.00	75.00
0174232160	1.00	75.00
0174232170	1.00	75.00
0174232180	1.00	75.00
0174232190	1.00	75.00

Page 49 of 81

Assessor's Parcel No.	Units 20	15/16 Levy
0174233010	1.00	75.00
0174233020	1.00	75.00
0174233030	1.00	75.00
0174233040	1.00	75.00
0174233050	1.00	75.00
0174233060	1.00	75.00
0174233070	1.00	75.00
0174233080	1.00	75.00
0174233090	1.00	75.00
0174233100	1.00	75.00
0174233110	1.00	75.00
0174233120	1.00	75.00
0174233130	1.00	75.00
0174233140	1.00	75.00
0174233150	1.00	75.00
0174233160	1.00	75.00
0174233170	1.00	75.00
0174233180	1.00	75.00
0174233190	1.00	75.00
0174234010	1.00	75.00
0174234020	1.00	75.00
0174234030	1.00	75.00
0174234040	1.00	75.00
0174234050	1.00	75.00
0174234060	1.00	75.00
0174234070	1.00	75.00
0174234080	1.00	75.00
0174234090	1.00	75.00
0174234100	1.00	75.00
0174234110	1.00	75.00
0174234120	1.00	75.00
0174234130	1.00	75.00
0174234140	1.00	75.00
0174234150	1.00	75.00
0174234160	1.00	75.00
0174234170	1.00	75.00
0174234180	1.00	75.00
0174234190	1.00	75.00
0174234200	1.00	75.00
0174234210	1.00	75.00
0174234220	1.00	75.00
0174234230	1.00	75.00
0174234240	1.00	75.00
0174234250	1.00	75.00
0174234260	1.00	75.00
0174234270	1.00	75.00
0174234280	1.00	75.00

Assessor's Parcei No.	Units 20	15/16 Levy
0174234290	1.00	75.00
0174241010	1.00	75.00
0174241020	1.00	75.00
0174241030	1.00	75.00
0174241040	1.00	75.00
0174241050	1.00	75.00
0174241060	1.00	75.00
0174241070	1.00	75.00
0174241080	1.00	75.00
0174241090	1.00	75.00
0174241100	1.00	75.00
0174241110	1.00	75.00
0174242010	1.00	75.00
0174242020	1.00	75.00
0174242030	1.00	75.00
0174242040	1.00	75.00
0174242050	1.00	75.00
0174242060	1.00	75.00
0174242070	1.00	75.00
0174242080	1.00	75.00
0174242090	1.00	75.00
0174242100	1.00	75.00
0174242110	1.00	75.00
0174242120	1.00	75.00
0174242130	1.00	75.00
0174242140	1.00	75.00
0174243010	1.00	75.00
0174243020	1.00	75.00
0174243030	1.00	75.00
0174243040	1.00	75.00
0174243050	1.00	75.00
0174243060	1.00	75.00
0174243070	1.00	75.00
0174243080	1.00	75.00
0174243090	1.00	75.00
0174243100	1.00	75.00
0174243110	1.00	75.00
0174243120	1.00	75.00
0174243130	1.00	75.00
0174243140	1.00	75.00
0174243150	1.00	75.00
0174243160	1.00	75.00
0174243170	1.00	75.00
0174243180	1.00	75.00
0174243190	1.00	75.00
0174243200	1.00	75.00
0174244010	1.00	75.00

Page 51 of 81

Assessor's Parcel No.	Units 201	5/16 Levy
0174244020	1.00	75.00
0174244030	1.00	75.00
0174244040	1.00	75.00
0174244050	1.00	75.00
0174244060	1.00	75.00
0174244070	1.00	75.00
0174244080	1.00	75.00
0174244090	1.00	75.00
0174244100	1.00	75.00
0174244110	1.00	75.00
0174244120	1.00	75.00
0174245010	1.00	75.00
0174245020	1.00	75.00
0174245030	1.00	75.00
0174245040	1.00	75.00
0174245050	1.00	75.00
0174245060	1.00	75.00 75.00
0174245070	1.00	75.00
0174245080	1.00	75.00 75.00
0174245090	1.00	75.00 75.00
0174245100	1.00	75.00 75.00
0174245110	1.00	75.00 75.00
0174245110	1.00	75.00 75.00
0174245120	1.00	75.00 75.00
0174245140	1.00	75.00 75.00
	1.00	75.00 75.00
0174245150 0174245160	1.00	75.00 75.00
0174245170		75.00 75.00
• • • • • • • • • • • • • • • • • • • •	1.00	75.00 75.00
0174245180	1.00	75.00 75.00
0174245190	1.00	75.00 75.00
0174245200	1.00	
0174245210	1.00	75.00
0174245220	1.00	75.00 75.00
0174246010	1.00	
0174246020	1.00	75.00
0174246030	1.00	75.00
0174246040	1.00	75.00
0174246050	1.00	75.00
0174246060	1.00	75.00
0174251010	1.00	75.00
0174251020	1.00	75.00
0174251030	1.00	75.00
0174252010	1.00	75.00
0174252020	1.00	75.00
0174252030	1.00	75.00
0174253010	1.00	75.00
0174253020	1.00	75.00

Assessor's Parcel No.	Units	2015/16 Levy
0174254010	1.00	75.00
0174254020	1.00	75.00
0174254030	1.00	75.00
0174254040	1.00	75.00
0174254050	1.00	75.00
0174254060	1.00	75.00
0174254070	1.00	75.00
0174254080	1.00	75.00
0174254090	1.00	75.00
0174254100	1.00	75.00
0174254110	1.00	75.00
0174254120	1.00	75.00
0174254130	1.00	75.00
0174254140	1.00	75.00
0174254150	1.00	75.00
0174254160	1.00	75.00
0174254170	1.00	75.00
0174254180	1.00	75.00
0174254190	1.00	75.00
0174254200	1.00	75.00
0174254210	1.00	75.00
0174254220	1.00	75.00
0174254230	1.00	75.00
0174254240	1.00	75.00
0174254250	1.00	75.00
0174254260	1.00	75.00
0174254270	1.00	75.00
0174254280	1.00	75.00
0174255010	1.00	75.00
0174255020	1.00	75.00
0174255030	1.00	75.00
0174255040	1.00	75.00
0174255050	1.00	75.00
0174255060	1.00	75.00
0174255070	1.00	75.00
0174255080	1.00	75.00
0174255090	1.00	75.00
0174255100	1.00	75.00
0174255110	1.00	75.00
0174255120	1.00	75.00
0174255130	1.00	75.00
0174255140	1.00	75.00
0174255150	1.00	75.00
0174255160	1.00	75.00
0174281010	1.00	75.00
0174281020	1.00	75.00
0174281030	1.00	75.00

Page 53 of 81

Assessor's Parcel No.	Units 201	5/16 Levy
0174281040	1.00	75.00
0174281050	1.00	75.00
0174281060	1.00	75.00
0174281070	1.00	75.00
0174281080	1.00	75.00
0174281090	1.00	75.00
0174281100	1.00	75.00
0174281110	1.00	75.00
0174281120	1.00	75.00
0174282010	1.00	75.00
0174282020	1.00	75.00
0174282030	1.00	75.00
0174282040	1.00	75.00
0174282050	1.00	75.00
0174282060	1.00	75.00
0174282070	1.00	75.00
	1.00	75.00 75.00
0174282080	1.00	75.00 75.00
0174282090		
0174282100	1.00	75.00
0174282110	1.00	75.00
0174282120	1.00	75.00
0174282130	1.00	75.00
0174282140	1.00	75.00
0174282150	1.00	75.00
0174282160	1.00	75.00
0174282170	1.00	75.00
0174282180	1.00	75.00
0174282190	1.00	75.00
0174282200	1.00	75.00
0174282210	1.00	75.00
0174282220	1.00	75.00
0174282230	1.00	75.00
0174282240	1.00	75.00
0174282250	1.00	75.00
0174282260	1.00	75.00
0174282270	1.00	75.00
0174282280	1.00	75.00
0174282290	1.00	75.00
0174282300	1.00	75.00
0174283010	1.00	75.00
0174283020	1.00	75.00
0174284010	1.00	75.00
0174284020	1.00	75.00
0174284030	1.00	75.00
0174284040	1.00	75.00
0174284050	1.00	75.00
0174291010	1.00	75.00
0174231010	1.00	, 0.00

Assessor's Parcel No.	Units	2015/16 Levy
0174291020	1.00	75.00
0174291030	1.00	75.00
0174291040	1.00	75.00
0174291050	1.00	75.00
0174291060	1.00	75.00
0174291070	1.00	75.00
0174291080	1.00	75.00
0174291090	1.00	75.00
0174291100	1.00	75.00
0174291110	1.00	75.00
0174291120	1.00	75.00
0174291130	1.00	75.00
0174291140	1.00	75.00 75.00
0174291150	1.00	75.00 75.00
0174291160	1.00	75.00 75.00
0174291170		75.00 75.00
0174291170	1.00	
0174291180	1.00	75.00
***************************************	1.00	75.00
0174292010	1.00	75.00
0174292020	1.00	75.00
0174292030	1.00	75.00
0174292040	1.00	75.00
0174292050	1.00	75.00
0174292060	1.00	75.00
0174292070	1.00	75.00
0174292080	1.00	75.00
0174292090	1.00	75.00
0174292100	1.00	75.00
0174292110	1.00	75.00
0174292120	1.00	75.00
0174292130	1.00	75.00
0174292140	1.00	75.00
0174292150	1.00	75.00
0174292160	1.00	75.00
0174292170	1.00	75.00
0174292180	1.00	75.00
0174292190	1.00	75.00
0174292200	1.00	75.00
0174292210	1.00	75.00
0174292220	1.00	75.00
0174292230	1.00	75.00
0174292240	1.00	75.00
0174292250	1.00	75.00
0174292260	1.00	75.00
0174292270	1.00	75.00
0174292280	1.00	75.00
0174292290	1.00	75.00
- · · · · · · · · · · · · · · · · · · ·	1.00	, 0.00

Page 55 of 81

Assessor's Parcel No.	Units 201	5/16 Levy
0174292300	1.00	75.00
0174293010	1.00	75.00
0174293020	1.00	75.00
0174293030	1.00	75.00
0174293040	1.00	75.00
0174294010	1.00	75.00
0174295010	1.00	75.00
0174295020	1.00	75.00
0174295030	1.00	75.00
0174295040	1.00	75.00
0174295050	1.00	75.00
0174295060	1.00	75.00
0174295070	1.00	75.00
0174295080	1.00	75.00
0174301010	1.00	75.00
0174301020	1.00	75.00
0174301030	1.00	75.00
0174302010	1.00	75.00
0174302020	1.00	75.00
0174302030	1.00	75.00
0174302040	1.00	75.00
0174302050	1.00	75.00
0174302060	1.00	75.00
0174302070	1.00	75.00
0174302080	1.00	75.00
0174302090	1.00	75.00
0174302100	1.00	75.00
0174303010	1.00	75.00
0174303010	1.00	75.00
0174303020	1.00	75.00
0174303040	1.00	75.00
0174303050	1.00	75.00
0174303060	1.00	75.00
0174303070	1.00	75.00
0174303070	1.00	75.00
0174303090	1.00	75.00
0174303100	1.00	75.00
0174303110	1.00	75.00
0174303110	1.00	75.00
0174303130	1.00	75.00 75.00
0174303140	1.00	75.00
0174303140	1.00	75.00 75.00
0174303160	1.00	75.00 75.00
0174303170	1.00	75.00 75.00
0174303170	1.00	75.00 75.00
0174303180	1.00	75.00 75.00
		75.00 75.00
0174303200	1.00	15.00

Assessor's Parcel No.	Units 2	015/16 Levy
0174303210	1.00	75.00
0174303220	1.00	75.00
0174303230	1.00	75.00
0174303240	1.00	75.00
0174303250	1.00	75.00
0174303260	1.00	75.00
0174304010	1.00	75.00
0174304020	1.00	75.00
0174304030	1.00	75.00
0174304040	1.00	75.00
0174304050	1.00	75.00
0174304060	1.00	75.00
0174304070	1.00	75.00
0174304080	1.00	75.00
0174304090	1.00	75.00
0174304100	1.00	75.00
0174304110	1.00	75.00
0174304120	1.00	75.00
0174304130	1.00	75.00
0174304140	1.00	75.00
0174304150	1.00	75.00
0174304160	1.00	75.00
0174304170	1.00	75.00
0174304180	1.00	75.00
0174304190	1.00	75.00
0174304200	1.00	75.00
0174304210	1.00	75.00
0174305010	1.00	75.00
0174305020	1.00	75.00
0174305030	1.00	75.00
0174305040	1.00	75.00
0174305050	1.00	75.00
0174305060	1.00	75.00
0174305070	1.00	75.00
0174305080	1.00	75.00
0174305090	1.00	75.00
0174305100	1.00	75.00
0174305110	1.00	75.00
0174305120	1.00	75.00
0174305130	1.00	75.00
0174305140	1.00	75.00
0174305150	1.00	75.00
0174305160	1.00	75.00
0174305170	1.00	75.00
0174305180	1.00	75.00
0174305190	1.00	75.00
0174306010	1.00	75.00

Page 57 of 81

Assessor's Parcel No.	Units 20°	15/16 Levy
0174306020	1.00	75.00
0174306030	1.00	75.00
0174311010	1.00	75.00
0174311020	1.00	75.00
0174311030	1.00	75.00
0174311040	1.00	75.00
0174311050	1.00	75.00
0174311060	1.00	75.00
0174311070	1.00	75.00
0174311080	1.00	75.00
0174311090	1.00	75.00
0174311100	1.00	75.00
0174311110	1.00	75.00
0174311120	1.00	75.00
0174312010	1.00	75.00
0174312020	1.00	75.00
0174312030	1.00	75.00
0174312040	1.00	75.00
0174312050	1.00	75.00
0174312060	1.00	75.00
0174312070	1.00	75.00
0174312080	1.00	75.00
0174312090	1.00	75.00
0174312100	1.00	75.00
0174312110	1.00	75.00
0174312120	1.00	75.00
0174312130	1.00	75.00
0174312140	1.00	75.00
0174312150	1.00	75.00
0174312160	1.00	75.00
0174312170	1.00	75.00
0174312180	1.00	75.00
0174312190	1.00	75.00
0174312200	1.00	75.00
0174312210	1.00	75.00
0174312220	1.00	75.00
0174312230	1.00	75.00
0174312240	1.00	75.00
0174312250	1.00	75.00
0174313010	1.00	75.00
0174313020	1.00	75.00
0174313030	1.00	75.00
0174313040	1.00	75.00
0174313050	1.00	75.00
0174313060	1.00	75.00
0174313070	1.00	75.00
0174313080	1.00	75.00

Assessor's Parcel No.	Units	2015/16 Levy
0174313090	1.00	75.00
0174313100	1.00	75.00
0174313110	1.00	75.00
0174313120	1.00	75.00
0174314010	1.00	75.00
0174314020	1.00	75.00
0174314030	1.00	75.00
0174314040	1.00	75.00
0174314050	1.00	75.00
0174314060	1.00	75.00
0174314070	1.00	75.00
0174314080	1.00	75.00
0174314090	1.00	75.00
0174314100	1.00	75.00
0174314110	1.00	75.00
0174314120	1.00	75.00
Total	486.00	\$36,450.00

Assessor's Parcel No.	Units	2015/16 Levy	Rounding Adj	Actual 2015/16 Levy
0174120090	0.00	\$0.00	\$0.00	\$0.00
0174120230	0.00	0.00	0.00	0.00
0174120240	0.00	0.00	0.00	0.00
0174160300	0.00	0.00	0.00	0.00
0174361010	1.00	321.22	0.00	321.22
0174361020	1.00	321.22	0.00	321.22
0174361030	1.00	321.22	0.00	321.22
0174361040	1.00	321.22	0.00	321,22
0174361050	1.00	321.22	0.00	321.22
0174361060	1.00	321.22	0.00	321.22
0174361070	1.00	321.22	0.00	321.22
0174361080	1.00	321.22	0.00	321.22
0174361090	1.00	321.22	0.00	321.22
0174361100	1.00	321.22	0.00	321.22
0174361110	1.00	321.22	0.00	321.22
0174361120	1.00	321.22	0.00	321.22
0174361130	1.00	321.22	0.00	321.22
0174361140	1.00	321.22	0.00	321.22
0174361150	0.00	0.00	0.00	0.00
0174361160	0.00	0.00	0.00	0.00
0174361170	1.00	321.22	0.00	321.22
0174361180	1.00	321.22	0.00	321.22
0174361190	1.00	321.22	0.00	321.22
0174361200	1.00	321.22	0.00	321.22
0174361210	1.00	321.22	0.00	321.22
0174361220	1.00	321.22	0.00	321.22
0174361230	1.00	321.22	0.00	321.22
0174361240	1.00	321.22	0.00	321.22
0174361250	1.00	321.22		321.22
0174361260	1.00	321.22		321.22
0174361270	1.00	321.22		321.22
0174361280	1.00	321.22		321.22
0174361290	1.00	321.22		321.22
0174361300	1.00	321.22		321.22
0174361310	1.00	321.22		321.22
0174361320	1.00	321.22		
0174361330	1.00	321.22		
0174361340	1.00	321.22		
0174361350	1.00	321.22		
0174361360	1.00	321.22		
0174361370	1.00	321.22		
0174361380	1.00	321.22		
0174361390	1.00	321.2		
0174362010	1.00	321.2		
0174362020	1.00	321.2		
0174362030	1.00	321.2		
0174362040	1.00	321.2		
0177002070	1.00	JZ 1.Z	2 0.00	321.22

Assessor's Parcel No.	Units	2015/16 Levy	Rounding Adj	Actual 2015/16 Levy
0174362050	1.00	321.22	0.00	321.22
0174362060	1.00	321.22	0.00	321.22
0174362070	1.00	321.22	0.00	321.22
0174362080	1.00	321.22	0.00	321.22
0174362090	1.00	321.22	0.00	321.22
0174362100	1.00	321.22	0.00	321.22
0174362110	1.00	321.22	0.00	321.22
0174362120	1.00	321.22	0.00	321.22
0174362130	1.00	321.22	0.00	321.22
0174362140	1.00	321.22	0.00	321.22
0174362150	1.00	321.22	0.00	321.22
0174362160	1.00	321.22	0.00	321.22
0174362170	1.00	321.22	0.00	321.22
0174362180	1.00	321.22	0.00	321.22
0174362190	1.00	321.22	0.00	321.22
0174362200	1.00	321.22	0.00	321.22
0174362210	1.00	321.22	0.00	321.22
0174362220	1.00	321.22	0.00	321.22
0174371010	0.00	0.00	0.00	0.00
0174371020	0.00	0.00	0.00	0.00
0174371020	0.00	0.00	0.00	0.00
0174371030	1.00	321.22	0.00	321.22
0174372010	1.00	321.22	0.00	321.22
0174372020	1.00	321.22	0.00	321.22
0174372040	1.00	321.22	0.00	321.22
		321.22	0.00	321.22
0174372050	1.00	321.22	0.00	321.22
0174372060	1.00 1.00	321.22	0.00	321.22
0174372070		321.22	0.00	321.22
0174372080	1.00		0.00	321.22
0174372090	1.00	321.22 321.22		321.22 321.22
0174372100	1.00		0.00	321.22 321.22
0174372110	1.00	321.22	0.00	•
0174372120	1.00	321.22	0.00	321.22 321.22
0174372130	1.00	321.22	0.00	
0174372140	1.00	321.22	0.00	321.22
0174372150	1.00	321.22	0.00	321.22
0174372160	1.00	321.22	0.00	321.22
0174372170	1.00	321.22	0.00	321.22
0174372180	1.00	321.22	0.00	321.22
0174373010	1.00	321.22	0.00	321.22
0174373020	1.00	321.22	0.00	321.22
0174373030	1.00	321.22	0.00	321.22
0174373040	1.00	321.22	0.00	321.22
0174373050	1.00	321.22	0.00	321.22
0174373060	1.00	321.22	0.00	321.22
0174373070	1.00	321.22	0.00	321.22
0174373080	1.00	321.22	0.00	321.22

Page 61 of 81

Assessor's Parcel No.	Units	2015/16 Levy	Rounding Adj	Actual 2015/16 Levy
0174373090	1.00	321.22	0.00	321.22
0174373100	1.00	321.22	0.00	321.22
0174373110	1.00	321.22	0.00	321.22
0174373120	1.00	321.22	0.00	321.22
0174373130	1.00	321.22	0.00	321.22
0174373140	1.00	321.22	0.00	321.22
0174374020	1.00	321.22	0.00	321.22
0174374030	1.00	321.22	0.00	321.22
0174374040	1.00	321.22	0.00	321.22
0174374050	1.00	321.22	0.00	321.22
0174374060	1.00	321.22	0.00	321,22
0174374070	1.00	321.22	0.00	321.22
0174374080	1.00	321.22	0.00	321.22
0174374090	1.00	321.22	0.00	321.22
0174374100	1.00	321.22	0.00	321.22
0174374110	1.00	321.22	0.00	321.22
0174374120	1.00	321.22	0.00	321.22
0174374130	1.00	321.22	0.00	321.22
0174374140	1.00	321.22	0.00	321.22
0174374150	1.00	321.22	0.00	321,22
0174374160	1.00	321.22	0.00	321.22
0174374170	1.00	321.22	0.00	321.22
0174374180	1.00	321.22	0.00	321.22
0174374190	1.00	321.22	0.00	321.22
0174374200	1.00	321.22	0.00	321.22
0174374210	1.00	321.22	0.00	321.22
0174374220	1.00	321.22	0.00	321.22
0174374230	1.00	321.22	0.00	321.22
0174381010	1.00	321.22	0.00	321.22
0174381020	1.00	321.22	0.00	321.22
0174381030	1.00	321.22	0.00	321.22
0174381040	1.00	321.22		
0174381050	1.00	321.22		
0174381060	1.00	321.22		
0174381070	1.00	321.22		
0174381080	1.00	321.22		
0174381090	1.00	321.22		
0174381100	1.00	321.22		
0174381110	1.00	321.22		
0174381120	1.00	321.22		
0174381130	1.00	321.22		
0174381140	1.00	321.22		
0174381150	1.00	321.22		
0174381160	1.00	321.22		
0174381170	1.00	321.22		
0174381180	1.00	321.2		
0174381190	1.00	321.2		
				· ·

Page 62 of 81

Assessor's Parcel No.	Units	2015/16 Levy	Rounding Adj	Actual 2015/16 Levy
0174381200	1.00	321.22	0.00	321.22
0174381210	1.00	321.22	0.00	321.22
0174381220	1.00	321.22	0.00	321.22
0174381230	1.00	321.22	0.00	321.22
0174381240	1.00	321.22	0.00	321.22
0174381250	0.00	0.00	0.00	0.00
0174382010	1.00	321.22	0.00	321.22
0174382020	1.00	321.22	0.00	321.22
0174382030	1.00	321.22	0.00	321.22
0174382040	1.00	321.22	0.00	321.22
0174382050	1.00	321.22	0.00	321.22
0174382060	1.00	321.22	0.00	321.22
0174382070	1.00	321:22	0.00	321.22
0174382080	1.00	321.22	0.00	321.22
0174382090	1.00	321.22	0.00	321.22
0174382100	1.00	321.22	0.00	321.22
0174382110	1.00	321.22	0.00	321.22
0174382120	1.00	321.22	0.00	321.22
0174382130	1.00	321.22	0.00	321.22
0174382140	1.00	321.22	0.00	321.22
0174382150	1.00	321.22	0.00	321.22
0174382160	1.00	321.22	0.00	321.22
0174391010	0.00	0.00	0.00	0.00
0174391020	1.00	321.22	0.00	321.22
0174391030	1.00	321.22	0.00	321.22
0174391040	1.00	321.22	0.00	321.22
0174391050	1.00	321.22	0.00	321.22
0174391060	1.00	321.22	0.00	321.22
0174391070	1.00	321.22	0.00	321.22
0174391080	1.00	321.22	0.00	321.22
0174391090	1.00	321.22	0.00	321.22
0174391100	1.00	321.22	0.00	321.22
0174391110	1.00	321.22	0.00	321.22
0174391110	1.00	321.22	0.00	321.22
0174392010	1.00	321.22	0.00	321.22
0174392020	1.00	321.22	0.00	321.22
0174392040	1.00	321.22	0.00	321.22
0174392040	1.00	321.22	0.00	321.22
0174392060	1.00	321.22	0.00	321.22
0174392000	1.00	321.22	0.00	321.22
0174392070	1.00	321.22	0.00	321.22
0174392080	1.00	321.22	0.00	321.22
0174392090	1.00	321.22	0.00	321.22
0174392100	1.00	321.22	0.00	321.22
0174392110	1.00	321.22	0.00	321.22
0174392120	1.00	321.22	0.00	321.22
		321.22 321.22	0.00	321.22
0174392140	1.00	321.22	0.00	321.22

Page 63 of 81

Assessor's Parcel No.	Units	2015/16 Levy	Rounding Adj	Actual 2015/16 Levy
0174392150	1.00	321.22	0.00	321.22
0174392160	1.00	321.22	0.00	321.22
0174392170	1.00	321.22	0.00	321.22
0174392180	1.00	321.22	0.00	321.22
0174393010	1.00	321.22	0.00	321.22
0174393020	1.00	321.22	0.00	321.22
0174393030	1.00	321.22	0.00	321.22
0174393040	1.00	321.22	0.00	321.22
0174393050	1.00	321.22	0.00	321.22
0174393060	1.00	321.22	0.00	321.22
0174393070	1.00	321.22	0.00	321.22
0174393080	1.00	321.22	0.00	321.22
0174393090	1.00	321.22	0.00	321.22
0174393100	1.00	321.22	0.00	321.22
0174393110	1.00	321.22	0.00	321.22
0174393120	1.00	321.22	0.00	321.22
0174393130	1.00	321.22	0.00	321.22
0174393140	1.00	321.22	0.00	321.22
0174393150	1.00	321.22	0.00	321.22
0174393160	1.00	321.22	0.00	321.22
0174393170	1.00	321.22	0.00	321.22
0174393180	1.00	321.22	0.00	321.22
0174393190	1.00	321.22	0.00	321.22
0174393200	1.00	321.22	0.00	321.22
0174393210	1.00	321.22	0.00	321.22
0174394010	1.00	321.22		321.22
0174394020	1.00	321.22		321.22
0174394030	1.00	321.22		321.22
0174394040	1.00	321.22		
0174394050	1.00	321.22		
0174394060	1.00	321.22		
0174394070	1.00	321.22		
0174394080	1.00	321.22		
0174394090	1.00	321.22	0.00	321.22
0174394100	1.00	321.22		
0174394110	1.00	321.22		
0174394120	1.00	321.2		
0174394130	1.00	321.2		321.22
0174394140	1.00	321.2		321.22
0174401010	1.00	321.2		
0174401020	1.00	321.2		
0174401030	1.00	321.2		
0174401040	1.00	321.2		
0174401050	1.00	321.2		
0174402010	1.00	321.2		
0174402020	1.00	321.2		
0174402030	1.00			
_				

Assessor's Parcel No.	Units	2015/16 Levy	Rounding Adj	Actual 2015/16 Levy	
0174402040	1.00	321.22	0.00	321.22	
0174402050	1.00	321.22	0.00	321.22	
0174402060	1.00	321.22	0.00	321.22	
0174402070	1.00	321.22	0.00	321.22	
0174402080	1.00	321.22	0.00	321.22	
0174402090	1.00	321.22	0.00	321.22	
0174402100	1.00	321.22	0.00	321.22	
0174402110	1.00	321.22	0.00	321.22	
0174402120	1.00	321.22	0.00	321.22	
0174402130	1.00	321.22	0.00	321.22	
0174402140	1.00	321.22	0.00	321.22	
0174402150	1.00	321.22	0.00	321.22	
0174402160	1.00	321.22	0.00	321.22	
0174402170	1.00	321.22	0.00	321.22	
0174402180	1.00	321.22	0.00	321.22	
0174402190	1.00	321.22	0.00	321.22	
0174402200	1.00	321.22	0.00	321.22	
0174402210	1.00	321.22	0.00	321.22	
0174402220	1.00	321.22	0.00	321.22	
0174402230	1.00	321.22	0.00	321.22	
0174402240	1.00	321.22	0.00	321.22	
0174402250	1.00		0.00		
0174402260	1.00	321.22	0.00	321.22	
		321.22		321.22	
0174402270	1.00	321.22	0.00	321.22	
0174403010	1.00	321.22	0.00	321.22	
0174403020	1.00	321.22	0.00	321.22	
0174403030	1.00	321.22	0.00	321.22	
0174403040	1.00	321.22	0.00	321.22	
0174403050	1.00	321.22	0.00	321.22	
0174403060	1.00	321.22	0.00	321.22	
0174403070	1.00	321.22	0.00	321.22	
0174403080	1.00	321.22	0.00	321.22	
0174403090	1.00	321.22	0.00	321.22	
0174403100	1.00	321.22	0.00	321.22	
0174403110	1.00	321.22	0.00	321.22	
0174403120	1.00	321.22	0.00	321.22	
0174403130	1.00	321.22	0.00	321.22	
0174403140	1.00	321.22	0.00	321.22	
0174404010	1.00	321.22	0.00	321.22	
0174404020	1.00	321.22	0.00	321.22	
0174404030	1.00	321.22	0.00	321.22	
0174404040	1.00	321.22	0.00	321.22	
0174404050	1.00	321.22	0.00	321.22	
0174404060	1.00	321.22	0.00	321.22	
0174404070	1.00	321.22	0.00	321.22	
0174404080	1.00	321.22	0.00	321.22	
0174404090	1.00	321.22	0.00	321.22	

Page 65 of 81

Assessor's Parcel No.	Units	2015/16 Levy	Rounding Adj	Actual 2015/16 Levy
0174404100	1.00	321.22	0.00	321.22
0174404110	1.00	321.22	0.00	321.22
0174404120	1.00	321.22	0.00	321.22
0174405010	1.00	321.22	0.00	321.22
0174405020	1.00	321.22	0.00	321.22
0174405030	1.00	321.22	0.00	321,22
0174405040	1.00	321.22	0.00	321.22
0174405050	1.00	321.22	0.00	321.22
0174405060	1.00	321.22	0.00	321.22
0174405070	1.00	321.22	0.00	321.22
0174405080	1.00	321.22	0.00	321.22
0174405090	1.00	321.22	0.00	321.22
0174405100	1.00	321.22	0.00	321.22
0174405110	1.00	321.22	0.00	321.22
0174405120	1.00	321.22	0.00	321.22
0174406010	1.00	321.22	0.00	321.22
0174406020	1.00	321.22	0.00	321.22
0174406030	1.00	321.22	0.00	321.22
0174406040	1.00	321.22	0.00	321.22
0174406050	1.00	321.22	0.00	321.22
0174406060	1.00	321.22	0.00	321.22
0174406070	1.00	321.22	0.00	321.22
0174406080	1.00	321.22	0.00	321.22
0174406090	1.00	321.22	0.00	321.22
0174431020	1.00	321.22	0.00	321.22
0174431030	1.00	321.22	0.00	321.22
0174431040	1.00	321.22	0.00	321.22
0174431050	1.00	321.22	0.00	321.22
0174431060	1.00	321.22	0.00	321,22
0174431070	1.00	321.22	0.00	321.22
0174431080	1.00	321.22	0.00	321.22
0174431090	1.00	321.22		321.22
0174431100	1.00	321.22		
0174431110	1.00	321.22		
0174431120	1.00	321.22		
0174431130	1.00	321.22		
0174432010	1.00	321.22		
0174432020	1.00	321.22		
0174432030	1.00	321.22		
0174432040	1.00	321.22		
0174432040	1.00	321.22		
0174432060	1.00	321.22		·
0174432070	1.00	321.22		
0174432070	1.00	321.2		
0174432080	1.00			
0174432100		321.2		
	1.00	321.2		
0174432110	1.00	321.2	2 0.00	0 321.22

Page 66 of 81

Assessor's Parcel No.	Units	2015/16 Levy	Rounding Adj	Actual 2015/16 Levy
0174432120	1.00	321.22	0.00	321.22
0174432130	1.00	321.22	0.00	321.22
0174432140	1.00	321.22	0.00	321.22
0174432150	1.00	321,22	0.00	321.22
0174432160	1.00	321.22	0.00	321,22
0174432170	1.00	321.22	0.00	321.22
0174432180	1.00	321.22	0.00	321.22
0174432190	1.00	321.22	0.00	321.22
0174432200	1.00	321.22	0.00	321.22
0174461010	1.00	321.22	0.00	321.22
0174461020	1.00	321.22	0.00	321.22
0174461030	1.00	321.22	0.00	321.22
0174461040	1.00	321.22	0.00	321.22
0174461050	1.00	321.22	0.00	321.22
0174461060	1.00	321.22	0.00	321.22
0174461070	1.00	321.22	0.00	321.22
0174461080	1.00	321.22	0.00	321.22
0174461090	1.00	321.22	0.00	321.22
0174461100	1.00	321.22	0.00	321.22
0174461110	1.00	321.22	0.00	321.22
0174461120	1.00	321.22	0.00	321.22
0174461130	1.00	321.22	0.00	321.22
0174461140	1.00	321.22	0.00	321.22
0174461150	1.00	321.22	0.00	321.22
0174461160	1.00	321.22	0.00	321.22
0174461170	1.00	321.22	0.00	321.22
0174461180	1.00	321.22	0.00	321.22
0174461190	1.00	321.22	0.00	321.22
0174461200	1.00	321.22	0.00	321.22
0174461210	1.00	321.22	0.00	321.22
0174461220	1.00	321.22	0.00	321.22
0174461230	1.00	321.22	0.00	321.22
0174461240	1.00	321.22	0.00	321.22
0174461250	1.00	321.22	0.00	321.22
0174461260	1.00	321.22	0.00	321.22
0174461270	1.00	321.22	0.00	321.22
0174461280	1.00	321.22	0.00	321.22
0174461290	1.00	321.22	0.00	321.22
0174461300	1.00	321.22	0.00	321.22
0174461300	1.00	321.22	0.00	321.22
		321.22	0.00	321.22
0174461320	1.00 1.00	321.22	0.00	321.22
0174461330 0174461340	1.00	321.22 321.22	0.00	321.22
0174462010	1.00	321.22	0.00	321.22
0174462010		321.22	0.00	321.22
	1.00	321.22	0.00	321.22 321.22
0174462030	1.00		0.00	
0174462040	1.00	321.22	0.00	321.22

Page 67 of 81

Assessor's Parcel No.	Units	2015/16 Levy	Rounding Adj	Actual 2015/16 Levy
0174462050	1.00	321.22	0.00	321.22
0174462060	1.00	321.22	0.00	321.22
0174462070	1.00	321.22	0.00	321.22
0174462080	1.00	321.22	0.00	321.22
0174462090	1.00	321.22	0.00	321.22
0174462100	1.00	321.22	0.00	321.22
017446 2110	1.00	321.22	0.00	321.22
0174462120	1.00	321.22	0.00	321.22
0174462130	1.00	321.22	0.00	321.22
017446 2140	1.00	321.22	0.00	321.22
0174471010	1.00	321.22	0.00	321.22
01744 71020	1.00	321.22	0.00	321.22
0174471030	1.00	321.22	0.00	321.22
0174471040	1.00	321.22	0.00	321.22
0174471050	1.00	321.22	0.00	321.22
0174472020	1.00	321.22	0.00	321.22
0174472030	1.00	321.22	0.00	321.22
0174472040	1.00	321.22	0.00	321.22
0174472050	1.00	321.22	0.00	321.22
0174472060	1.00	321.22	0.00	321.22
0174472070	1.00	321.22	0.00	321.22
0174472080	1.00	321.22	0.00	321.22
0174472090	1.00	321.22	0.00	321.22
0174472100	1.00	321.22	0.00	321.22
0 174472110	1.00	321.22	0.00	321.22
0174472120	1.00	321.22	0.00	321.22
0174472130	1.00	321.22	0.00	321.22
0174472140	1.00	321.22	0.00	321.22
0174472150	1.00	321.22	0.00	321.22
0174472160	1.00	321.22	0.00	321.22
0174472170	1.00	321.22	0.00	321.22
0174472180	1.00	321.22	0.00	321.22
0174472190	1.00	321.22	0.00	321.22
0174472200	1.00	321.22	0.00	321.22
0 1 744 72210	1.00	321.22	0.00	321.22
0174473010	1.00	321.22	0.00	321.22
0174473020	1.00	321.22	0.00	321.22
0174473030	1.00	321.22	0.00	321.22
0174473040	1.00	321.22	0.00	321.22
0174473050	1.00	321.22	0.00	321.22
0174473060	1.00	321.22		·
0174473070	1.00	321.22		
0174473080	1.00	321.22		
0174473090	1.00	321.22		
0174473100	1.00	321.22		
0174473110	1.00	321.22		
0174473120	1.00	321.22	2 0.00	321.22

Page 68 of 81

Assessor's Parcel No.	Units	2015/16 Levy	Rounding Adj	Actual 2015/16 Levy
0174473130	1.00	321.22	0.00	321.22
0174473140	1.00	321.22	0.00	321.22
0174473160	0.00	0.00	0.00	0.00
0174481010	1.00	321.22	0.00	321.22
0174481020	1.00	321.22	0.00	321.22
0174481030	1.00	321.22	0.00	321.22
0174481040	1.00	321.22	0.00	321.22
0174481050	1.00	321.22	0.00	321.22
0174481060	1.00	321.22	0.00	321.22
0174481070	1.00	321.22	0.00	321.22
0174481080	1.00	321.22	0.00	321.22
0174481090	1.00	321.22	0.00	321.22
0174481100	1.00	321.22	0.00	321.22
0174481110	1.00	321.22	0.00	321.22
0174481120	1.00	321.22	0.00	321.22
0174481130	1.00	321.22	0.00	321.22
0174481140	1.00	321.22	0.00	321.22
0174481150	1.00	321.22	0.00	321.22
0174481160	1.00	321.22	0.00	321.22
0174481170	1.00	321.22	0.00	321.22
0174481180	1.00	321.22	0.00	321.22
0174481190	1.00	321.22	0.00	321.22
0174481200	1.00	321.22	0.00	321.22
0174481210	1.00	321.22	0.00	321.22
0174481220	1.00	321.22	0.00	321.22
0174481230	1.00	321.22	0.00	321.22
0174481240	1.00	321.22	0.00	321.22
0174481250	1.00	321.22	0.00	321.22
0174481260	1.00	321.22	0.00	321.22
0174482010	1.00	321.22	0.00	321.22
0174482020	1.00	321.22	0.00	321.22
0174482030	1.00	321,22	0.00	321.22
0174482040	1.00	321.22	0.00	321.22
0174482050	1.00	321.22	0.00	321.22
0174482060	1.00	321.22	0.00	321.22
0174482070	1.00	321.22	0.00	321.22
0174482080	1.00	321.22	0.00	321.22
0174482090	1.00	321.22	0.00	321.22
0174482100	1.00	321.22	0.00	321.22
0174482110	1.00	321.22	0.00	321.22
0174482120	1.00	321,22		321.22
0174482130	1.00	321.22		321.22
0174482140	1.00	321.22		321.22
0174482150	1.00	321.22		321.22
0174482160	1.00	321.22		321.22
0174482170	1.00	321.22		
0174482180	1.00	321.22		
U1/448278U	1.00	321.22	0.00	UZ 1.ZZ

Page 69 of 81

Assessor's Parcel No.	Units	2015/16 Levy	Rounding Adj	Actual 2015/16 Levy
0174482190	1.00	321.22	0.00	321.22
0174482200	1.00	321.22	0.00	321.22
0174491010	1.00	321.22	0.00	321.22
0174491020	1.00	321.22	0.00	321.22
0174491030	1.00	321.22	0.00	321.22
0174491040	1.00	321.22	0.00	321.22
0174491050	1.00	321.22	0.00	321.22
0174491060	1.00	321.22	0.00	321.22
0174491070	1.00	321.22	0.00	321.22
0174491080	1.00	321.22	0.00	321.22
0174491090	1.00	321.22	0.00	321.22
0174491100	1.00	321.22	0.00	321.22
0174491110	1.00	321.22	0.00	321.22
0174491120	1.00	321.22	0.00	321.22
0174491130	1.00	321.22	0.00	321.22
0174491140	1.00	321.22	0.00	321.22
0174491150	1.00	321,22	0.00	321.22
0174491160	1.00	321.22	0.00	321.22
0174491170	1.00	321.22	0.00	321.22
0174491190	1.00	321.22	0.00	321.22
0174491200	1.00	321.22	0.00	321.22
0174491210	1.00	321.22	0.00	321.22
0174491220	1.00	321.22	0.00	321.22
0174491230	1.00	321.22	0.00	321.22
0174491240	1.00	321.22	0.00	321.22
0174491250	1.00	321.22	0.00	321.22
0174491260	1.00	321.22		321.22
0174491270	1.00	321.22		321.22
0174491280	1.00	321.22		321.22
0174491290	1.00	321.22		321.22
0174491300	1.00	321.22		321.22
0174491310	1.00	321.22		
0174491320	1.00	321.22		
0174492010	1.00	321.22		
0174492020	1.00	321.22		
0174492030	1.00	321.22		
0174492040	1.00	321.22		
0174492050	1.00	321.22		
0174492060	1.00	321.22		
0174492070	1.00	321.2		
0174492080	1.00	321.2		
0174501010	1.00	321.2		
0174501020	1.00	321.2		
0174501030	1.00	321.2		
0174501040	1.00	321.2		
0174501050	1.00	321.2		
0174501060	1.00	321.2		
J., 100 1000				- Van I van in

Page 70 of 81

Assessor's Parcel No.	Units	2015/16 Levy	Rounding Adj	Actual 2015/16 Levy
0174501070	1.00	321.22	0.00	321.22
0174501080	1.00	321.22	0.00	321.22
0174501090	1.00	321.22	0.00	321.22
0174501100	1.00	321.22	0.00	321.22
0174501110	1.00	321.22	0.00	321.22
0174501120	1.00	321.22	0.00	321.22
0174501130	1.00	321.22	0.00	321.22
0174501140	1.00	321.22	0.00	321.22
0174501150	1.00	321.22	0.00	321.22
0174501160	1.00	321.22	0.00	321.22
0174501170	1.00	321.22	0.00	321.22
0174501180	1.00	321.22	0.00	321.22
0174501190	1.00	321.22	0.00	321.22
0174501200	1.00	321.22	0.00	321.22
0174502010	1.00	321.22	0.00	321.22
0174502020	1.00	321.22	0.00	321.22
0174502030	1.00	321.22	0.00	321.22
0174502040	1.00	321.22	0.00	321.22
0174502050	1.00	321.22	0.00	321.22
0174502060	1.00	321,22	0.00	321.22
0174502070	1.00	321.22	0.00	321.22
0174502070	1.00	321.22	0.00	321.22
0174502090	1.00	321.22	0.00	321.22
0174502090	1.00	321.22	0.00	321.22
0174502110	1.00	321.22	0.00	321.22
0174502120	1.00	321.22	0.00	321.22
0174502130	1.00	321.22	0.00	321.22
0174502140	1.00	321.22	0.00	321.22
0174502150	1.00	321.22	0.00	321.22
0174502160	1.00	321.22	0.00	321.22
0174502170	1.00	321.22	0.00	321.22
0174502180	1.00	321.22	0.00	321.22
0174503010	1.00	321.22	0.00	321.22
0174503020	1.00	321.22	0.00	321.22
0174503030	1.00	321.22	0.00	321.22
0174503040	1.00	321.22	0.00	321.22
0174503050	1.00	321.22	0.00	321.22
0174503060	1.00	321.22	0.00	321.22
0174503070 0174503080	1.00 1.00	321.22 321.22	0.00 0.00	321.22 321.22
0174503080	1.00	321.22	0.00	321.22
Total	546.00	\$175,386.12	\$0.00	\$175,386.12

Assessor's Parcel No.	Units	2015/16 Levy	Rounding Adj	Actual 2015/16 Levy
0038222090	1.00	\$3,374.89	(\$0.01)	\$3,374.88
0038222100	1.00	3,374.89	(0.01)	3,374.88
Total	2.00	\$6,749.78	(\$0.02)	\$6,749.76

			Dredging	Maintenance		
Zone	Assessor's Parcel No.	Units	Assessment	Assessment	Rounding Adj	2015/16 Levy
Α	0032073010	1.00	\$250.25	\$693.86	(\$0.01)	\$944.10
Α	0032073020	1.00	250.25	693.86	(0.01)	944.10
Α	0032073030	1.00	250.25	693.86	(0.01)	944.10
Α	0032073040	1.00	250.25	693.86	(0.01)	944.10
Α	0032073050	1.00	250.25	693.86	(0.01)	944.10
Α	0032073060	1.00	250.25	693.86	(0.01)	944.10
Α	0032073070	1.00	250.25	693.86	(0.01)	944.10
Α	0032073080	1.00	250.25	693.86	(0.01)	944.10
Α	0032073090	1.00	250.25	693.86	(0.01)	944.10
Α	0032073100	1.00	250.25	693.86	(0.01)	944.10
Α	0032073110	1.00	250.25	693.86	(0.01)	944.10
Α	0032073120	1.00	250.25	693.86	(0.01)	944.10
Α	0032073130	1.00	250.25	693.86	(0.01)	944.10
Α	0032073140	1.00	250.25	693.86	(0.01)	944.10
Α	0032073150	1.00	250.25	693.86	(0.01)	944.10
Α	0032073160	1.00	250.25	693.86	(0.01)	944.10
Α	0032073170	1.00	250.25	693.86	(0.01)	944.10
Α	0032073180	1.00	250.25	693.86	(0.01)	944.10
Α	0032073190	1.00	250.25	693.86	(0.01)	944.10
Α	0032073200	1.00	250.25	693.86	(0.01)	944.10
Α	0032074010	1.00	250.25	693.86	(0.01)	944.10
Α	0032074020	1.00	250.25	693.86	(0.01)	944.10
Α	0032074030	1.00	250.25	693.86	(0.01)	944.10
Α	0032074040	1.00	250.25	693.86	(0.01)	944.10
Α	0032074050	1.00	250.25	693.86	(0.01)	944.10
Α	0032074060	1.00	250.25	693.86	(0.01)	944.10
Α	0032074070	1.00	250.25	693.86	(0.01)	944.10
Α	0032074080	1.00	250.25	693.86	(0.01)	944.10
Α	0032074090	1.00	250.25	693.86	(0.01)	944.10
Α	0032074100	1.00	250.25	693.86	(0.01)	944.10
Α	0032074110	1.00	250.25	693.86	(0.01)	944.10
Α	0032074120	1.00	250.25	693.86	(0.01)	944.10
Α	0032074130	1.00	250.25	693.86	(0.01)	
Α	0032074140	1.00	250.25	693.86	(0.01)	944.10
Α	0032074150	1.00	250.25	693.86	(0.01)	
Α	0032074160	1.00	250.25	693.86	(0.01)	944.10
Α	0032074170	1.00	250.25	693.86	(0.01)	944.10
Α	0032074180	1.00	250.25	693.86	(0.01)	
Α	0032074190	1.00		693.86	(0.01)	
Α	0032074200	1.00		693.86	(0.01)	
Α	0032074210	1.00		693.86	(0.01)	
Α	0032075010	1.00	250.25	693.86	(0.01)	
Α	0032075020	1.00	250.25	693.86	(0.01)	
Α	0032075030	1.00	250.25	693.86	(0.01)	944.10

			Dredging	Maintenance		
Zone	Assessor's Parcel No.	Units A	Assessment	Assessment	Rounding Adj	2015/16 Levy
A	0032075040	1.00	250.25	693.86	(0.01)	944.10
Α	0032075050	1.00	250.25	693.86	(0.01)	944.10
Α	0032075060	1.00	250.25	693.86	(0.01)	944.10
Α	0032075070	1.00	250.25	693.86	(0.01)	944.10
Α	0032075080	1.00	250.25	693.86	(0.01)	944.10
Α	0032075090	1.00	250.25	693.86	(0.01)	944.10
Α	0032075100	1.00	250.25	693.86	(0.01)	944.10
Α	0032075110	1.00	250.25	693.86	(0.01)	944.10
Α	0032075120	1.00	250.25	693.86	(0.01)	944.10
Α	0032075130	1.00	250.25	693.86	(0.01)	944.10
Α	0032075140	1.00	250.25	693.86	(0.01)	944.10
Α	0032075150	1.00	250.25	693.86	(0.01)	944.10
Α	0032075160	1.00	250.25	693.86	(0.01)	944.10
Α	0032075170	1.00	250.25	693.86	(0.01)	944.10
Α	0032075180	1.00	250.25	693.86	(0.01)	944.10
Α	0032076010	1.00	250.25	693.86	(0.01)	944.10
Α	0032076020	1.00	250.25	693.86	(0.01)	944.10
Α	0032076030	1.00	250.2 5	693.86	(0.01)	944.10
Α	0032076040	1.00	250.25	693.86	(0.01)	944.10
Α	0032076050	1.00	250.25	693.86	(0.01)	944.10
Α	0032076060	1.00	250.25	693.86	(0.01)	944.10
Α	0032076070	1.00	250.25	693.86	(0.01)	944.10
Α	0032076080	1.00	250.25	693.86	(0.01)	944.10
Α	0032076090	1.00	250.25	693.86	(0.01	944.10
Α	0032076100	1.00	250 .25	693.86	(0.01	944.10
Α	0032076110	1.00	250.25	693.86	(0.01	944.10
Α	0032076120	1.00	250.25	693.86	(0.01	944.10
Α	0032076130	1.00	250.25	693.86	(0.01	944.10
Α	0032076140	1.00	250.25	693.8 6	(0.01	944.10
Α	0032076150	1.00	250.25	693.86	(0.01	944.10
Α	0032076160	1.00	250.25	693.86	(0.01	944.10
Α	0032076170	1.00	250.25	693.86	(0.01	944.10
Α	0032077010	1.00	250.25	693.86	(0.01	944.10
Α	0032077020	1.00	25 0.25	693.86	(0.01	944.10
Α	0032077030	1.00	250.25	693.86	(0.0	944.10
Α	0032077040	1.00	250.25	693.86	(0.0°	1) 944.10
Α	0032077050	1.00	250.25	693.86	(0.0	1) 944.10
Α	0032077060	1.00		693.86	•	· -
Α	0032077070	1.00		693.86	-	•
Α	0032077080	1.00		693.80	-	-
Α	0032077090	1.00		693.8		•
Α		1.00		693.8		•
Α	0032077110	1.00	250.25	5 693.8	6 (0.0	1) 944.10
Α	0032077120	1.00	250.2	5 693. 8	6 (0.0	1) 944.10

			Dredging	Maintenance		
Zone	Assessor's Parcel No.	Units	Assessment	Assessment	Rounding Adj	2015/16 Levy
Α	0032077130	1.00	250.25	693.86	(0.01)	944.10
Α	0032077140	1.00	250.25	693.86	(0.01)	944.10
Α	0032077150	1.00	250.25	693.86	(0.01)	944.10
Α	0032077160	1.00	250.25	693.86	(0.01)	944.10
Α	0032077170	1.00	250.25	693.86	(0.01)	944.10
Α	0032077180	1.00	250.25	693.86	(0.01)	944.10
	Total Zone A	94.00	\$23,523.50	\$65,222.84	(\$0.94)	\$88,745.40

Zone	Assessor's Parcel No.	Units	Dredging Assessment	Maintenance Assessment	Rounding Adj	2015/16 Levy
В	0032101420	7.00	\$1,751.75	\$4,857.02	(\$0.01)	\$6,608.76
В	0032101440	1.00	250.25	693.86	(0.01)	944.10
В	0032101450	1.00	250.25	693.86	(0.01)	944.10
В	0032101460	1.00	250.25	693.86	(0.01)	944.10
В	0032101470	1.00	250.25	693.86	(0.01)	944.10
В	0032101480	1.00	250.25	693.86	(0.01)	944.10
В	0032102160	8.95	2,239.74	6,210.05	(0.01)	8,449.78
	Total Zone B	20.95	\$5,242.74	\$14,536.37	(\$0.07)	\$19,779.04

			Dredging	Maintenance		
Zone	Assessor's Parcel No.	Units	Assessment	Assessment	Rounding Adj	2015/16 Levy
C-D	0032051060	1.45	\$362.86	\$1,509.62	\$0.00	\$1,872.48
C-D	0032051080	0.00	0.00	0.00	0.00	0.00
C-D	0032051090	2.28	570.57	2,373.75	(0.02)	2,944.30
C-D	0032051100	0.00	0.00	0.00	0.00	0.00
C-D	0032061020	10.40	2,602.60	10,827.65	(0.01)	13,430.24
C-D	0032061240	1.00	250.25	0.00	(0.01)	250.24
C-D	0032061250	1.00	250.25	0.00	(0.01)	250.24
C-D	0032061260	0.65	162.66	676,73	(0.01)	839.38
C-D	0032061270	0.70	175.18	728.78	0.00	903.96
C-D	0032061280	0.35	87.59	364.39	(0.02)	451.96
C-D	0032061290	0.35	87.59	364.39	(0.02)	451.96
Ç-D	0032061300	0.70	175.18	728.78	0.00	903.96
C-D	0032061310	0.70	175.18	728.78	0.00	903.96
C-D	0032061320	1.40	350.35	1,457.57	(0.02)	1,807.90
C-D	0032061330	1.20	300.30	1,249.34	0.00	1,549.64
C-D	0032061340	0.70	175.18	728.78	0.00	903.96
C-D	0032061350	0.70	175.18	728.78	0.00	903.96
C-D	0032061360	0.70	175.18	728.78	0.00	903.96
C-D	0032061390	1.72	430.43	1,790.73	(0.02)	2,221.14
C-D	0032061400	14.10	3,528.53	14,679.79	(0.02)	18,208.30
C-D	0032061410	2.36	590.59	0.00	(0.01)	590.58
C-D	0032091030	0.00	0.00	0.00	0.00	0.00
C-D	0032091080	0.00	0.00	0.00	0.00	0.00

Page 75 of 81

			Dredging	Maintenance		
Zone	Assessor's Parcel No.	Units /	Assessment	Assessment	Rounding Adj 2	2015/16 Levy
C-D	0032091110	0.00	0.00	0.00	0.00	0.00
C-D	0032091120	0.00	0.00	0.00	0.00	0.00
C-D	0032091160	0.00	0.00	0.00	0.00	0.00
C-D	0032091170	0.00	0.00	0.00	0.00	0.00
C-D	0032091180	5.03	1,258.76	5,236.83	(0.01)	6,495.58
C-D	0032091190	10.97	2,745.24	11,421.09	(0.01)	14,166.32
C-D	0032091200	2.06	515.52	2,144.71	(0.01)	2,660.22
C-D	0032091210	0.00	0.00	0.00	0.00	0.00
C-D	0032091220	0.80	200.20	0.00	0.00	200.20
C-D	0032091230	0.00	0.00	0.00	0.00	0.00
C-D	0032141110	0.97	242.74	1,009.89	(0.01)	1,252.62
C-D	0032141130	1.68	420.42	1,749.08	0.00	2,169.50
C-D	0032141140	0.00	0.00	0.00	0.00	0.00
C-D	0032141150	6.54	1,636.64	6,808.92	0.00	8,445.56
C-D	0032141160	0.00	0.00	0.00	0.00	0.00
C-D	0032141170	0.00	0.00	0.00	0.00	0.00
C-D	0032141180	0.00	0.00	0.00	0.00	0.00
C-D	0032142180	0.62	155.16	645.49	(0.01)	800.64
C-D	0032142200	1.00	250.25	1,041.12	(0.01)	1,291.36
C-D	0032142210	0.80	200.20	832.90	0.00	1,033.10
C-D	0032142220	0.76	190.19	791.25	(0.02)	981.42
C-D	0032142230	0.00	0.00	0.00	0.00	0.00
C-D	0032142240	1.68	420.42	1,749.08	0.00	2,169.50
C-D	0032142250	1.31	327.83	1,363.87	(0.02)	1,691.68
C-D	0032142260	0.00	0.00	0.00	0.00	0.00
C-D	0032142270	0.00	0.00	0.00	0.00	0.00
C-D	0032142280	1.57	392.89	1,634.56	(0.01)	2,027.44
C-D	0032142290	0.00	0.00	0.00	0.00	0.00
C-D	0032142300	1.77	442.94	1,842.78	0.00	2,285.72
C-D	0032172080	0.00	0.00	0.00	0.00	0.00
C-D	0032172090	0.00	0.00	0.00	0.00	0.00
C-E	0032172100	1.00	250.25	1,041.12	(0.01)	1,291.36
C-E	0032172110	1.00	250.25	1,041.12	(0.01)	1,291.36
C-E	0032172120	1.00	250.25	1,041.12	(0.01)	1,291.36
C-E	0032172130	1.00	250.25	5 1,041.12	•	· ·
C-E	0032172140	1.00	250.25	5 1,041.12	(0.01)	1,291.36
C-E	0032172150	1.00			•	
C-[0032172160	1.00		-	•	•
C-[0032172170	1.00	250.2	5 1,041.12	2 (0.01) 1,291.36
C-[1.00			•	•
C-l		1.00		-	•	-
C-I		1.00			•	•
C-l		1.00		-	•	•
C-		0.00				
C-		1.00			•	•
C-	D 0032172240	1.00	0 250.2	5 1,041.1	2 (0.01	1,291.36

			Dredging	Maintenance		
Zone	Assessor's Parcel No.	Units	Assessment	Assessment	Rounding Adj	2015/16 Levy
C-D	0032172250	1.00	250.25	1,041.12	(0.01)	1,291.36
C-D	0032172260	1.00	250.25	1,041.12	(0.01)	1,291.36
C-D	0032172270	1.00	250.25	1,041.12	(0.01)	1,291.36
C-D	0032172280	1.00	250.25	1,041.12	(0.01)	1,291.36
C-D	0032172290	1.00	250.25	1,041.12	(0.01)	1,291.36
C-D	0032172300	1.00	250.25	1,041.12	(0.01)	1,291.36
C-D	0032172310	1.00	250.25	1,041.12	(0.01)	1,291.36
C-D	0032172320	1.00	250.25	1,041.12	(0.01)	1,291.36
C-D	0032172330	0.00	0.00	0.00	0.00	0.00
C-D	0032172340	0.00	0.00	0.00	0.00	0.00
C-D	0032173010	1.00	250.25	1,041.12	(0.01)	1,291.36
C-D	0032173020	1.00	250.25	1,041.12	(0.01)	1,291.36
C-D	0032173030	1.00	250.25	1,041.12	(0.01)	1,291.36
C-D	0032173040	1.00	250.25	1,041.12	(0.01)	1,291.36
C-D	0032180170	0.00	0.00	0.00	0.00	0.00
C-D	0032180180	0.00	0.00	0.00	0.00	0.00
C-D	0032180410	0.00	0.00	0.00	0.00	0.00
C-D	0032180420	0.00	0.00	0.00	0.00	0.00
C-D	0032180580	0.00	0.00	0.00	0.00	0.00
C-D	0032180600	0.00	0.00	0.00	0.00	0.00
C-D	0032180610	0.00	0.00	0.00	0.00	0.00
C-D	0032200060	0.00	0.00	0.00	0.00	0.00
C-D	0032200240	0.00	0.00	0.00	0.00	0.00
C-D	0032200320	13.50	3,378.38	14,055.12	0.00	17,433.50
C-D	0032200330	5.63	1,408.91	5,861.51	(0.02)	7,270.40
	Total Zone C-D	125.15	\$31,318.84	\$124,923.96	(\$0.56)	\$156,242.24

			Dredging	Maintenance		
Zone	Assessor's Parcel No.	Units	Assessment	Assessment	Rounding Adj	2015/16 Levy
E	0032471010	1.00	\$250.25	\$693.86	(\$0.01)	\$944.10
E	0032471020	1.00	250.25	693.86	(0.01)	944.10
E	0032471040	1.00	250.25	693.86	(0.01)	944.10
E	0032471050	1.00	250.25	693.86	(0.01)	944.10
E	0032472010	1.00	250.25	693.86	(0.01)	944.10
E	0032472020	1.00	250.25	693.86	(0.01)	944.10
E	0032472030	1.00	250.25	693.86	(0.01)	944.10
E	0032472040	1.00	250.25	693.86	(0.01)	944.10

			Dredging	Maintenance		
Zone	Assessor's Parcel No.	Units	Assessment	Assessment	Rounding Adj	2015/16 Levy
E	0032472050	1.00	250.25	693.86	(0.01)	944.10
E	0032472060	1.00	250.25	693.86	(0.01)	944.10
Ē	0032472070	1.00	250.25	693.86	(0.01)	944.10
Ē	0032472080	1.00	250.25	693.86	(0.01)	944.10
Ē	0032472090	1.00	250.25	693.86	(0.01)	944.10
E	0032472100	1.00	250.25	693.86	(0.01)	944.10
Ē	0032472110	1.00	250.25	693.86	(0.01)	944.10
E	0032472120	1.00	250.25	693.86	(0.01)	944.10
E	0032472130	1.00	250.25	693.86	(0.01)	
E	0032472140	1.00	250.25	693.86	(0.01)	
E	0032472150	1.00	250.25	693.86	(0.01)	
E	0032472160	1.00	250.25	693.86	(0.01)	
E	0032472180	1.00	250.25	693.86	(0.01)	
E	0032472190	1.00	250.25	693.86	(0.01)	
E	0032472200	1.00	250.25	693.86	(0.01)	
E	0032472210	1.00	250.25	693.86	(0.01)	
E	0032472220	1.00	250.25	693.86	(0.01)	
Ε	0032472230	1.00		693.86	(0.01)	
E	0032472240	1.00		693.86	(0.01)	•
Ε	0032472250	1.00		693.86	(0.01	
Ε	0032472260	1.00		693.86	(0.01	=
E	0032472270	1.00		693.86	(0.01	•
E	0032472280	1.00		693.86	(0.01	•
Ε	0032472290	1.00		693.86	(0.01	•
E	0032473010	1.00	250.25	693.86	(0.01	•
Ε	0032473030	1.00		693.86	(0.01	•
E	0032473040	1.00	250.25	693.86	(0.01	-
Ε	0032473050	1.00	250.25	693.86	•	,
E	0032474010	1.00	250.25	693.86	•	•
E	0032474020	1.00	250.25	693.86	•	•
E	0032474030	1.00	250.25	693.86	•	•
Е	0032474040	1.00	250.25	693.86	•	•
E	0032474050	1.00	250.25	693.86		•
Ε	0032474060	1.00			-	•
E	0032474070	1.00	250.25	693.86	•	•
E	0032474100	1.00	0 250.25	693.86		-
E	0032474110	1.0	0 250.25	693.86		•
E	0032474120	1.0	0 250.25	693.86		-
Ε	0032474130	1.0	0 250.25	693.86		-
Е	0032474140	1.0	0 250.2	693.86	-	•
E	0032474150	1.0	0 250.2	5 693.8 6		•
Е	0032474160	1.0	0 250.2	5 693.86	6.0)	944.10
Ε		1.0	0 250.2	5 693.80		•
E	0032474180	1.0	0 250.2	5 693.8	6 (0.0	944.10

			Dredging	Maintenance		
Zone	Assessor's Parcel No.	Units	Assessment	Assessment	Rounding Adj	2015/16 Levy
E	0032474190	1.00	250.25	693.86	(0.01)	944.10
E	0032474200	1.00	250.25	693.86	(0.01)	944.10
E	0032474210	1.00	250.25	693.86	(0.01)	944.10
	Total Zone E	55.00	\$13,763,75	\$38,162.30	(\$0.55)	\$51,925,50

			Dredging	Maintenance		
Zone	Assessor's Parcel No.	Units	Assessment	Assessment	Rounding Adj	2015/16 Levy
F	0032291070	1.00	\$250.25	\$693.86	(\$0.01)	\$944.10
F	0032291080	1.00	250.25	693.86	(0.01)	944.10
F	0032291090	1.00	250.25	693.86	(0.01)	944.10
F	0032291100	1.00	250.25	693.86	(0.01)	944.10
F	0032291110	1.00	250.25	693.86	(0.01)	944.10
F	0032291120	1.00	250.25	693.86	(0.01)	944.10
F	0032291130	1.00	250.25	693.86	(0.01)	944.10
F	0032291140	1.00	250.25	693.86	(0.01)	944.10
F	0032291150	1.00	250.25	693.86	(0.01)	944.10
F	0032291160	1.00	250.25	693.86	(0.01)	944.10
F	0032291170	1.00	250.25	693.86	(0.01)	944.10
F	0032291180	1.00	250.25	693.86	(0.01)	944.10
F	0032291190	1.00	250.25	693.86	(0.01)	944.10
F	0032291200	1.00	250.25	693.86	(0.01)	944.10
F	0032291210	1.00	250.25	693.86	(0.01)	944.10
F	0032291220	1.00	250.25	693.86	(0.01)	944.10
F	0032291230	1.00	250.25	693.86	(0.01)	944.10
F	0032293010	1.00	250.25	693.86	(0.01)	944.10
F	0032293020	1.00	250.25	693.86	(0.01)	944.10
F	0032293030	1.00	250.25	693.86	(0.01)	944.10
F	0032293040	1.00	250.25	693.86	(0.01)	944.10
F	0032293050	1.00	250.25	693.86	(0.01)	944.10
F	0032293070	1.00	250.25	693.86	(0.01)	944.10
F	0032293080	1.00	250.25	693.86	(0.01)	944.10
F	0032293090	1.00	250.25	693.86	(0.01)	944.10
F	0032293100	1.00	250.25	693.86	(0.01)	944.10
F	0032293110	1.00	250.25	693.86	(0.01)	944.10
F	0032293120	1.00	250.25	693.86	(0.01)	944.10
F	0032293130	1.00	250.25	693.86	(0.01)	944.10
F	0032293140	1.00	250.25	693.86	(0.01)	944.10
F	0032293150	1.00	250.25	693.86	(0.01)	944.10
F	0032293160	1.00	250.25	693.86	(0.01)	944.10
F	0032293170	1.00	250.25	693.86	(0.01)	944.10
F	0032293180	1.00	250.25	693.86	(0.01)	
F	0032293190	1.00	250.25	693.86	(0.01)	
F	0032293200	1.00		693.86	(0.01)	
F	0032293210	1.00		693.86	(0.01)	
F	0032293220	1.00		693.86	(0.01)	

			Dredging	Maintenance		
Zone	Assessor's Parcel No.	Units	Assessment	Assessment	Rounding Adj	2015/16 Levy
F	0032293230	1.00	250.2 5	693.86	(0.01)	944.10
F	0032293240	1.00	250.25	693.86	(0.01)	944.10
F	0032293250	1.00	250.25	693.86	(0.01)	944.10
F	0032293260	1.00	250.25	693.86	(0.01)	944.10
F	0032294010	1.00	250.25	693.86	(0.01)	944.10
F	0032294020	1.00	250.25	693.86	(0.01)	944.10
F	0032294030	1.00	250.25	693.86	(0.01)	944.10
F	0032294040	1.00	250.25	693.86	(0.01)	944.10
F	0032294050	1.00	250.25	693.86	(0.01)	944.10
F	0032294060	1.00	250.25	693.86	(0.01)	944.10
F	0032294070	1.00	250.25	693.86	(0.01)	944.10
F	0032294080	1.00	250.2 5	693.86	(0.01)	944.10
F	0032294090	1.00	250.25	693.86	(0.01)	944.10
F	0032294100	1.00	250.2 5	693.86	(0.01)	944.10
F	0032294110	1.00	250.25	693.86	(0.01)	944.10
F	0032294120	1.00	250.2 5	693.86	(0.01)	944.10
F	0032294130	1.00	250.25	693.86	(0.01)	944.10
F	0032294140	1.00	250.25	693.86	(0.01)	944.10
F	0032295010	1.00	250.25	693.86	(0.01)	944.10
F	0032295020	1.00	250.2 5	693.86	(0.01)	944.10
F	0032295030	1.00	250.25	693.86	(0.01)	944.10
F	0032295040	1.00	250.25	693.86	(0.01	944.10
F	0032295050	1.00	250.25	693.86	(0.01	944.10
F	0032295060	1.00	250.25	693.86	(0.01	944.10
F	0032295070	1.00	250.2 5	693.86	(0.01	944.10
F	0032295080	1.00	250.2 5	693.86	(0.01	944.10
F	0032295090	1.00	250.25	693.86	(0.01) 944.10
F	0032295100	1.00		693.86	(0.01	944.10
F	0032295110	1.00	250.25		(0.01	944.10
F	0032295120	1.00			(0.01	944.10
F	0032295130	1.00			•) 944.10
F	0032295140	1.00			(0.01	944.10
F	0032295150	1.00			•	
F	0032295160	1.00			(0.01	944.10
F	0032295170	1.00			•	944.10
F	0032296010	1.00			,	l) 944.10
F	0032296020	1.00			•	l) 944.10
F	0032296030	1.00			•	
F	0032296040	1.00			`	1) 944.10
F	0032296050	1.00			•	•
F	0032296060	1.00			`	•
F	0032296070	1.00			•	•
F	0032296080	1.00			•	1) 944.10
F	0032296090	1.00			•	
F	0032296100	1.00			•	•
F	0032296110	1.00	0 250.2	5 693.86	6.0)	1) 944.10

		•	Dredging	Maintenance		
Zone	Assessor's Parcel No.	Units	Assessment	Assessment	Rounding Adj	2015/16 Levy
F	0032296120	1.00	250.25	693.86	(0.01)	944.10
F	0032296130	1.00	250.25	693.86	(0.01)	944.10
F	0032296140	1.00	250.25	693.86	(0.01)	944.10
F	0032296150	1.00	250.25	693.86	(0.01)	944.10
F	0032296160	1.00	250.25	693.86	(0.01)	944.10
	Total Zone F	89.00	\$22,272.25	\$61,753.54	(\$0.89)	\$84,024.90
GRAN	ID TOTAL - ALL ZONES	384.10	\$96,121.08	\$304,599.01	(\$3.01)	\$400,717.08