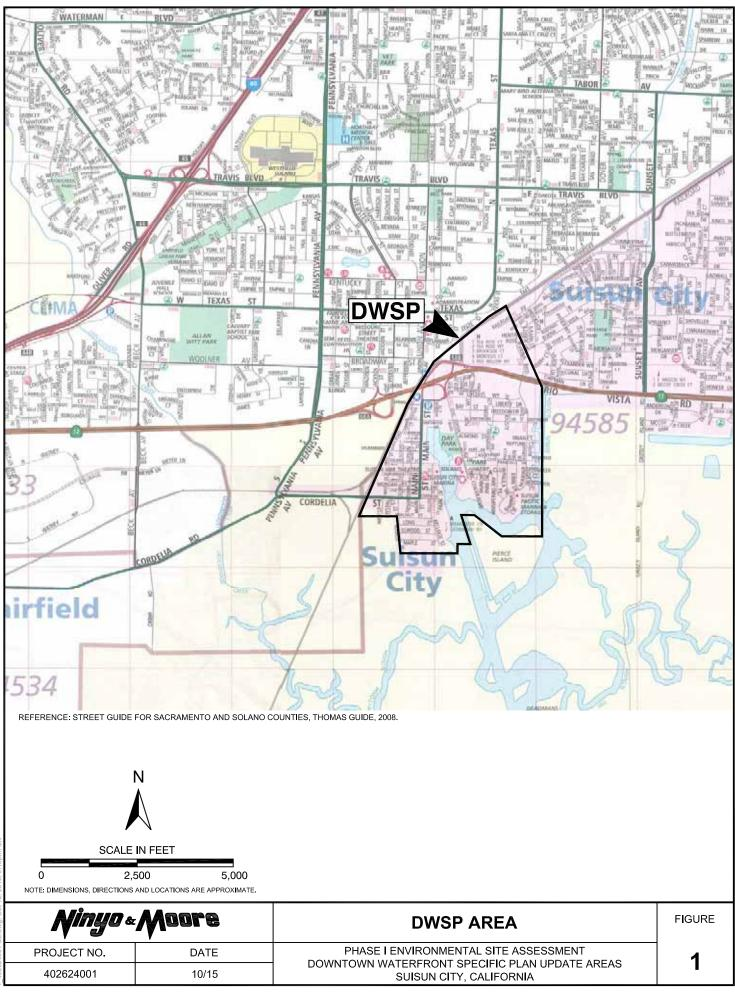
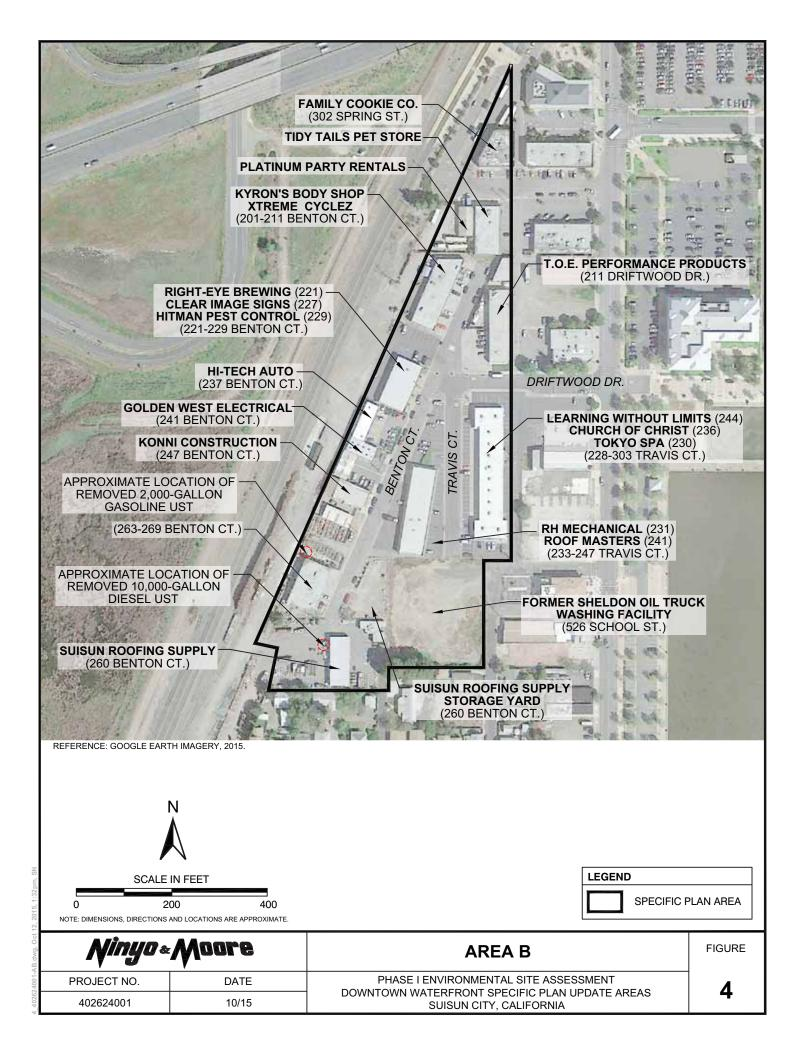
FIGURES

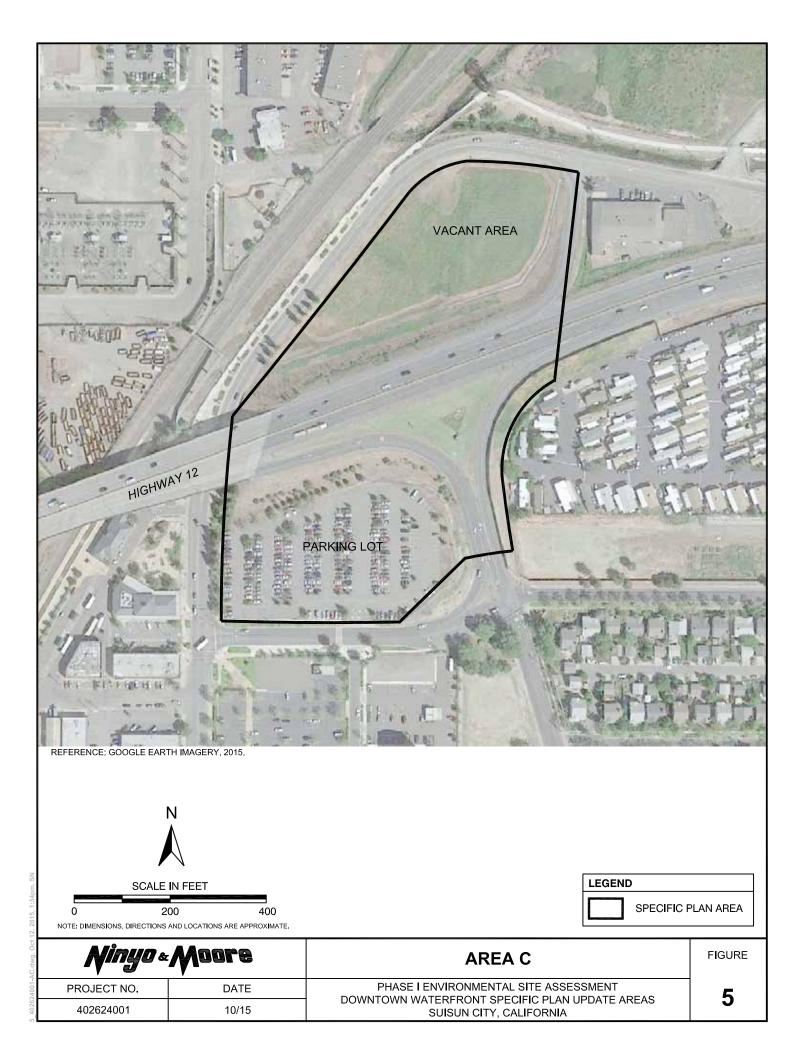


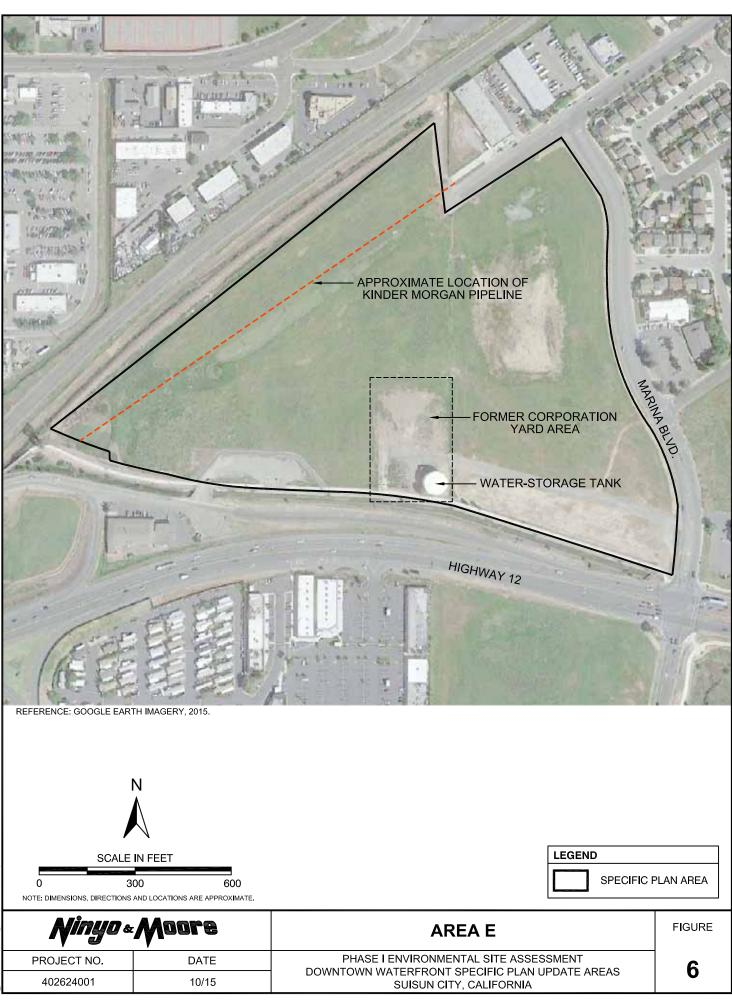
_402624001-SL.dwg, Oct 12, 2015, 3

	MAGERY, 2015.		の人は他には、「「「「」」」」」
SCALE IN 0 1,00 NOTE: DIMENSIONS, DIRECTIONS AN	0 2,000 D LOCATIONS ARE APPROXIMATE.	LEGEND A SPECIFIC P	LAN AREA
Ninyo & PROJECT NO. 402624001	MOORE DATE 10/15	SITE VICINITY PHASE I ENVIRONMENTAL SITE ASSESSMENT DOWNTOWN WATERFRONT SPECIFIC PLAN UPDATE AREAS SUISUN CITY, CALIFORNIA	FIGURE



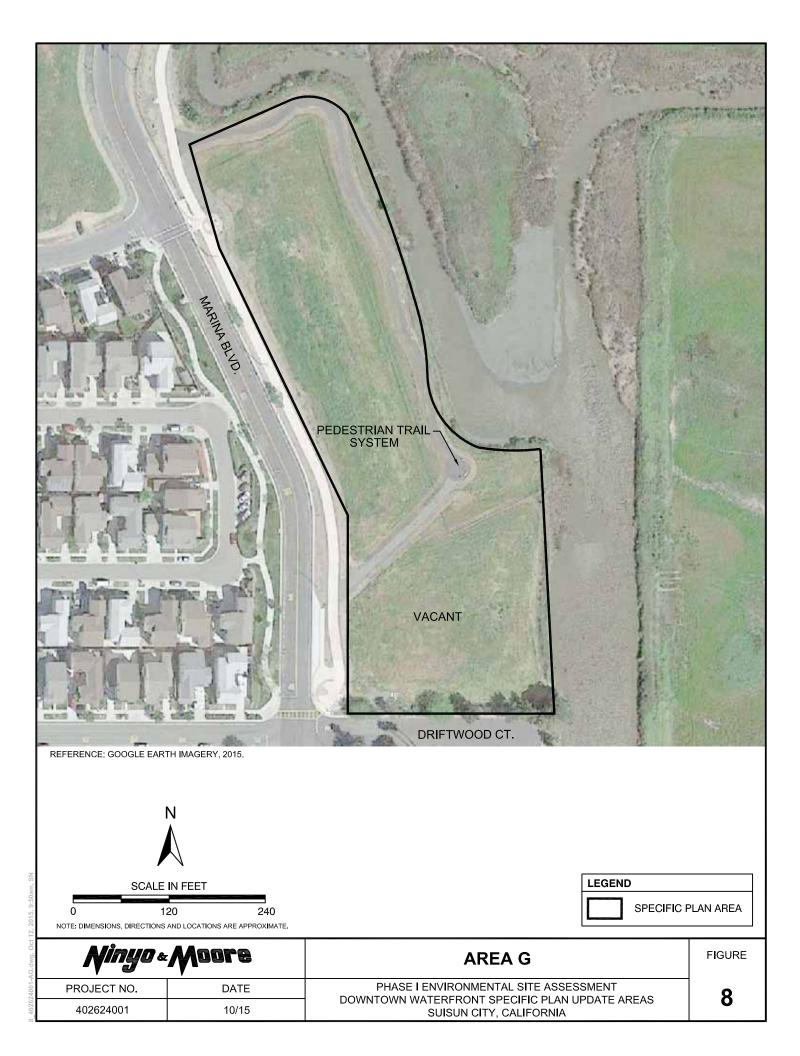


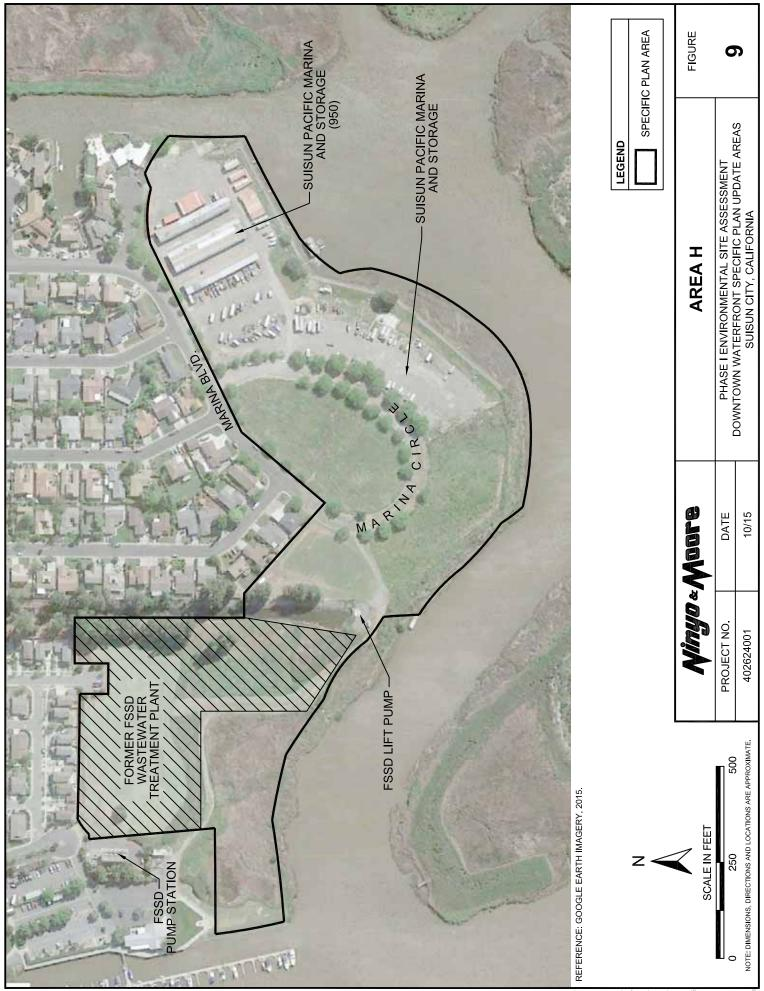


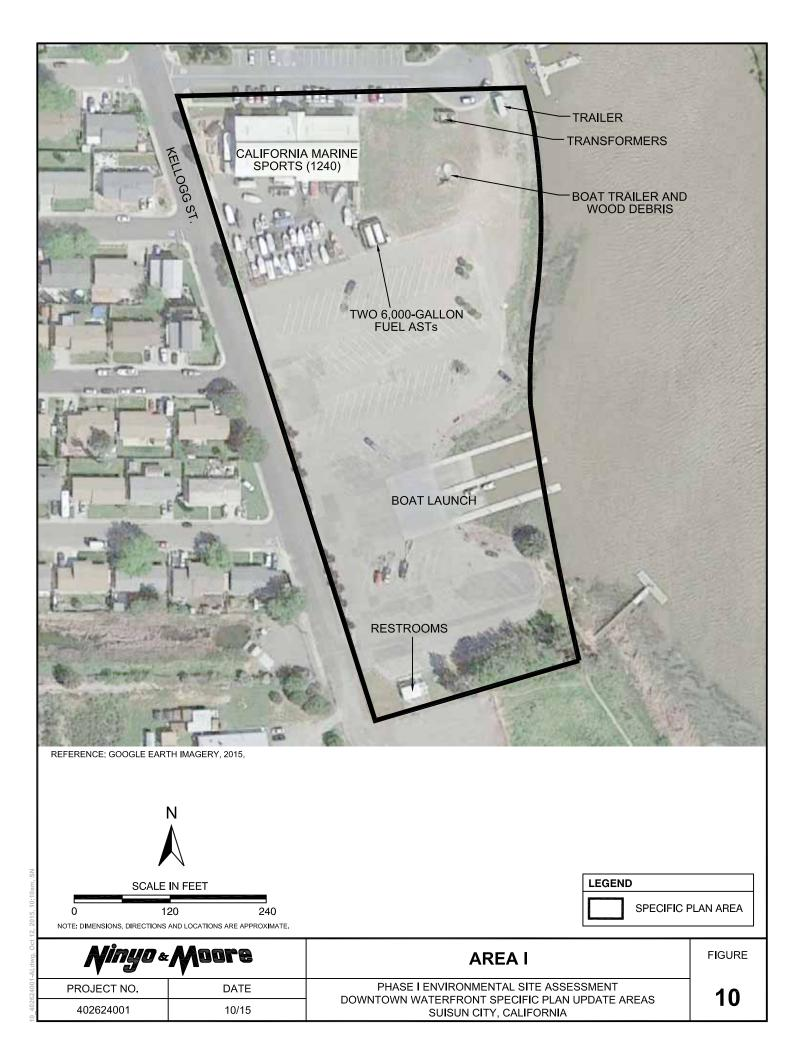


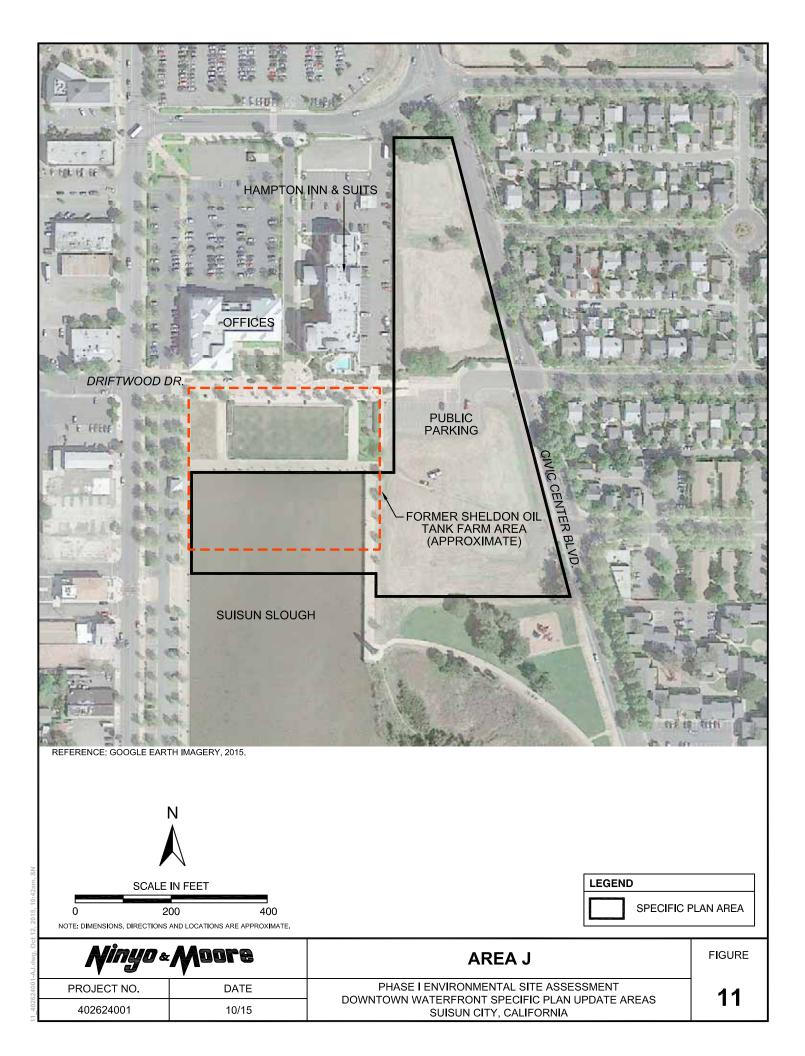
402624001-AE.dwg, Oct 12, 2015, 1:34pr

the second se		
		1
	HIGHWAY 12	884
	TOWER-MOUNTED SIGN	
	MARINA BLVD.	
FIER	TERT	
REFERENCE: GOOGLE EARTH IMAGERY, 2015.		
SCALE IN FEET 0 120 240 NOTE: DIMENSIONS, DIRECTIONS AND LOCATIONS ARE APPROXIMATE.	LEGEND SPECIFIC	PLAN AREA
<i>Ninyo</i> «Moore	AREA F	FIGURE
PROJECT NO. DATE 402624001 10/15	PHASE I ENVIRONMENTAL SITE ASSESSMENT DOWNTOWN WATERFRONT SPECIFIC PLAN UPDATE AREAS SUISUN CITY, CALIFORNIA	7









Appendix A:

RESUMES

RANDY L. WHEELER

SENIOR GEOLOGIST

EDUCATION

B.A., Geology, 1988, California State University, Sacramento

REGISTRATIONS

Certified Environmental Manager 2127 (Nevada)

EXPERIENCE HIGHLIGHTS

Santa Clara Valley Water District **USEPA Brownfield Assessments** Bridge District Infrastructure Project Former Sugar Processing Facility Former Union Pacific Redevelopment Property Multiple Commercial Property Transfer

PROFESSIONAL AFFILIATIONS

Association of Environmental Professionals - Superior California Chapter American Public Works Associated -Sacramento Chapter

As Senior Geologist, Mr. Wheeler conducts Phase I Environmental Site Assessments and assists with the planning and implementation of Phase II soil, soil gas, and groundwater investigations. Past project types have included single-family residential developments, large-scale commercial and industrial facilities, city redevelopment areas, and large scale agricultural lands.

REPRESENTATIVE PROJECT EXPERIENCE

Santa Clara Valley Water District (SCVWD), Linear Phase I Environmental Site Assessments, Santa Clara County, California: Ninyo & Moore provided environmental services as a subconsultant to Overland, Pacific & Cutler, Inc. on behalf of the SCVWD. As Senior Project Manager, provided project coordination and implementation, field reconnaissance oversight, report preparation and oversight, project invoicing and client interactions. The project consists of conducting Phase I ESAs of approximately 140 properties along Upper Llagas Creek, which the SCVWD is proposed to purchase portions of for implementing flood protection measures.

Moffett Towers, Sunnyvale, California: Project Manager for a Phase I ESA of a 23acre commercially-developed office property. The site was previously part of the "Plant One" facility operated by Lockheed Martin Space Systems Company (LMSSC) property. The LMSSC operated as an aerospace research, fabrication, and manufacturing facility. The intent of the investigation was to identify RECs associated with previous site uses related to the LMSSC facility and the potential impacts to the property. Ninyo & Moore did not identify any RECs associated with the site or the previous LMSSC facility that impacted the on-going or future uses of the site.

Bay Road Commercial Property, Redwood City, California; Managed and conducted a Phase I Site Assessment of an 8,900 square-foot commercial property which was previously occupied by Federal Circuits, which manufactured printed circuit boards. Federal used and stored hazardous materials and chemicals, including, but not limited to, ammonium hydroxide, sodium hydroxide, sulfuric acid, copper sulfate, sodium persulfate, solder strip with hydrogen peroxide, and solvent-based screening wash and cleaners. The chemicals were reportedly stored in above-ground tanks and drums inside the building. Wastewater generated during the circuit board manufacturing processes reportedly contained heavy metals and was directed through various subsurface pipes and trenches into a concrete sump for pH adjustment and removal of metals prior to discharge to the sanitary sewer system. The facility was closed and all equipment and chemicals were removed. Chemical-impacted concrete was excavated and removed from the site and a closure letter was issued. The site was redeveloped into a commercial heating and air conditioning business.

Former Media Dimensions Facility, Fremont, California: Project Manager for the completion of a Phase I Environmental Site Assessment of a former compact disc manufacturing facility. Media Dimensions used and stored hazardous materials and chemicals such as sulfuric acid, caustic soda, hydrogen peroxide, nitric acid, sodium hydroxide, and nickel compounds. Wastewater generated during the compact disc manufacturing processes was directed through surface piping into three concrete-lined sumps and into the holding tanks for pH adjustment and removal of metals prior to discharge to the sanitary sewer system. The facility underwent closure activities, which included decontamination of interior surfaces, machines, and tools, removal of residual sludge and wastewater from the treatment system, and collection of subsurface soil samples. The site received a "No Further Action" letter and was subsequently redeveloped into a high-performance, aftermarket automotive components sales and installation facility.



DUANE W. BLAMER, PG MANAGER, ENVIRONMENTAL SCIENCES

EDUCATION

B.S., Geological Sciences, 1983, University of Wisconsin

REGISTRATIONS

PG 6913 (California)

EXPERIENCE HIGHLIGHTS

Alameda County PWA On-Call Environmental Services Contract City of Oakland PWA On-Call Environmental Services Contract City of Sacramento Environmental Services Manhattan Beach Redevelopment Wood Treatment Plant Assessments Multiple Commercial Property Transfer Murrieta Solvent Release

PROFESSIONAL AFFILIATIONS

National Ground Water Association Groundwater Resources Association Mr. Blamer is a Principal Geologist for Ninyo & Moore. His environmental consulting experience includes managing, coordinating and directing a wide variety of environmental projects comprising numerous property types. Mr. Blamer's experience includes soil and groundwater investigation of a wide range of contaminant types, remediation of soil and groundwater, site history research and data compilation, litigation support and expert witness. He has applied his expertise to properties ranging from residential development to complex, large facilities including operations such as chemical plants and refineries. He has participated in preparation of all document types associated with environmental issues, and regularly participates in strategic development of large proposal efforts.

REPRESENTATIVE PROJECT EXPERIENCE

Alameda County Pu lic Wor s A ency On Call Environmental Ser vices Contract, Alameda County, California: Principal-in-Charge for the ACPWA On-Call Environmental Services contract. The contract extends for four years, and includes a wide range of Environmental and Geotechnical Services, including preparation of Phase I and Phase II Environmental Site Assessments (ESAs), Remedial Action Plans (RAPs), oversight of remediation activities, Hazardous Building Material Surveys (HBMS) and oversight of hazardous material abatement activities.

City of Oa Iand Pu Iic Wor s A ency On Call Environmental Services Contract, Oa Iand, California: Principal-in-Charge for the City of Oakland PWA On-Call Environmental Services contract. The scope of services for the contract includes preparation of Phase I and Phase II Environmental Site Assessments (ESAs), Remedial Action Plans (RAPs), and Soil Management Plans (SMPs).

City of Sacramento Environmental Services: Principal-in-Charge for a contract with the City of Sacramento and the Redevelopment Agency of the City of Sacramento for Environmental Site Assessment and Remediation Services. The City has been awarded three EPA Brownfields Assessment Grants and will use these funds to conduct Phase I and Phase II ESAs and remediation services for locations targeted by the City.

Oa Iand Unified School District, Downtown Campus, Oa Iand, Califor nia: Provided Principal-level oversight for this project, which involved working closely with the Department of Toxic Substances Control (DTSC) in preparing a Preliminary Site Investigation, Supplemental Site Investigation, and Remedial Action Plan for investigation and remediation of metal and petroleum impacted soil on the site property. The plan development for this site is the construction of two intermediate schools and an administrative building for the Oakland Unified School District.

Revere Copper and Brass, Commerce, California: Initially assigned as the principal field geologist for this project responsible for preparation and implementation of a Remedial Investigation (RI) work plan pursuant to a Consent Order from the DTSC. Assigned overall management of the project and client subsequent to completing the RI, including agency representation and negotiation. The project continued through the Feasibility Study (FS) and Remedial Action



DUANE W. BLAMER, PG

PAGE OF

REPRESENTATIVE PROJECT EXPERIENCE (CONTINUED)

Plan (RAP) stages, including an extensive Health Risk Assessment. The site was impacted by a variety of substances including metals, volatile organic compounds (VOCs), polychlorinated byphenols (PCBs) and various types of hydrocarbons. Both soil and groundwater were impacted as well portions of the facility structure. Upon acceptance of the RAP site remediation was implemented, which consisted of significant site excavation, removal of waste storage units, partial demolition of site structures, and decontamination of the facility interior. Subsequently coordinated and obtained site closure from the DTSC. A "No Action" ruling was obtained for groundwater. Provided litigation support to the site owner subsequent to site closure in support of cost recovery from their insurers. Provided several depositions pursuant to this matter which ultimately led to settlement of the claim.

Solvent Release Assessment, Murrieta, California: Lead Consultant for a soil and groundwater investigation of Perchloroethylene (PCE) release from a dry cleaning facility in a shopping center. Work was conducted on behalf of the property owner. The soil investigation consisted of soil gas survey and subsurface soil sampling to help define the vertical and lateral extent of impact. Groundwater investigation involved the placement of temporary well screens to help define the lateral extent of impact to groundwater. Based on the findings of the investigations a Corrective Action Plan (CAP) was prepared to address remediation of soil and groundwater and subsequently submitted to the Riverside County Department of Environmental Health for approval. The CAP proposed the use of dual-phase extraction, and provided a recommendation for conducting further investigation to confirm that PCE had not migrated vertically into deeper aguifers. The CAP was initiated subsequent to agency approval.

Chevron Oil Stora e Facility, Manhattan Beach, California: Initially assigned as field geologist to carry out investigation of soil and groundwater, and air quality of site structures in support of redeveloping a 190-acre former crude oil storage facility into a high-end housing development. Remained with the project through its entire 15-year history through progressively more responsible roles including Senior Geologist, Project Manager and ultimately Lead Consultant. The site was identified on the California State Superfund List. Initial investigations focused on obtaining agency approval to allow development to proceed. The goal of subsequent investigations was to obtain delisting of the site from the Superfund List. Because of plans to develop the property for residential use over several years it had high-profile visibility within the community, and had the involvement of several state and local agencies including the California Department of Health Services (now the DTSC), the City Office of Manhattan Beach, the Manhattan Beach Fire Department, the Department of Real Estate, and the Regional Water Quality Control Board. Coordination with these multiple agencies posed a significant challenge to the project. Ultimately, both goals were achieved through extensive investigations and some remediation, which involved soil removal. A "No Action" ruling was obtained for groundwater. As a preventative measure against the accumulation of methane within site structures six vapor extraction systems were installed throughout the site. Subsequently went on to be the key technical person in litigation support. Provided several depositions and provided expert witness in a court hearing.

Trammel Crow Commercial Property Transfer, Various US: Lead Consultant for a large property transaction involving 90+ commercial and industrial properties. Properties were leased to tenants that conducted a wide range of business operations. Initial services included providing Phase I Assessments on all properties. Findings of the Phase I program led to Phase II Assessments on many of the properties including subsurface soil and groundwater, lead, asbestos, and regulatory compliance issues. The project included assessment of whether tenants were in compliance with lease agreements relative to environmental items. Several of the properties had open environmental issues with regulatory agencies. Monitoring and remediation were conducted to satisfy regulatory agency requirements for closure of outstanding issues. The project required coordination and mobilization of resources throughout several states in the south and west for a period of approximately one year.

Toyota Motor, Lon Beach, California: Project Manager for subsurface investigation of an automobile assembly facility. The investigation was conducted as part of a due diligence study on behalf of the property owner. The intent of the investigation was to identify the extent of environmental liabilities prior to putting the property on the market. The property was bordered by other industrial properties, and chemical product pipelines traversed the site subsurface. An important aspect of the project was to differentiate between impacts caused by the subject property and those resulting from surrounding properties and site easements. The investigations identified several issues that were related to offsite releases, thereby limiting the environmental liability associated with site property owner.



RANDY L. WHEELER

SENIOR GEOLOGIST

EDUCATION

B.A., Geology, 1988, California State University, Sacramento

REGISTRATIONS

Certified Environmental Manager 2127 (Nevada)

EXPERIENCE HIGHLIGHTS

Santa Clara Valley Water District **USEPA Brownfield Assessments** Bridge District Infrastructure Project Former Sugar Processing Facility Former Union Pacific Redevelopment Property Multiple Commercial Property Transfer City of West Sacramento RDA

PROFESSIONAL **AFFILIATIONS**

Association of Environmental Professionals -Superior California Chapter

As Senior Geologist, Mr. Wheeler conducts Phase I Environmental Site Assessments and assists with the planning and implementation of Phase II soil, soil gas, and groundwater investigations. Past project types have included single-family residential developments, large-scale commercial and industrial facilities, city redevelopment areas, and large scale agricultural lands.

REPRESENTATIVE PROJECT EXPERIENCE

Santa Clara Valley Water District (SCVWD), Linear Phase I Environmental Site Assessments, Santa Clara County, California: Ninyo & Moore provided environmental services as a subconsultant to Overland, Pacific & Cutler, Inc. on behalf of the SCVWD. As Senior Project Manager, provided project coordination and implementation, field reconnaissance oversight, report preparation and oversight, project invoicing and client interactions. The project consists of conducting Phase I ESAs of approximately 140 properties along Upper Llagas Creek, which the SCVWD is proposed to purchase portions of for implementing flood protection measures.

Former Union Pacific Redevelopment Property, West Sacramento, California: Project Manager for a Phase I Site Assessment of an 8.8-acre Union Pacific Railroad property. The intent of the investigation was to support the redevelopment of the property into residential development known as Ironworks at the Triangle. Components of the Phase I Site Assessment included characterization of the former railroad tracks, including the removal of the railroad slag ballast, and metals contaminated soil associated with the railroad tracks.

Port of Sacramento Collateral Property West Sacramento, California: Managed and conducted a Phase I Site Assessment on 240 acres of partially developed/undeveloped land for the City of West Sacramento Redevelopment Agency. The developed portions of the site included the W.G. Stone navigational Locks, Government owned land, and waterfront areas. The Stone Lock District consists of over 200 acres of publicly-owned waterfront property with 4 miles of continuous, direct waterfront. The investigation was conducted as part of a due diligence study on behalf of the Redevelopment Agency.

Former Spec les Su ar Facility, Woodland, California: Project Manager for the completion of a Phase I Environmental Site Assessment of a former sugar processing facility. The investigation was conducted as part of a due diligence to identify environmental liabilities prior to purchasing the property. Planned redevelopment activities included reclaiming several acres of the waste lime fields and demolishing portions of the processing facility. Mr. Wheeler compiled a list of Recognized Environmental Conditions that warranted resolution or further assessment. Two of these issues related to the prior use, and questionable abandonment, of seven previous fuel underground storage tanks. A Phase II subsurface assessment of the former UST area was completed and identified residual petroleum hydrocarbon impacts to soil and groundwater. Further Phase II assessment activities of the former UST areas were completed. A No Further Action Report was submitted to the Regional Water Quality Control Board for closure.

Stoc ton Waterfront Brownfield Redevelopment, Stoc ton, California: Managed the Phase I Environmental Site Assessment of a former industrial property for a local developer. The assessment identified several areas of potential contamination. The resulting follow up investigations are being managed by the City of Stockton under the direction of the California Regional Water Quality Control Board. Site assessment and remediation activities are being coordinated under U.S. EPA grant funding.



Experience | Quality | Commitment

RANDY L. WHEELER PAGE OF

REPRESENTATIVE PROJECT EXPERIENCE (continued)

Brownfields Assessment Grant Study, City of West Sacramento, California: Managed and conducted assessments on over 290 parcels located in the City's central corridor, West Capitol Avenue, as part of the City's revitalization efforts of this area. The resulting Area Wide Assessment report has won the praise of both the Client and the USEPA for its format, content, and layout that documented the environmental conditions of these parcels. The City established as a priority updating the current land uses and perceived image of West Capitol Avenue from an outdated and outmoded highway commercial boulevard to a vibrant and modern central business district.

Brid e District Grant Pro ram, West Sacramento, California: Managed the environmental work of this project, which was part of a \$23 million Proposition 1C Infill Incentive Grant awarded to the City of West Sacramento. Services included conducting an Environmental Conditions Assessment (ECA), Phase II soil sampling, and reviewing various soil/groundwater/dust management plans that were used by follow-on contractors during the roadway construction activities. This waterfront redevelopment area encompasses 125 net developable acres bounded by the Sacramento River on the east, former S.R. 275 on the north and U.S.50/Business 80 Capital City Freeway on the south. The purpose of the ECA was to evaluate the proposed Bridge District street alignment corridors for possible surface and/or subsurface contamination that may have impacted the proposed street alignments. Based on the results of the ECA, follow up Phase II investigations were recommended at six areas. The purpose of the Phase II sampling was to provide a screening-level assessment of potentially contaminated soil and/or groundwater sites identified during the ECA that may be encountered during construction of infrastructure improvements. Phase II soil sampling was conducted in six areas. Results of the Phase II sampling resulted in Area-specific cleanup goals for the contaminants of concern. A detailed Soil and Dust Management Plan was prepared for two of the six areas.

Community Wide Assessment West Capitol Avenue West End: Project Manager for the implementation of the Community Wide Assessment for West Capitol Avenue. Responsibilities included managing and implementing a USEPA Brownfield Assessment Grant, which included conducting a Community Wide Assessment of approximately 133 individual parcels within the study area. Services included compiling a list of street addresses provided by the City of West Sacramento, cross referencing the provided addresses with their respective Assessor's Parcel Number (APN), and the APN-listed property address for the respective parcel number, in order to identify which parcels were within the "Study Area" boundary. The parcel inventory database was the basis for conducting the Community Wide Assessment. Based on the parcel inventory, Mr. Wheeler conducted the Community Wide Assessment and performed all site reconnaissance fieldwork, historical research, agency database research, and color photography of each parcel. Site-specific data, along with historical research information was compiled into various data tables. Specific sites were ranked according to redevelopment potential, degree of suspected contamination, and environmental condition.

C Street, West Sacramento, California: Project Manager for the completion of a Phase I Environmental Site Assessment/All Appropriate Inquires Report (AAI) of the 422-424 C Street property for the City of West Sacramento Grants and Community Development Department. Results of the AAI report revealed the site was initially developed for use as residential property and then re-developed for use as an automobile service station sometime prior to 1950. The AAI also noted that four USTs were removed from the site in 1987. Although the site is considered "closed" by Yolo County, no soil or groundwater samples were collected at the time the USTs were removed. Given the historical use of the site as an automotive repair facility, a Phase II environmental site assessment was conducted to assess the soil and groundwater from beneath the removed USTs, investigate two existing automobile lifts to assess if the soil beneath and around the lifts has been impacted by hydraulic fluid contamination, and, collect soil samples from beneath and around an oil/water separator to evaluate the presence of waste oil contamination. The Phase II sampling was conducted in accordance with an approved Sampling and Analysis Plan (SAP). The results of the Phase II investigation indicated detectable levels of petroleum hydrocarbons, and metals below regulatory limits. Based on these findings, no further action was recommended.



Appendix B:

SITE PHOTOGRAPHS



View of central portion of Area A, facing northeast.



View of gravel piles located in the central portion of Area A, facing northeast.



View of northern side of Area A towards the vicinity of the removed waste oil tank associated with the former school, facing northeast.



View of southern portion of Area A, facing south.



Area B- Platinum Party Rentals located at 301 Spring Street, facing southeast.



Area B- View of the Family Cookie Company at 302 Spring Street, facing north.



Area B- T.O.E Performance Products, 211 Driftwood Drive.



Area B- 201-211 Benton Court. Businesses include Extreme Cyclez and Kyrons Body Shop.



Area B- 201-211 Benton Court. Business include Extreme Cyclez and Kyrons Body Shop.



Area B- 221-229 Benton Court. Businesses include Right-Eye Brewing, Clear Image Signs, and Hitman Pest Control.



Area B- Hi-Tech Auto at 237 Benton Court.



Area B- 241 Benton Court - Golden West Electrical.



Area B- 247 Benton Court - Konni Construction.



Area B- 263 Benton Court - Suisun Roofing Supply storage yard.



Area B- 263 Benton Court - Suisun Roofing Supply storage yard showing area of removed 2,000 gallon UST.



Area B- 263-269 Benton Court. 263 Benton Court is used as an office for Suisun Roofing Supply located at 260 Benton Court.



Area B- Suisun Roofing Supply located at 260 Benton Court.



Area B- Outdoor storage for Suisun Roofing Supply.



Area B- 526 School Street. Former Sheldon Oil Company Truck Wash facility, facing south.



Area B- View of the west side of 228-303 Travis Court, facing north. Many of the tenant spaces are vacant.



Area B- View of the east side of 228-303 Travis Court, facing south. Many of the tenant spaces are vacant.



Area B- West side of 233-247 Travis Court.



Area B- East (front) side of 233-247 Travis Court, facing north.



View of the parking lot located in the southern portion of Area C.




View of the parking lot located in the southern portion of Area C.



View of the northern, vacant area located in the northern portion of Area C, facing southwest.



View of the northern, vacant area located in the northern portion of Area C, facing east.



Area E - View of the remnant water-storage tank and small building located at the former Corporation Yard portion of Area E.



Area E - View of the remnant water-storage tank and small building located at the former Corporation Yard portion of Area E.



View of the central portion of Area E, facing north.



View of the southern portion of Area E, facing west.



View of the northern portion of Area E, facing west. Note the Kinder Morgan pipeline placard.



View of the northern portion of Area E, facing west.



View looking west along the southern portion of Area F.



View looking northwest towards the central portion of Area F.



View looking north along the eastern portion of Area F.



View looking north across the southern portion of Area G.



View looking north across the western portion of Area G.



View looking northeast across the eastern portion of Area G.



View looking north across the western portion of Area G.



Looking southeast across the former Fairfield-Suisun Sewer District (FSSD) Wastewater Treatment Plant (WWTP) located in the northwestern portion of Area H.



Looking at a FSSD lift-pump station located in the southwestern portion of Area H.



Looking at a FSSD lift-pump station located in the southwestern portion of Area H.



View looking along the southwestern portion of Area H, facing northwest.




View looking northwest towards the former FSSD WWPT, in the western portion of Area H.




View looking north towards the former FSSD WWPT, in the western portion of Area H.



View looking northeast across the central portion of Area H. This area consists of undeveloped land.



950 Marina Circle - Suisun Pacific Marina & Storage located in the northeastern portion of Area H.



950 Marina Circle - Suisun Pacific Marina & Storage located in the northeastern portion of Area H.



950 Marina Circle - Suisun Pacific Marina & Storage located in the northeastern portion of Area H.



950 Marina Circle - Suisun Pacific Marina & Storage located in the northeastern portion of Area H.



View looking southwest across the northeastern corner of the site. The Suisun boat launch and parking lot are visible in the background.



Two 6,000-gallon ASTs for fueling dock located at the adjacent boat dock. Tanks are located just southeast of the California Marine Sports building at 1240 Kellogg Street.



Boat serving at California Marine Sports, 1240 Kellogg Street.



Boat launch.



Boat trailer/vehicle parking lot.



Northern portion of Area J, facing north. Civic Center Boulevard is visible on the right.



Public parking lot in central portion of Area J.



Southern portion of Area J, facing north. Civic Center Boulevard is visible on the left.



Suisun Slough and promenade, facing west. This area was the location of the former Sheldon Oil Company tank farm.



Suisun Slough and promenade, facing west. This area was the location of the former Sheldon Oil Company tank farm.

Appendix C:

ENVIRONMENTAL DATA RESOURCES (EDR) RADIUS MAP REPORT

Downtown Waterfront Specific Plan

Main Street Suisun City, CA 94585

Inquiry Number: 4389976.2s August 21, 2015

EDR Summary Radius Map Report



6 Armstrong Road, 4th floor Shelton, CT 06484 Toll Free: 800.352.0050 www.edrnet.com

TABLE OF CONTENTS

SECTION

PAGE

Executive Summary	ES1
Overview Map	2
Detail Map	3
Map Findings Summary	4
Map Findings	7
Orphan Summary	31
Government Records Searched/Data Currency Tracking	GR-1

GEOCHECK ADDENDUM

Physical Setting Source Addendum	A-1
Physical Setting Source Summary	A-2
Physical Setting SSURGO Soil Map	A-6
Physical Setting Source Map	A-10
Physical Setting Source Map Findings	A-12
Physical Setting Source Records Searched	PSGR-1

Thank you for your business. Please contact EDR at 1-800-352-0050 with any questions or comments.

Disclaimer - Copyright and Trademark Notice

This Report contains certain information obtained from a variety of public and other sources reasonably available to Environmental Data Resources, Inc. It cannot be concluded from this Report that coverage information for the target and surrounding properties does not exist from other sources. NO WARRANTY EXPRESSED OR IMPLIED, IS MADE WHATSOEVER IN CONNECTION WITH THIS REPORT. ENVIRONMENTAL DATA RESOURCES, INC. SPECIFICALLY DISCLAIMS THE MAKING OF ANY SUCH WARRANTIES, INCLUDING WITHOUT LIMITATION, MERCHANTABILITY OR FITNESS FOR A PARTICULAR USE OR PURPOSE. ALL RISK IS ASSUMED BY THE USER. IN NO EVENT SHALL ENVIRONMENTAL DATA RESOURCES, INC. BE LIABLE TO ANYONE, WHETHER ARISING OUT OF ERRORS OR OMISSIONS, NEGLIGENCE, ACCIDENT OR ANY OTHER CAUSE, FOR ANY LOSS OF DAMAGE, INCLUDING, WITHOUT LIMITATION, SPECIAL, INCIDENTAL, CONSEQUENTIAL, OR EXEMPLARY DAMAGES. ANY LIABILITY ON THE PART OF ENVIRONMENTAL DATA RESOURCES, INC. IS STRICTLY LIMITED TO A REFUND OF THE AMOUNT PAID FOR THIS REPORT. Purchaser accepts this Report "AS IS". Any analyses, estimates, ratings, environmental risk levels or risk codes provided in this Report are provided for illustrative purposes only, and are not intended to provide, nor should they be interpreted as providing any facts regarding, or prediction or forecast of, any environmental risk for any property. Only a Phase I Environmental Sit Assessment performed by an environmental professional can provide information regarding the environmental risk for any property. Additionally, the information provided in this Report is not to be construed as legal advice.

Copyright 2015 by Environmental Data Resources, Inc. All rights reserved. Reproduction in any media or format, in whole or in part, of any report or map of Environmental Data Resources, Inc., or its affiliates, is prohibited without prior written permission.

EDR and its logos (including Sanborn and Sanborn Map) are trademarks of Environmental Data Resources, Inc. or its affiliates. All other trademarks used herein are the property of their respective owners.

A search of available environmental records was conducted by Environmental Data Resources, Inc (EDR). The report was designed to assist parties seeking to meet the search requirements of EPA's Standards and Practices for All Appropriate Inquiries (40 CFR Part 312), the ASTM Standard Practice for Environmental Site Assessments (E 1527-13) or custom requirements developed for the evaluation of environmental risk associated with a parcel of real estate.

TARGET PROPERTY INFORMATION

ADDRESS

MAIN STREET SUISUN CITY, CA 94585

COORDINATES

Latitude (North):	38.2368000 - 38° 14' 12.48"
Longitude (West):	122.0356000 - 122° 2' 8.16"
Universal Tranverse Mercator:	Zone 10
UTM X (Meters):	584401.8
UTM Y (Meters):	4232322.5
Elevation:	7 ft. above sea level

USGS TOPOGRAPHIC MAP ASSOCIATED WITH TARGET PROPERTY

Target Property:	TP
Source:	U.S. Geological Survey
Target Property:	N
Source:	U.S. Geological Survey

AERIAL PHOTOGRAPHY IN THIS REPORT

Portions of Photo from:	20120522
Source:	USDA

Target Property Address: MAIN STREET SUISUN CITY, CA 94585

Click on Map ID to see full detail.

MAP ID	SITE NAME	ADDRESS	DATABASE ACRONYMS	RELATIVE ELEVATION	DIST (ft. & mi.) DIRECTION
1	A.D. RITCHIE ALL CAL	209 MAIN ST	UST, SWEEPS UST	Higher	1 ft.
2	R & D BODYWORX	50 MAIN ST # B,C,D	UST	Higher	1 ft.
3	SHELDON OIL COMPANY	426 MAIN ST	LUST, UST	Higher	1 ft.
A4	SUISUN ROOFING SUPPL	260 BENTON CT	UST	Higher	1 ft.
A5	WILLIAM BOWMAN ARCHI	263 BENTON CT	UST	Higher	1 ft.
B6	ED'S BOAT HARBOR	922 KELLOGG ST # A	UST	Higher	1 ft.
7	FRY PROPERTIES	705 WEST ST	UST	Higher	1 ft.
8	UNION PACIFIC RAILRO	110 CORDELIA RD	LUST, UST, CHMIRS	Higher	1 ft.
C 9	SUISUN CITY REDEVELO	700 MAIN ST	UST	Higher	1 ft.
10	FAIRFIELD-SUISUN WAS	755 CIVIC CENTER BLV	UST	Lower	1 ft.
C11	SOLANO MOSQUITO ABAT	714 MAIN ST	UST, SWEEPS UST	Higher	1 ft.
B12	PAULS BOAT HARBOR	1010 KELLOGG ST	HIST CORTESE, LUST, UST, HIST UST	Higher	1 ft.
13	ARCO WOOD PRODUCTS	1212 KELLOGG ST	UST, SWEEPS UST	Higher	1 ft.
D14	STROCK PROPERTY	522 MAIN ST	UST, SWEEPS UST	Higher	1 ft.
E15	LONEY PROPERTY CITY	1112 KELLOGG ST	LUST, UST	Higher	1 ft.
E16	KOCH PROPERTY	1116 KELLOGG ST	UST, SWEEPS UST	Higher	1 ft.
D17	MANCE PROPERTY	501 MAIN ST	UST	Higher	1 ft.
18	ARCO #83087	299 MARINA BLVD	UST, SWEEPS UST	Higher	204, 0.039, NNE
19	UNION LIQUOR FOOD	400 UNION AVE	UST	Higher	411, 0.078, NNW
F20	SOLANO COUNTY CO-GEN	500 UNION AVE # B	UST	Higher	688, 0.130, NNW
F21	SOLANO COUNTY LAW &	500 UNION AVE	UST	Higher	688, 0.130, NNW
F22	SOLANO COUNTY JAIL	500 UNION AVE # A	UST	Higher	688, 0.130, NNW
F23	SOLANO COUNTY HALL O	530 UNION AVE	UST	Higher	763, 0.145, NNW
24	HOUGHTEN RENTALS	748 N TEXAS ST	UST, SWEEPS UST	Higher	777, 0.147, North
25	KEN HAGERMANN PERSON	730 BROADWAY ST # R	UST	Higher	794, 0.150, NNW
26	DUNHAM ALLEY UST	821 OHIO ST	UST	Higher	846, 0.160, NW
27	SOLANO COUNTY GARAGE	447 TEXAS ST	LUST, UST	Higher	980, 0.186, NNW
28	FERRARI PROPERTY	505 JEFFERSON ST	UST	Higher	991, 0.188, NNW
29	SOLANO COUNTY OLD CO	580 TEXAS ST	UST	Higher	1293, 0.245, NNW
30	PG&E	725 MISSOURI ST	UST, SWEEPS UST	Higher	1310, 0.248, NNW

TARGET PROPERTY SEARCH RESULTS

The target property was not listed in any of the databases searched by EDR.

SURROUNDING SITES: SEARCH RESULTS

Surrounding sites were identified in the following databases.

Elevations have been determined from the USGS Digital Elevation Model and should be evaluated on a relative (not an absolute) basis. Relative elevation information between sites of close proximity should be field verified. Sites with an elevation equal to or higher than the target property have been differentiated below from sites with an elevation lower than the target property.

Page numbers and map identification numbers refer to the EDR Radius Map report where detailed data on individual sites can be reviewed.

Sites listed in **bold italics** are in multiple databases.

Unmappable (orphan) sites are not considered in the foregoing analysis. UST: A review of the UST list, as provided by EDR, and dated 06/15/2015 has revealed that there are 30 UST sites within approximately 0.25 miles of the target property.

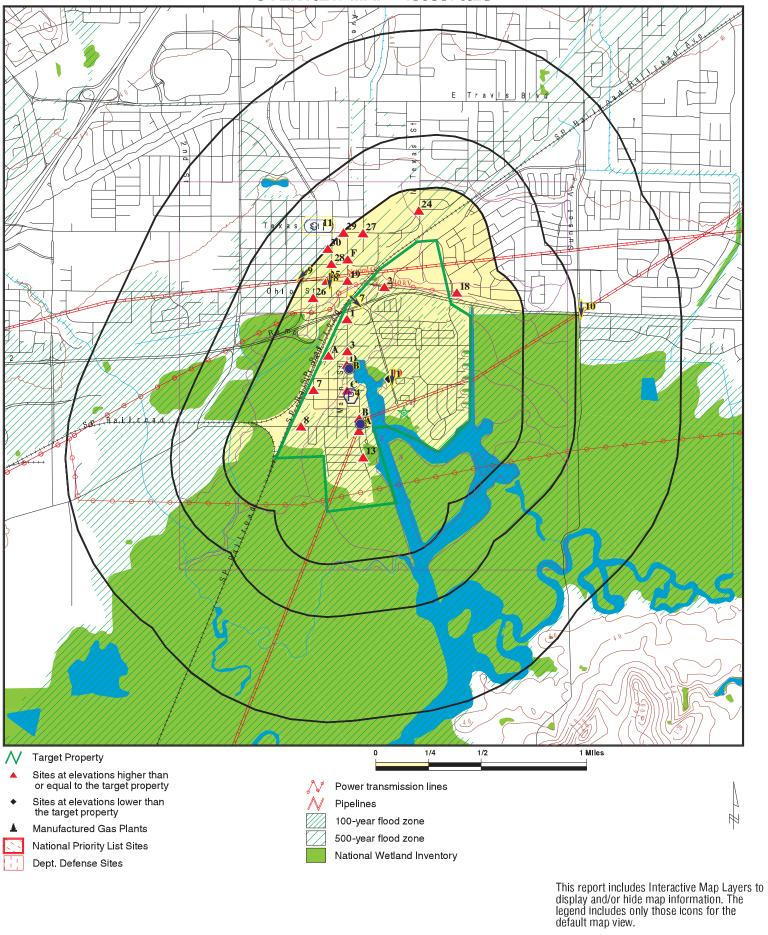
Equal/Higher Elevation	Address	Direction / Distance	Map ID	Page
A.D. RITCHIE ALL CAL Facility Id: 40010 Facility Status: I	209 MAIN ST	0 - 1/8 (0.000 mi.)	1	7
R & D BODYWORX Facility Id: 40197 Facility Status: I	50 MAIN ST # B,C,D	0 - 1/8 (0.000 mi.)	2	7
SHELDON OIL COMPANY Facility Id: 40005 Facility Status: I	426 MAIN ST	0 - 1/8 (0.000 mi.)	3	7
SUISUN ROOFING SUPPL Facility Id: 40168 Facility Status: I	260 BENTON CT	0 - 1/8 (0.000 mi.)	A4	7
WILLIAM BOWMAN ARCHI Facility Id: 40002 Facility Status: I	263 BENTON CT	0 - 1/8 (0.000 mi.)	A5	8
ED'S BOAT HARBOR Facility Id: 40023 Facility Status: I	922 KELLOGG ST # A	0 - 1/8 (0.000 mi.)	B6	8
FRY PROPERTIES Facility Id: 40214 Facility Status: I	705 WEST ST	0 - 1/8 (0.000 mi.)	7	8
UNION PACIFIC RAILRO Facility Id: 40007 Facility Status: I	110 CORDELIA RD	0 - 1/8 (0.000 mi.)	8	8
SUISUN CITY REDEVELO Facility Id: 400788 Facility Status: I	700 MAIN ST	0 - 1/8 (0.000 mi.)	C9	9
SOLANO MOSQUITO ABAT	714 MAIN ST	0 - 1/8 (0.000 mi.)	C11	9

Facility Id: 40006 Facility Id: 40025				
Facility Status: I				
PAULS BOAT HARBOR Facility Id: 40008 Facility Status: I	1010 KELLOGG ST	0 - 1/8 (0.000 mi.)	B12	9
ARCO WOOD PRODUCTS Facility Id: 40022 Facility Status: I	1212 KELLOGG ST	0 - 1/8 (0.000 mi.)	13	10
STROCK PROPERTY Facility Id: 40020 Facility Status: I	522 MAIN ST	0 - 1/8 (0.000 mi.)	D14	10
<i>LONEY PROPERTY CITY</i> Facility Id: 40024 Facility Status: I	1112 KELLOGG ST	0 - 1/8 (0.000 mi.)	E15	10
<i>KOCH PROPERTY</i> Facility Id: 40021 Facility Status: I	1116 KELLOGG ST	0 - 1/8 (0.000 mi.)	E16	11
MANCE PROPERTY Facility Id: 40004 Facility Status: I	501 MAIN ST	0 - 1/8 (0.000 mi.)	D17	11
ARCO #83087 Facility Id: 40016 Facility Status: A Facility Id: 40016	299 MARINA BLVD	NNE 0 - 1/8 (0.039 mi.)	18	11
UNION LIQUOR FOOD Facility Id: 30137 Facility Status: I	400 UNION AVE	NNW 0 - 1/8 (0.078 mi.)	19	12
SOLANO COUNTY CO-GEN Facility Id: 30123 Facility Status: I	500 UNION AVE # B	NNW 1/8 - 1/4 (0.130 mi.)	F20	12
SOLANO COUNTY LAW & Facility Id: 30120	500 UNION AVE	NNW 1/8 - 1/4 (0.130 mi.)	F21	12
SOLANO COUNTY JAIL Facility Id: 30120 Facility Status: A	500 UNION AVE # A	NNW 1/8 - 1/4 (0.130 mi.)	F22	12
SOLANO COUNTY HALL O Facility Id: 300903 Facility Status: I	530 UNION AVE	NNW 1/8 - 1/4 (0.145 mi.)	F23	12
HOUGHTEN RENTALS Facility Id: 30049 Facility Status: I	748 N TEXAS ST	N 1/8 - 1/4 (0.147 mi.)	24	13
KEN HAGERMANN PERSON Facility Id: 30046 Facility Status: I	730 BROADWAY ST # R	NNW 1/8 - 1/4 (0.150 mi.)	25	13
DUNHAM ALLEY UST Facility Id: 301435 Facility Status: I	821 OHIO ST	NW 1/8 - 1/4 (0.160 mi.)	26	13
SOLANO COUNTY GARAGE	447 TEXAS ST	NNW 1/8 - 1/4 (0.186 mi.)	27	13

Facility Id: 30071 Facility Status: I Facility Status: A Facility Id: 30071		NINIA/ 1/0 _ 1/4 /0 199	20	14
FERRARI PROPERTY Facility Id: 30135 Facility Status: I	505 JEFFERSON ST	NNW 1/8 - 1/4 (0.188 mi.)	28	14
SOLANO COUNTY OLD CO Facility Id: 30072 Facility Id: 30142 Facility Status: I	580 TEXAS ST	NNW 1/8 - 1/4 (0.245 mi.)	29	14
PG&E Facility Id: 30136 Facility Status: I	725 MISSOURI ST	NNW 1/8 - 1/4 (0.248 mi.)	30	14
Lower Elevation	Address	Direction / Distance	Map ID	Page
FAIRFIELD-SUISUN WAS Facility Id: 40018 Facility Status: I	755 CIVIC CENTER BLV	0 - 1/8 (0.000 mi.)	10	9

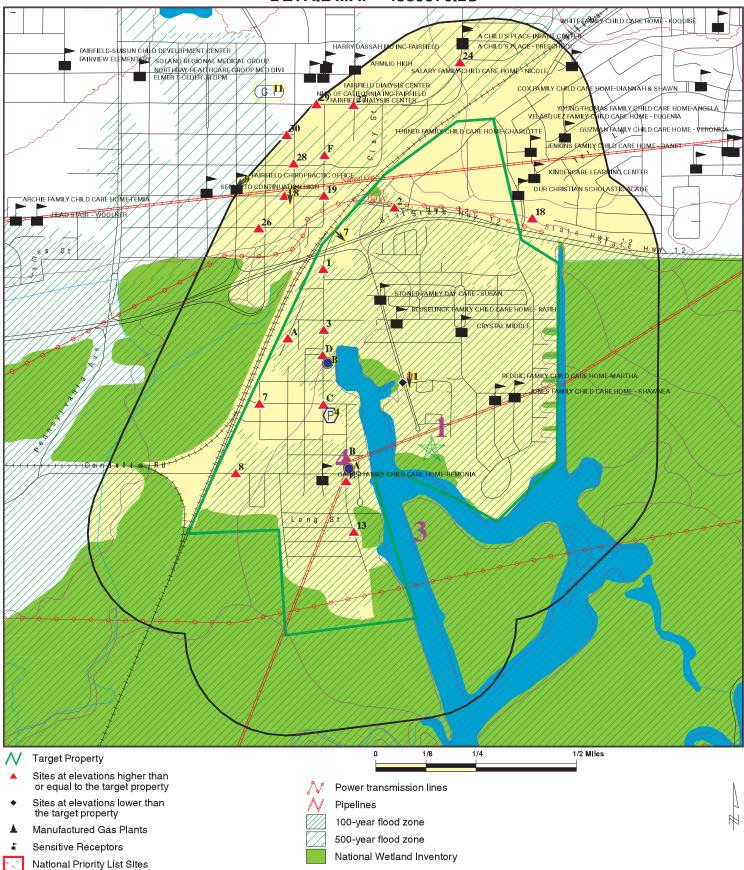
Count: 5 records.		ORPHAN SUMMARY		
City	EDR ID	Site Name	Site Address	Zip Database(s)
FAIRFIELD FAIRFIELD SOLANO SUISUN CITY	S101482540 S101482527 1015732789 S107616299 S109689874	 \$101482540 INTERSTATE 80 AND SUISUN VALLEY RO \$101482527 EXPLOSIVE TECHNOLOGY, INC \$1015732789 IT CORP MONTEZUMA FAC \$107616299 CHEVRON PIPELINE \$109689874 TONNESEN PET CEMETERY 	INTERSTATE 80 & SUISUN VALLEY EXPLOSIVE TECHNOLOGY ROAD & HI LITTLE HONKER BAY RD & COLLINS COUNTY WIDE-SOLANO 1/2 MI S OF HWY 12 ON SCALLY R	94533 ENVIROSTOR 94533 ENVIROSTOR 94533 RENVIROSTOR 94533 RCRA-TSDF, CERC-NFRAP, CORRA 2020 COR ACTION 94533 LUST SWF/LF, Financial Assurance

OVERVIEW MAP - 4389976.2S



ADDRESS:	Main Street	CONTACT: INQUIRY #:	Ninyo & Moore Randy Wheeler 4389976.2s August 21, 2015 12:38 pm
LAT/LONG:		DATE:	

DETAIL MAP - 4389976.2S



Dept. Defense Sites

This report includes Interactive Map Layers to display and/or hide map information. The legend includes only those icons for the default map view.

SITE NAME:	Downtown Waterfront Specific Plan
ADDRESS:	Main Street
	Suisun City CA 94585
LAT/LONG:	38.2368 / 122.0356

INQUIRY #: 4389976.2s DATE: August 21, 2015 12:42 pm Copyright © 2015 EDR. Inc. © 2010 Telk Atlas Rel. 07/2009.

CLIENT: Ninyo & Moore CONTACT: Randy Wheeler

MAP FINDINGS SUMMARY

Database	Search Distance (Miles)	Target Property	< 1/8	1/8 - 1/4	1/4 - 1/2	1/2 - 1	> 1	Total Plotted
STANDARD ENVIRONMENTAL RECORDS								
Federal NPL site list								
NPL	TP		NR	NR	NR	NR	NR	0
Proposed NPL NPL LIENS	TP TP		NR NR	NR NR	NR NR	NR NR	NR NR	0 0
Federal Delisted NPL sit	te list							
Delisted NPL	TP		NR	NR	NR	NR	NR	0
Federal CERCLIS list								
CERCLIS	TP		NR	NR	NR	NR	NR	0
FEDERAL FACILITY	TP		NR	NR	NR	NR	NR	0
Federal CERCLIS NFRA	P site List							
CERC-NFRAP	TP		NR	NR	NR	NR	NR	0
Federal RCRA CORRAC	TS facilities li	st						
CORRACTS	TP		NR	NR	NR	NR	NR	0
Federal RCRA non-COR	RACTS TSD f	acilities list						
RCRA-TSDF	TP		NR	NR	NR	NR	NR	0
Federal RCRA generator	rs list							
RCRA-LQG	TP		NR	NR	NR	NR	NR	0
RCRA-SQG RCRA-CESQG	TP TP		NR NR	NR NR	NR NR	NR NR	NR NR	0 0
Federal institutional con engineering controls reg								
US ENG CONTROLS	TP		NR	NR	NR	NR	NR	0
US INST CONTROL LUCIS	TP TP		NR NR	NR NR	NR NR	NR NR	NR NR	0 0
Federal ERNS list	IF		INIT	INIT	INIT	INIT	INIT	0
ERNS	TP		NR	NR	NR	NR	NR	0
			INIT	INIT	INIT		INIT	0
State- and tribal - equiva	TP							0
RESPONSE			NR	NR	NR	NR	NR	0
State- and tribal - equiva)						0
ENVIROSTOR State and tribal landfill a			NR	NR	NR	NR	NR	0
solid waste disposal site								
SWF/LF	TP		NR	NR	NR	NR	NR	0
State and tribal leaking	storage tank l	ists						
LUST	TP		NR	NR	NR	NR	NR	0

MAP FINDINGS SUMMARY

Database	Search Distance (Miles)	Target Property	< 1/8	1/8 - 1/4	1/4 - 1/2	1/2 - 1	> 1	Total Plotted
SLIC INDIAN LUST	TP TP		NR NR	NR NR	NR NR	NR NR	NR NR	0 0
State and tribal register	ed storage ta	nk lists						
UST AST INDIAN UST FEMA UST	0.250 TP TP TP		19 NR NR NR	11 NR NR NR	NR NR NR NR	NR NR NR NR	NR NR NR NR	30 0 0 0
State and tribal volunta	ry cleanup sit	es						
VCP	TP		NR	NR	NR	NR	NR	0
State and tribal Brownfi	ields sites							
BROWNFIELDS	TP		NR	NR	NR	NR	NR	0
ADDITIONAL ENVIRONME	NTAL RECORD	<u>s</u>						
Local Brownfield lists								
US BROWNFIELDS	TP		NR	NR	NR	NR	NR	0
Local Lists of Landfill / Waste Disposal Sites	Solid							
ODI WMUDS/SWAT	TP TP		NR NR	NR NR	NR NR	NR NR	NR NR	0 0
Local Lists of Hazardou Contaminated Sites	s waste /							
US CDL HIST Cal-Sites SCH Toxic Pits CDL US HIST CDL	TP TP TP TP TP TP		NR NR NR NR NR	NR NR NR NR NR NR	NR NR NR NR NR NR	NR NR NR NR NR NR	NR NR NR NR NR	0 0 0 0 0
Local Lists of Registere	d Storage Tai	nks						
HIST UST SWEEPS UST	TP TP		NR NR	NR NR	NR NR	NR NR	NR NR	0 0
Local Land Records								
LIENS 2 LIENS DEED	TP TP TP		NR NR NR	NR NR NR	NR NR NR	NR NR NR	NR NR NR	0 0 0
Records of Emergency	Records of Emergency Release Reports							
CHMIRS LDS MCS SPILLS 90	TP TP TP TP		NR NR NR NR	NR NR NR NR	NR NR NR NR	NR NR NR NR	NR NR NR NR	0 0 0 0
Other Ascertainable Re	cords							
DOT OPS	TP		NR	NR	NR	NR	NR	0

MAP FINDINGS SUMMARY

Database	Search Distance (Miles)	Target Property	< 1/8	1/8 - 1/4	1/4 - 1/2	1/2 - 1	> 1	Total Plotted
DOD ROD	TP TP		NR NR	NR NR	NR NR	NR NR	NR NR	0 0
UMTRA	TP		NR	NR	NR	NR	NR	0
US MINES	TP		NR	NR	NR	NR	NR	0
HIST FTTS	TP		NR	NR	NR	NR	NR	0
ICIS	TP		NR	NR	NR	NR	NR	Õ
PADS	TP		NR	NR	NR	NR	NR	Ő
MLTS	TP		NR	NR	NR	NR	NR	Ō
RADINFO	TP		NR	NR	NR	NR	NR	0
RAATS	TP		NR	NR	NR	NR	NR	0
NPDES	TP		NR	NR	NR	NR	NR	0
UIC	TP		NR	NR	NR	NR	NR	0
Cortese	TP		NR	NR	NR	NR	NR	0
HIST CORTESE	TP		NR	NR	NR	NR	NR	0
CUPA Listings	TP		NR	NR	NR	NR	NR	0
DRYCLEANERS	TP		NR	NR	NR	NR	NR	0
WIP	TP		NR	NR	NR	NR	NR	0
HAZNET	TP		NR	NR	NR	NR	NR	0
SCRD DRYCLEANERS	TP		NR	NR	NR	NR	NR	0
Financial Assurance	TP		NR	NR	NR	NR	NR	0
PROC HWT	TP TP		NR NR	NR NR	NR NR	NR NR	NR NR	0
HWP	TP		NR	NR	NR	NR	NR	0 0
MWMP	TP		NR	NR	NR	NR	NR	0
MINES	TP		NR	NR	NR	NR	NR	0
PEST LIC	TP		NR	NR	NR	NR	NR	0
WASTEWATER PITS	TP		NR	NR	NR	NR	NR	0
COAL ASH EPA	TP		NR	NR	NR	NR	NR	Õ
PCB TRANSFORMER	TP		NR	NR	NR	NR	NR	õ
COAL ASH DOE	TP		NR	NR	NR	NR	NR	0
2020 COR ACTION	TP		NR	NR	NR	NR	NR	0
EDR HIGH RISK HISTORICA	L RECORDS							
EDR Exclusive Records								
EDR MGP	TP		NR	NR	NR	NR	NR	0
EDR US Hist Auto Stat	TP		NR	NR	NR	NR	NR	0
EDR US Hist Cleaners	TP		NR	NR	NR	NR	NR	0
EBIY 00 That Oldalicia								0
EDR RECOVERED GOVERN	MENT ARCHI	/ES						
Exclusive Recovered Govt. Archives								
RGA LUST	TP		NR	NR	NR	NR	NR	0
RGALF	TP		NR	NR	NR	NR	NR	0
- Totals		0	19	11	0	0	0	30

NOTES:

TP = Target Property

NR = Not Requested at this Search Distance

Sites may be listed in more than one database

Map ID	MAI	P FINDINGS		
Direction Distance Elevation	Site		Database(s)	EDR ID Number EPA ID Number
1 < 1/8 1 ft.	A.D. RITCHIE ALL CAL ELECT. 209 MAIN ST SUISUN CITY, CA 94585		UST SWEEPS UST	U003641423 N/A
Relative: Higher	Click here for full text details UST Facility Status: Inactive Facility Id: 40010			
	SWEEPS UST Comp Number: 40010			
2 < 1/8 1 ft.	R & D BODYWORX 50 MAIN ST # B,C,D SUISUN CITY, CA 94585		UST	U004136843 N/A
Relative: Higher	Click here for full text details UST Facility Status: Inactive Facility Id: 40197			
3 < 1/8 1 ft.	SHELDON OIL COMPANY 426 MAIN ST SUISUN CITY, CA 94585		LUST UST	U003641419 N/A
Relative: Higher	Click here for full text details LUST Facility Status: Case Closed Facility Id: 48-0134 date9: 10/18/1995			
	UST Facility Status: Inactive Facility Id: 40005			
A4 < 1/8 1 ft.	SUISUN ROOFING SUPPLY INC 260 BENTON CT SUISUN CITY, CA 94585		UST	U003641434 N/A
Relative: Higher	Click here for full text details UST Facility Status: Inactive Facility Id: 40168			

Map ID	MAP FINDINGS		
Direction Distance Elevation	Site	Database(s)	EDR ID Number EPA ID Number
A5 < 1/8	WILLIAM BOWMAN ARCHITECTURAL 263 BENTON CT SUISUN CITY, CA 94585	UST	U003641417 N/A
1 ft.	Click here for full text details		
Relative: Higher	UST Facility Status: Inactive Facility Id: 40002		
B6	ED'S BOAT HARBOR 922 KELLOGG ST # A	UST	U004136833 N/A
< 1/8 1 ft.	SUISUN CITY, CA 94585		
Relative: Higher	Click here for full text details UST Facility Status: Inactive Facility Id: 40023		
7 < 1/8 1 ft.	FRY PROPERTIES 705 WEST ST SUISUN CITY, CA 94585	UST	U003641436 N/A
Relative: Higher	Click here for full text details UST Facility Status: Inactive Facility Id: 40214		
8 < 1/8 1 ft.	UNION PACIFIC RAILROAD 110 CORDELIA RD SUISUN CITY, CA 94585	LUST UST CHMIRS	U003700413 N/A
Relative: Higher	Click here for full text details LUST Facility Id: 40007 Facility Status: I		
	UST Facility Status: Inactive Facility Id: 40007		
	CHMIRS OES Incident Number: 4-4688		

Map ID	MAP FINDINGS	1	
Direction Distance Elevation	Site	 Database(s)	EDR ID Number EPA ID Number
C9 < 1/8 1 ft.	SUISUN CITY REDEVELOPMENT, MAIN STREET 700 MAIN ST SUISUN CITY, CA 94585	UST	U004107939 N/A
Relative: Higher	Click here for full text details UST Facility Status: Inactive Facility Id: 400788		
10 < 1/8 1 ft.	FAIRFIELD-SUISUN WASTEWATER PUMP-CIVIC 755 CIVIC CENTER BLVD SUISUN CITY, CA 94585	UST	U004013991 N/A
Relative: Lower	Click here for full text details UST Facility Status: Inactive Facility Id: 40018		
C11 < 1/8 1 ft.	SOLANO MOSQUITO ABATEMENT 714 MAIN ST SUISUN CITY, CA 94585	UST SWEEPS UST	U003641420 N/A
Relative: Higher	Click here for full text details UST Facility Status: Inactive Facility Id: 40006 Facility Id: 40025		
	SWEEPS UST Comp Number: 40006		
B12 < 1/8 1 ft.	PAULS BOAT HARBOR 1010 KELLOGG ST SUISUN CITY, CA 94585	HIST CORTESE LUST UST HIST UST	U001598666 N/A
Relative: Higher	Click here for full text details HIST CORTESE Reg Id: 48-0205		
	LUST Facility Id: 40008 Status: Completed - Case Closed Global Id: T0609500192 Facility Status: I Click here to access the California GeoTracker records for this facility		

Map ID Direction	MAP FINDINGS		
Distance Elevation	Site	Database(s)	EDR ID Number EPA ID Number
	PAULS BOAT HARBOR (Continued)		U001598666
	Facility Status: Inactive Facility Id: 40008		
	HIST UST Facility Id: 00000019716		
13	ARCO WOOD PRODUCTS		U003641430
< 1/8 1 ft.	1212 KELLOGG ST SUISUN CITY, CA 94585	SWEEPS UST	N/A
Relative:	<u>Click here for full text details</u> UST		
Higher	Facility Status: Inactive Facility Id: 40022		
	SWEEPS UST Comp Number: 40022		
D14	STROCK PROPERTY 522 MAIN ST	UST SWEEPS UST	U003895700 N/A
< 1/8 1 ft.	SUISUN CITY, CA 94585		
Relative:	Click here for full text details		
Higher	UST Facility Status: Inactive Facility Id: 40020		
	SWEEPS UST Comp Number: 40020		
E15	LONEY PROPERTY CITY OF SUISUN 1112 KELLOGG ST	LUST UST	U003641432 N/A
< 1/8 1 ft.	SUISUN CITY, CA 94585	031	N/A
Relative: Higher	Click here for full text details		
nighei	LUST Facility Status: Case Closed		
	Facility Id: 48-0235 Facility Id: 40024		
	Status: Completed - Case Closed Global Id: T0609500219 Facility Status: I date9: 2/7/1995		

Click here to access the California GeoTracker records for this facility

L.

Map ID	MAP FINDINGS		
Direction Distance Elevation	۲	Database(s)	EDR ID Number EPA ID Number
	LONEY PROPERTY CITY OF SUISUN (Continued) Facility Status: Inactive Facility Id: 40024		U003641432
E16 < 1/8 1 ft.	KOCH PROPERTY 1116 KELLOGG ST SUISUN CITY, CA 94585	UST SWEEPS UST	U003641429 N/A
Relative: Higher	Click here for full text details UST Facility Status: Inactive Facility Id: 40021		
	SWEEPS UST Comp Number: 40021		
D17 < 1/8 1 ft.	MANCE PROPERTY 501 MAIN ST SUISUN CITY, CA 94585	UST	U003729122 N/A
Relative: Higher	Click here for full text details UST Facility Status: Inactive Facility Id: 40004		
18 NNE < 1/8 0.039 mi. 204 ft.	ARCO #83087 299 MARINA BLVD SUISUN CITY, CA 94585	UST SWEEPS UST	U003113159 N/A
Relative: Higher	Click here for full text details UST Facility Status: Active Facility Id: 40016 Facility Id: 40016 SWEEPS UST		
	Status: A		

Tank Status: A Comp Number: 40016

Map ID Direction	MAP FINDINGS		
Distance	Site	Database(s)	EDR ID Number EPA ID Number
19 NNW < 1/8 0.078 mi. 411 ft. Relative: Higher	UNION LIQUOR FOOD 400 UNION AVE FAIRFIELD, CA 94533 Click here for full text details UST Facility Status: Inactive Facility Id: 30137	UST	U003641400 N/A
F20 NNW 1/8-1/4 0.130 mi. 688 ft.	SOLANO COUNTY CO-GEN 500 UNION AVE # B FAIRFIELD, CA 94533	UST	U004136845 N/A
Relative: Higher	Click here for full text details UST Facility Status: Inactive Facility Id: 30123		
F21 NNW 1/8-1/4 0.130 mi. 688 ft.	SOLANO COUNTY LAW & JUSTICE 500 UNION AVE FAIRFIELD, CA 94533	UST	U003641390 N/A
Relative: Higher	Click here for full text details UST Facility Id: 30120		
F22 NNW 1/8-1/4 0.130 mi.	SOLANO COUNTY JAIL 500 UNION AVE # A FAIRFIELD, CA 94533	UST	U004136844 N/A
688 ft. Relative: Higher	Click here for full text details UST Facility Status: Active Facility Id: 30120		
F23 NNW 1/8-1/4 0.145 mi. 763 ft.	SOLANO COUNTY HALL OF JUSTICE 530 UNION AVE FAIRFIELD, CA 94533	UST	U004136847 N/A
Relative: Higher	Click here for full text details UST Facility Status: Inactive Facility Id: 300903		

Map ID		MAP FINDINGS		
Direction Distance Elevation	Site		Database(s)	EDR ID Number EPA ID Number
24 North 1/8-1/4 0.147 mi. 777 ft.	HOUGHTEN RENTALS 748 N TEXAS ST FAIRFIELD, CA 94533		UST SWEEPS UST	U003139240 N/A
777 ft. Relative: Higher	Click here for full text deta	<u>ls</u>		
	SWEEPS UST Comp Number: 30049			
25 NNW 1/8-1/4 0.150 mi.	KEN HAGERMANN PERSON 730 BROADWAY ST # R FAIRFIELD, CA 94533	AL GARAGE	UST	U004136854 N/A
794 ft. Relative: Higher	Click here for full text deta UST Facility Status: Inactive Facility Id: 30046	<u>ls</u>		
26 NW 1/8-1/4 0.160 mi. 846 ft.	DUNHAM ALLEY UST 821 OHIO ST FAIRFIELD, CA 94533		UST	U004014001 N/A
Relative: Higher	Click here for full text deta	<u>ls</u>		
27 NNW 1/8-1/4 0.186 mi. 980 ft.	SOLANO COUNTY GARAGE 447 TEXAS ST FAIRFIELD, CA 94533		LUST UST	U003641367 N/A
Relative: Higher	Click here for full text deta LUST Facility Status: Case Close Facility Id: 48-0211 Facility Id: 30071 Status: Completed - Case (Clobal Id: T0609500198	I		

Click here to access the California GeoTracker records for this facility

Global Id: T0609500198 Facility Status: I date9: 9/23/2003

Map ID	MAP FINDINGS		
Direction Distance Elevation	Site	Database(s)	EDR ID Number EPA ID Number
	SOLANO COUNTY GARAGE (Continued) Facility Status: Inactive Facility Id: 30071 Facility Id: 30071		U003641367
28 NNW 1/8-1/4 0.188 mi.	FERRARI PROPERTY 505 JEFFERSON ST FAIRFIELD, CA 94533	UST	U004014006 N/A
991 ft. Relative: Higher	Click here for full text details UST Facility Status: Inactive Facility Id: 30135		
29 NNW 1/8-1/4 0.245 mi. 1293 ft.	SOLANO COUNTY OLD COURTHOUSE 580 TEXAS ST FAIRFIELD, CA 94533	UST	U003981330 N/A
Relative: Higher	Click here for full text details UST Facility Status: Inactive Facility Id: 30072 Facility Id: 30142		
30 NNW 1/8-1/4 0.248 mi. 1310 ft.	PG&E 725 MISSOURI ST FAIRFIELD, CA 94533	UST SWEEPS UST	U003641399 N/A
Relative: Higher	Click here for full text details		

Facility Status: Inactive Facility Id: 30136

SWEEPS UST

Comp Number: 30136

GOVERNMENT RECORDS SEARCHED / DATA CURRENCY TRACKING

st	Acronym	Full Name	Government Agency	Gov Date	Arvl. Date	Active Date
₹ 0	AST	Aboveground Petroleum Storage Tank Facilities	California Environmental Protection Agency	08/01/2009	09/10/2009	10/01/2009
A C	BROWNFIELDS	Considered Brownfieds Sites Listing	State Water Resources Control Board	06/08/2015	06/09/2015	07/10/2015
A O	CDL	Clandestine Drug Labs	Department of Toxic Substances Control	12/31/2014	03/10/2015	03/18/2015
A O	CHMIRS	California Hazardous Material Incident Report System	Office of Emergency Services	06/15/2015	07/28/2015	08/03/2015
A O	CORTESE	"Cortese" Hazardous Waste & Substances Sites List	CAL EPA/Office of Emeraency Information	06/24/2015	06/26/2015	07/14/2015
A O	DEED		DTSC and SWRCB	06/08/2015	06/09/2015	07/14/2015
A O	DRYCLEANERS	Cleaner Facilities	Department of Toxic Substance Control	02/18/2015	02/20/2015	03/12/2015
A C	ENVIROSTOR	EnviroStor Database	Department of Toxic Substances Control	05/04/2015	05/05/2015	05/14/2015
Q	Financial Assurance 1	Financial Assurance Information Listing	Department of Toxic Substances Control	04/30/2015	05/01/2015	05/13/2015
CA	Financial Assurance 2	Financial Assurance Information Listing	California Integrated Waste Management Board	05/18/2015	05/22/2015	06/05/2015
СA	HAZNET	Facility and Manifest Data	California Environmental Protection Agency	12/31/2013	10/15/2014	11/19/2014
СA	HIST CAL-SITES	Calsites Database	Department of Toxic Substance Control	08/08/2005	08/03/2006	08/24/2006
A C	HIST CORTESE	Hazardous Waste & Substance Site List	Department of Toxic Substances Control	04/01/2001	01/22/2009	04/08/2009
A O	HIST UST	Hazardous Substance Storage Container Database	State Water Resources Control Board	10/15/1990	01/25/1991	02/12/1991
A C	HWP	EnviroStor Permitted Facilities Listing	Department of Toxic Substances Control	05/26/2015	05/28/2015	06/05/2015
A O	HWT	Registered Hazardous Waste Transporter Database	Department of Toxic Substances Control	07/13/2015	07/14/2015	08/03/2015
A C	LDS	Land Disposal Sites Listing	State Water Qualilty Control Board	06/15/2015	06/17/2015	07/14/2015
СA	LIENS	Environmental Liens Listing	Department of Toxic Substances Control	06/11/2015	06/16/2015	07/14/2015
СA	LUST	Geotracker's Leaking Underground Fuel Tank Report	State Water Resources Control Board	06/15/2015	06/17/2015	07/14/2015
СA	LUST REG 1	Active Toxic Site Investigation	California Regional Water Quality Control Boa	02/01/2001	02/28/2001	03/29/2001
Ч	LUST REG 2	Fuel Leak List	California Regional Water Quality Control Boa	09/30/2004	10/20/2004	11/19/2004
Ч	LUST REG 3	Leaking Underground Storage Tank Database	California Regional Water Quality Control Boa	05/19/2003	05/19/2003	06/02/2003
A C	LUST REG 4	Underground Storage Tank Leak List	California Regional Water Quality Control Boa	09/07/2004	09/07/2004	10/12/2004
Ч	LUST REG 5	Leaking Underground Storage Tank Database	California Regional Water Quality Control Boa	07/01/2008	07/22/2008	07/31/2008
Ч	LUST REG 6L	Leaking Underground Storage Tank Case Listing	California Regional Water Quality Control Boa	09/09/2003	09/10/2003	10/07/2003
A C	LUST REG 6V	Leaking Underground Storage Tank Case Listing	California Regional Water Quality Control Boa	06/07/2005	06/07/2005	06/29/2005
A C	LUST REG 7	Leaking Underground Storage Tank Case Listing	California Regional Water Quality Control Boa	02/26/2004	02/26/2004	03/24/2004
A C	LUST REG 8	Leaking Underground Storage Tanks	California Regional Water Quality Control Boa	02/14/2005	02/15/2005	03/28/2005
A O	LUST REG 9	Leaking Underground Storage Tank Report	California Regional Water Quality Control Boa	03/01/2001	04/23/2001	05/21/2001
A C	MCS	Military Cleanup Sites Listing	State Water Resources Control Board	06/15/2015	06/17/2015	07/14/2015
CA	MINES	Mines Site Location Listing	Department of Conservation	06/15/2015	06/17/2015	07/14/2015
Ч	MWMP	Medical Waste Management Program Listing	Department of Public Health	05/07/2015	06/09/2015	07/14/2015
СA	NPDES	NPDES Permits Listing	State Water Resources Control Board	05/18/2015	05/20/2015	06/11/2015
A C	PEST LIC	Pesticide Regulation Licenses Listing	Department of Pesticide Regulation	06/07/2015	06/10/2015	07/14/2015
A C	PROC	Certified Processors Database	Department of Conservation	06/15/2015	06/17/2015	07/14/2015
Ч	RESPONSE	State Response Sites	Department of Toxic Substances Control	05/04/2015	05/05/2015	05/14/2015
A C	RGA LF		Department of Resources Recycling and Recover		07/01/2013	01/13/2014
A C	RGA LUST	Recovered Government Archive Leaking Underground Storage Tan	State Water Resources Control Board		07/01/2013	12/30/2013
СA	SCH	School Property Evaluation Program	Department of Toxic Substances Control	05/04/2015	05/05/2015	05/14/2015
Ч	SLIC	Statewide SLIC Cases	State Water Resources Control Board	06/15/2015	06/17/2015	07/14/2015
СA	SLIC REG 1	Active Toxic Site Investigations	California Regional Water Quality Control Boa	04/03/2003	04/07/2003	04/25/2003
Ч	SLIC REG 2	Spills, Leaks, Investigation & Cleanup Cost Recovery Listing	Regional Water Quality Control Board San Fran	09/30/2004	10/20/2004	11/19/2004
A C	SLIC REG 3	Spills, Leaks, Investigation & Cleanup Cost Recovery Listing	California Regional Water Quality Control Boa	05/18/2006	05/18/2006	06/15/2006
Q	SLIC REG 4	Spills, Leaks, Investigation & Cleanup Cost Recovery Listing	Region Water Quality Control Board Los Angele	11/17/2004	11/18/2004	01/04/2005
A O	SLIC REG 5	Spills, Leaks, Investigation & Cleanup Cost Recovery Listing	Regional Water Quality Control Board Central	04/01/2005	04/05/2005	04/21/2005
A O	REG	SLIC Sites	California Regional Water Quality Control Boa	09/07/2004	09/07/2004	10/12/2004
CA	SLIC REG 6V	Spills, Leaks, Investigation & Cleanup Cost Recovery Listing	Regional Water Quality Control Board, Victorv	05/24/2005	05/25/2005	06/16/2005

<u>U</u>
CKIN
TRA
NCY
JRRE
A CL
DAT
ECORDS SEARCHED / DATA CURRENCY TH
ARCH
SE/
DRD
N
ENT
ERNMEN'
OVE
G

st	Acronym	Full Name	Government Agency	Gov Date	Arvl. Date	Active Date
₹ 0	SLIC REG 7	SLIC List	California Regional Quality Control Board, Co	11/24/2004	11/29/2004	01/04/2005
Ч С	SLIC REG 8	Spills, Leaks, Investigation & Cleanup Cost Recovery Listing	California Region Water Quality Control Board	04/03/2008	04/03/2008	04/14/2008
A C	SLIC REG 9	Spills, Leaks, Investigation & Cleanup Cost Recovery Listing	California Regional Water Quality Control Boa	09/10/2007	09/11/2007	09/28/2007
A C	SPILLS 90	SPILLS90 data from FirstSearch	FirstSearch	06/06/2012	01/03/2013	02/22/2013
A C	SWEEPS UST	SWEEPS UST Listing	State Water Resources Control Board	06/01/1994	07/07/2005	08/11/2005
A C	SWF/LF (SWIS)	Solid Waste Information System	Department of Resources Recvcling and Recover	05/18/2015	05/20/2015	06/05/2015
A C	TOXIC PITS	Toxic Pits Cleanup Act Sites	State Water Resources Control Board	07/01/1995	08/30/1995	09/26/1995
A C	UIC	UIC Listing	Deaprtment of Conservation	11/19/2014	12/15/2014	01/29/2015
S	UST	Active UST Facilities	SWRCB	06/15/2015	06/17/2015	07/06/2015
A C	UST MENDOCINO	Mendocino County UST Database	Department of Public Health	09/23/2009	09/23/2009	10/01/2009
GA	VCP	Voluntary Cleanup Program Properties	Department of Toxic Substances Control	05/04/2015	05/05/2015	05/14/2015
GA	WASTEWATER PITS	Oil Wastewater Pits Listing	RWQCB, Central Valley Region	04/15/2015	04/17/2015	06/23/2015
Ч С	WIP	Well Investigation Program Case List	Los Angeles Water Quality Control Board	07/03/2009	07/21/2009	08/03/2009
СA	WMUDS/SWAT	Waste Management Unit Database	State Water Resources Control Board	04/01/2000	04/10/2000	05/10/2000
SU	2020 COR ACTION	2020 Corrective Action Program List	Environmental Protection Agency	04/22/2013	03/03/2015	03/09/2015
SU	BRS	Biennial Reporting System	EPA/NTIS	12/31/2011	02/26/2013	04/19/2013
SU	CERCLIS	Comprehensive Environmental Response, Compensation, and Liab	EPA	10/25/2013	11/11/2013	02/13/2014
SU	CERCLIS-NFRAP	CERCLIS No Further Remedial Action Planned	EPA	10/25/2013	11/11/2013	02/13/2014
SU	COAL ASH DOE	Steam-Electric Plant Operation Data	Department of Energy	12/31/2005	08/07/2009	10/22/2009
SU	COAL ASH EPA	Coal Combustion Residues Surface Impoundments List	Environmental Protection Agency	07/01/2014	09/10/2014	10/20/2014
SU	CORRACTS	Corrective Action Report	EPA	03/10/2015	03/31/2015	06/11/2015
SU	DOD	Department of Defense Sites	NSGS	12/31/2005	11/10/2006	01/11/2007
SU	DOT OPS	Incident and Accident Data	Department of Transporation, Office of Pipeli	07/31/2012	08/07/2012	09/18/2012
SU	Delisted NPL	National Priority List Deletions	EPA	03/26/2015	04/08/2015	06/22/2015
SU	EDR MGP	EDR Proprietary Manufactured Gas Plants	EDR, Inc.			
ns	EDR US Hist Auto Stat	EDR Exclusive Historic Gas Stations	EDR. Inc.			
ns	EDR US Hist Cleaners	EDR Exclusive Historic Drv Cleaners	EDR. Inc.			
ŝ	FRNS	Fmergency Response Notification System	National Response Center, United States Coast	03/30/2015	03/31/2015	06/02/2015
0	EEDERAL FACILITY	Federal Facility Site Information listing	Environmental Protection Agency	03/26/2015	04/08/2015	06/11/2015
S II		Federal and Indian I ands	LIS Geological Survey	12/31/2005	02/06/2006	01/11/2007
	FEMA LIST	Inderground Storage Tank Listing		01/01/2010	02/16/2010	04/12/2010
nsu SU	HIST FTTS	FIFRA/TSCA Tracking System Administrative Case Listing	Environmental Protection Agency	10/19/2006	03/01/2007	04/10/2007
ns SU	HIST FTTS INSP	FIFRA/TSCA Tracking System Inspection & Enforcement Case Lis	Environmental Protection Agency	10/19/2006	03/01/2007	04/10/2007
SU	ICIS	Integrated Compliance Information System	Environmental Protection Agency	01/23/2015	02/06/2015	03/09/2015
SU	INDIAN LUST R1	Leaking Underground Storage Tanks on Indian Land	EPA Region 1	02/03/2015	04/30/2015	06/22/2015
SU	INDIAN LUST R10	Leaking Underground Storage Tanks on Indian Land	EPA Region 10	02/03/2015	02/12/2015	03/13/2015
SU	INDIAN LUST R4	Leaking Underground Storage Tanks on Indian Land	EPA Region 4	09/30/2014	03/03/2015	03/13/2015
SU	INDIAN LUST R5	Leaking Underground Storage Tanks on Indian Land	EPA, Region 5	04/30/2015	05/29/2015	06/22/2015
SU	INDIAN LUST R6	Leaking Underground Storage Tanks on Indian Land	EPA Region 6	03/17/2015	05/01/2015	06/22/2015
SU	INDIAN LUST R7	Leaking Underground Storage Tanks on Indian Land	EPA Region 7	03/30/2015	04/28/2015	06/22/2015
SU	INDIAN LUST R8	Leaking Underground Storage Tanks on Indian Land	EPA Region 8	04/30/2015	05/05/2015	06/22/2015
SU	INDIAN LUST R9	Leaking Underground Storage Tanks on Indian Land	Environmental Protection Agency	01/08/2015	01/08/2015	02/09/2015
SU	INDIAN UST R1	Underground Storage Tanks on Indian Land	EPA, Region 1	02/03/2015	04/30/2015	06/22/2015
SU	INDIAN UST R10	Underground Storage Tanks on Indian Land	EPA Region 10	05/06/2015	05/19/2015	06/22/2015
SU	INDIAN UST R4	Underground Storage Tanks on Indian Land	EPA Region 4	09/30/2014	03/03/2015	03/13/2015
SU	INDIAN UST R5	Underground Storage Tanks on Indian Land	EPA Region 5	04/30/2015	05/26/2015	06/22/2015
SU	INDIAN UST R6	Underground Storage Tanks on Indian Land	EPA Region 6	03/17/2015	05/01/2015	06/22/2015

GOVERNMENT RECORDS SEARCHED / DATA CURRENCY TRACKING

09/23/2014 11/25/2014 01/29/2015 05/05/2015 05/05/2015 05/05/2015 05/22/2015
05/28/2015 03/31/2015 03/26/2015 10/15/1991 06/30/1985
nmission Agency
of the Navy ulatory Commission al Protection Agency
Department of the Navy Nuclear Regulatory Commission EPA EPA Environmental Protection Agency EPA
Department o Nuclear Regu EPA EPA Environmenta EPA
Depar Nucle EPA EPA EPA EDA rovir
stern em atabase
Land Use Control Information System Material Licensing Tracking System National Priority List Federal Superfund Liens Open Dump Inventory PCB Activity Database System
Land Use Control Information Syste Material Licensing Tracking System National Priority List Federal Superfund Liens Open Dump Inventory PCB Activity Database System PCB Transformer Redistration Datal
and L ateria ation edera pen [CB A
≝≥:
: E
LIENS 2 CERCLA Lien Information

T RECORDS SEARCHED / DATA CURRENCY TRACKING
RENCY
TA CUR
ED / DA
SEARCHI
ORDS S
ENT REC
VERNME
09

첪	t Acronym	Full Name	Government Agency	Gov Date Arvl. Date Active Date
	Oil/Gas Pipelines Source: PennWell Corporation Telephone: 281-546-1505 Petroleum Bundle (Crude Oil, R Gases (Miscellaneous)). This map incl is provided on a best effort basi its fitness for any particular purp	/Gas Pipelines Source: PennWell Corporation Telephone: 281-546-1505 Petroleum Bundle (Crude Oil, Refined Products, Petrochemicals, Gas Liquids (LPG/NGL), and Specialty Gases (Miscellaneous)) N = Natural Gas Bundle (Natural Gas, Gas Liquids (LPG/NGL), and Specialty Gases (Miscellaneous)). This map includes information copyrighted by PennWell Corporation. This information is provided on a best effort basis and PennWell Corporation does not guarantee its accuracy nor warrant its fitness for any particular purpose. Such information has been reprinted with the permission of PennWell.	nd Specialty I Specialty Gases information y nor warrant on of PennWell.	
	Electric Power Transmission Line Data Source: PennWell Corporation Telephone: 800-823-6277 This map includes information copyr effort basis and PennWell Corporatio particular purpose. Such information	sctric Power Transmission Line Data Source: PennWell Corporation Telephone: 800-823-6277 This map includes information copyrighted by PennWell Corporation. This information is provided on a best effort basis and PennWell Corporation does not guarantee its accuracy nor warrant its fitness for any particular purpose. Such information has been reprinted with the permission of PennWell.	vided on a best ss for any	
UN U	 S AHA Hospitals S Medical Centers S Nursing Homes S Public Schools S Private Schools A Daycare Centers 	Sensitive Receptor: AHA Hospitals Sensitive Receptor: Medical Centers Sensitive Receptor: Nursing Homes Sensitive Receptor: Private Schools Sensitive Receptor: Licensed Facilities	American Hospital Association, Inc. Centers for Medicare & Medicaid Services National Institutes of Health National Center for Education Statistics National Center for Education Statistics Department of Social Services	
SU SU SU	Flood Z NWI Topogr	100-year and 500-year flood zones National Wetlands Inventory	Emergency Management Agency (FEMA) U.S. Fish and Wildlife Service U.S. Geological Survey	
	STREET AND ADDRESS INFORMATION	SS INFORMATION		

STREET AND ADDRESS INFORMATION

© 2010 Tele Atlas North America, Inc. All rights reserved. This material is proprietary and the subject of copyright protection and other intellectual property rights owned by or licensed to Tele Atlas North America, Inc. The use of this material is subject to the terms of a license agreement. You will be held liable for any unauthorized copying or disclosure of this material.

GEOCHECK ®- PHYSICAL SETTING SOURCE ADDENDUM

TARGET PROPERTY ADDRESS

DOWNTOWN WATERFRONT SPECIFIC PLAN MAIN STREET SUISUN CITY, CA 94585

TARGET PROPERTY COORDINATES

Latitude (North):	38.2368 - 38° 14' 12.48''
Longitude (West):	122.0356 - 122° 2' 8.16''
Universal Tranverse Mercator:	Zone 10
UTM X (Meters):	584401.8
UTM Y (Meters):	4232322.5
Elevation:	7 ft. above sea level

USGS TOPOGRAPHIC MAP

Target Property Map:	5602114 FAIRFIELD SOUTH, CA
Version Date:	2012
North Map:	5602112 FAIRFIELD NORTH, CA
Version Date:	2012

EDR's GeoCheck Physical Setting Source Addendum is provided to assist the environmental professional in forming an opinion about the impact of potential contaminant migration.

Assessment of the impact of contaminant migration generally has two principal investigative components:

- 1. Groundwater flow direction, and
- 2. Groundwater flow velocity.

Groundwater flow direction may be impacted by surface topography, hydrology, hydrogeology, characteristics of the soil, and nearby wells. Groundwater flow velocity is generally impacted by the nature of the geologic strata.

GROUNDWATER FLOW DIRECTION INFORMATION

Groundwater flow direction for a particular site is best determined by a qualified environmental professional using site-specific well data. If such data is not reasonably ascertainable, it may be necessary to rely on other sources of information, such as surface topographic information, hydrologic information, hydrogeologic data collected on nearby properties, and regional groundwater flow information (from deep aquifers).

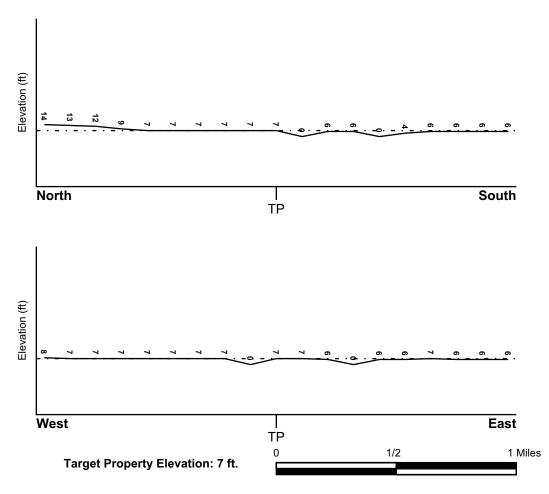
TOPOGRAPHIC INFORMATION

Surface topography may be indicative of the direction of surficial groundwater flow. This information can be used to assist the environmental professional in forming an opinion about the impact of nearby contaminated properties or, should contamination exist on the target property, what downgradient sites might be impacted.

TARGET PROPERTY TOPOGRAPHY

General Topographic Gradient: General ESE

SURROUNDING TOPOGRAPHY: ELEVATION PROFILES



Source: Topography has been determined from the USGS 7.5' Digital Elevation Model and should be evaluated on a relative (not an absolute) basis. Relative elevation information between sites of close proximity should be field verified.

HYDROLOGIC INFORMATION

Surface water can act as a hydrologic barrier to groundwater flow. Such hydrologic information can be used to assist the environmental professional in forming an opinion about the impact of nearby contaminated properties or, should contamination exist on the target property, what downgradient sites might be impacted.

Refer to the Physical Setting Source Map following this summary for hydrologic information (major waterways and bodies of water).

FEMA FLOOD ZONE

Ν

Target Property County SOLANO, CA	FEMA Flood <u>Electronic Data</u> YES - refer to the Overview Map and Detail Map
Flood Plain Panel at Target Property:	06095C - FEMA DFIRM Flood data
Additional Panels in search area:	Not Reported
ATIONAL WETLAND INVENTORY	NWI Electronic
NWI Quad at Target Property FAIRFIELD SOUTH	<u>Data Coverage</u> YES - refer to the Overview Map and Detail Map

HYDROGEOLOGIC INFORMATION

Hydrogeologic information obtained by installation of wells on a specific site can often be an indicator of groundwater flow direction in the immediate area. Such hydrogeologic information can be used to assist the environmental professional in forming an opinion about the impact of nearby contaminated properties or, should contamination exist on the target property, what downgradient sites might be impacted.

Site-Specific Hydrogeological Data*:

Search Radius:	U	1.25 miles
Status:		Not found

AQUIFLOW®

Search Radius: 1.000 Mile.

EDR has developed the AQUIFLOW Information System to provide data on the general direction of groundwater flow at specific points. EDR has reviewed reports submitted by environmental professionals to regulatory authorities at select sites and has extracted the date of the report, groundwater flow direction as determined hydrogeologically, and the depth to water table.

	LOCATION	GENERAL DIRECTION
MAP ID	FROM TP	GROUNDWATER FLOW
1	1/8 - 1/4 Mile NNW	S
A2	1/8 - 1/4 Mile West	E
A3	1/8 - 1/4 Mile WSW	Not Reported
B5	1/4 - 1/2 Mile NW	SW
B6	1/4 - 1/2 Mile NW	E
7	1/2 - 1 Mile NNW	SE
8	1/2 - 1 Mile NNW	S
9	1/2 - 1 Mile NW	SW
10	1/2 - 1 Mile ENE	S

MAP ID 11 LOCATION FROM TP 1/2 - 1 Mile NNW GENERAL DIRECTION GROUNDWATER FLOW Not Reported

For additional site information, refer to Physical Setting Source Map Findings.

GROUNDWATER FLOW VELOCITY INFORMATION

Groundwater flow velocity information for a particular site is best determined by a qualified environmental professional using site specific geologic and soil strata data. If such data are not reasonably ascertainable, it may be necessary to rely on other sources of information, including geologic age identification, rock stratigraphic unit and soil characteristics data collected on nearby properties and regional soil information. In general, contaminant plumes move more quickly through sandy-gravelly types of soils than silty-clayey types of soils.

GEOLOGIC INFORMATION IN GENERAL AREA OF TARGET PROPERTY

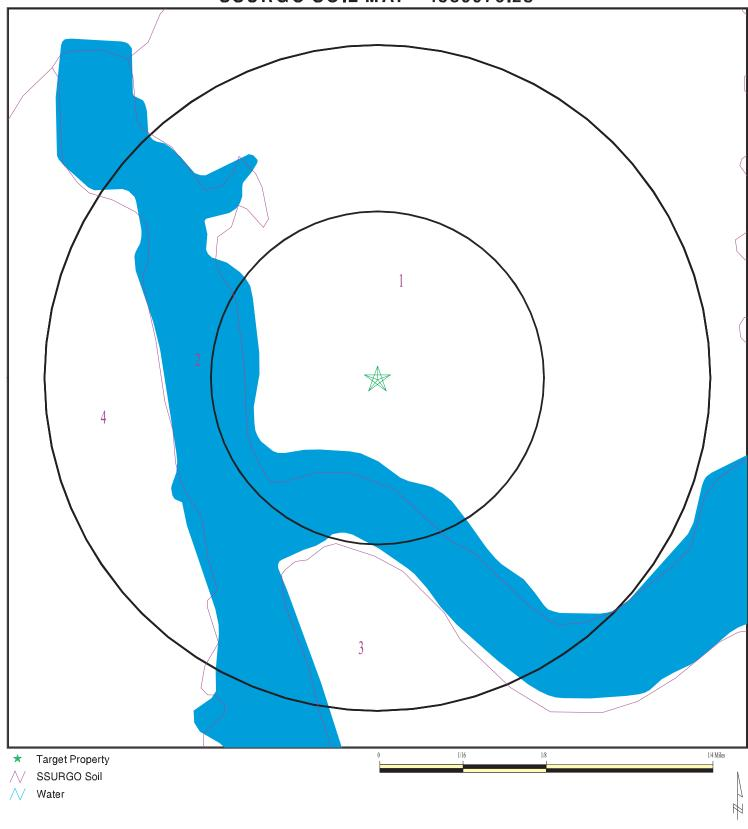
Geologic information can be used by the environmental professional in forming an opinion about the relative speed at which contaminant migration may be occurring.

ROCK STRATIGRAPHIC UNIT

GEOLOGIC AGE IDENTIFICATION

Era:	Cenozoic	Category:	Stratifed Sequence
System:	Quaternary	0,	·
Series:	Quaternary		
Code:	Q (decoded above as Era, System & Sei	ries)	

Geologic Age and Rock Stratigraphic Unit Source: P.G. Schruben, R.E. Arndt and W.J. Bawiec, Geology of the Conterminous U.S. at 1:2,500,000 Scale - a digital representation of the 1974 P.B. King and H.M. Beikman Map, USGS Digital Data Series DDS - 11 (1994).



SITE NAME:	Downtown Waterfront Specific Plan
ADDRESS:	Main Street
	Suisun City CA 94585
LAT/LONG:	38.2368 / 122.0356

	CONTACT: INQUIRY #:	Ninyo & Moore Randy Wheeler 4389976.2s August 21, 2015 12:43 pm		
Copyright © 2015 EDR, Inc. © 2010 Tele Atlas Rel. 07/2009.				

DOMINANT SOIL COMPOSITION IN GENERAL AREA OF TARGET PROPERTY

The U.S. Department of Agriculture's (USDA) Soil Conservation Service (SCS) leads the National Cooperative Soil Survey (NCSS) and is responsible for collecting, storing, maintaining and distributing soil survey information for privately owned lands in the United States. A soil map in a soil survey is a representation of soil patterns in a landscape. The following information is based on Soil Conservation Service SSURGO data.

Soil Map ID: 1	
Soil Component Name:	Made land
Soil Surface Texture:	variable
Hydrologic Group:	Not reported
Soil Drainage Class:	Well drained
Hydric Status: Partially hydric	
Corrosion Potential - Uncoated Steel:	Not Reported
Depth to Bedrock Min:	> 0 inches
Depth to Watertable Min:	> 0 inches

	Soil Layer Information							
	Boui	ndary		Classification				
Layer	Upper	Lower	Soil Texture Class	AASHTO Group	Unified Soil		Soil Reaction (pH)	
1	0 inches	59 inches	variable	Not reported	Not reported	Max: Min:	Max: Min:	

Soil Map ID: 2

Soil Component Name:	Water
Soil Surface Texture:	variable
Hydrologic Group:	Not reported
Soil Drainage Class: Hydric Status: Not hydric	
Corrosion Potential - Uncoated Steel:	Not Reported
Depth to Bedrock Min:	> 0 inches
Depth to Watertable Min:	> 0 inches
No. Lover Information available	

No Layer Information available.

Soil Map ID: 3

Soil Component Name:	Joice
Soil Surface Texture:	muck
Hydrologic Group:	Class D - Very slow infiltration rates. Soils are clayey, have a high water table, or are shallow to an impervious layer.
Soil Drainage Class:	Very poorly drained
Hydric Status: All hydric	
Corrosion Potential - Uncoated Steel:	High
Depth to Bedrock Min:	> 0 inches
Depth to Watertable Min:	> 52 inches

	Soil Layer Information							
	Boundary				Saturated hydraulic			
Layer	Upper	Lower	Soil Texture Class	Class AASHTO Group Unified Soil			Soil Reaction (pH)	
1	0 inches	20 inches	muck	A-8	Highly organic soils, Peat.	Max: 141 Min: 42	Max: Min:	
2	20 inches	59 inches	muck	A-8	Highly organic soils, Peat.	Max: 141 Min: 42	Max: Min:	

Soil Map ID: 4	
Soil Component Name:	Tamba
Soil Surface Texture:	mucky clay
Hydrologic Group:	Class D - Very slow infiltration rates. Soils are clayey, have a high water table, or are shallow to an impervious layer.
Soil Drainage Class:	Very poorly drained
Hydric Status: All hydric	
Corrosion Potential - Uncoated Steel:	High
Depth to Bedrock Min:	> 0 inches
Depth to Watertable Min:	> 61 inches

Boundary				Classification		Saturated hydraulic	
Layer	Upper	Lower	Soil Texture Class	AASHTO Group	Unified Soil	conductivity micro m/sec	Soil Reactior (pH)
1	0 inches	9 inches	mucky clay	A-8	FINE-GRAINED SOILS, Silts and Clays (liquid limit 50% or more), Organic Clay or Organic Silt.	Max: 14 Min: 4	Max: 6 Min: 4.5
2	9 inches	51 inches	mucky clay	A-8	FINE-GRAINED SOILS, Silts and Clays (liquid limit 50% or more), Organic Clay or Organic Silt.	Max: 14 Min: 4	Max: 5.5 Min: 4.5
3	51 inches	77 inches	mucky clay	A-8	FINE-GRAINED SOILS, Silts and Clays (liquid limit 50% or more), Organic Clay or Organic Silt.	Max: 14 Min: 4	Max: 8.4 Min: 7.9

LOCAL / REGIONAL WATER AGENCY RECORDS

EDR Local/Regional Water Agency records provide water well information to assist the environmental professional in assessing sources that may impact ground water flow direction, and in forming an opinion about the impact of contaminant migration on nearby drinking water wells.

WELL SEARCH DISTANCE INFORMATION

DATABASE	SEARCH DISTANCE (miles)
Federal USGS Federal FRDS PWS	0.000 Nearest PWS within 1 mile
State Database	0.000

FEDERAL USGS WELL INFORMATION

WELL ID

No Wells Found

MAP ID

LOCATION FROM TP

FEDERAL FRDS PUBLIC WATER SUPPLY SYSTEM INFORMATION

MAP ID	WELL ID
4	CA0707574

LOCATION FROM TP 1/4 - 1/2 Mile WNW

Note: PWS System location is not always the same as well location.

STATE DATABASE WELL INFORMATION

MAP ID No Wells Found WELL ID

LOCATION FROM TP



ADDRESS:	Main Street Suisun City CA 94585	CONTACT: INQUIRY #:	Ninyo & Moore Randy Wheeler 4389976.2s August 21, 2015 12:42 pm
		Copyrigh	t © 2015 EDR, Inc. © 2010 Tele Atlas Rel. 07/2009.

GEOCHECK® - PHYSICAL SETTING SOURCE MAP FINDINGS

Map ID Direction Distance Elevation		Database	EDR ID Number
1 NNW 1/8 - 1/4 Mile Higher	Click here for full text details	AQUIFLOW	52251
A2 West 1/8 - 1/4 Mile Higher	<u>Click here for full text details</u>	AQUIFLOW	53213
A3 WSW 1/8 - 1/4 Mile Higher	<u>Click here for full text details</u>	AQUIFLOW	53106
4 WNW 1/4 - 1/2 Mile Higher	Click here for full text details	FRDS PWS	CA0707574
B5 NW 1/4 - 1/2 Mile Higher	<u>Click here for full text details</u>	AQUIFLOW	53101
B6 NW 1/4 - 1/2 Mile Higher	Click here for full text details	AQUIFLOW	52256
7 NNW 1/2 - 1 Mile Higher	<u>Click here for full text details</u>	AQUIFLOW	53108
8 NNW 1/2 - 1 Mile Higher	Click here for full text details	AQUIFLOW	53132

GEOCHECK®- PHYSICAL SETTING SOURCE MAP FINDINGS

Map ID Direction Distance Elevation		Database	EDR ID Number
9 NW 1/2 - 1 Mile Higher	Click here for full text details	AQUIFLOW	53119
10 ENE 1/2 - 1 Mile Higher	Click here for full text details	AQUIFLOW	52548
11 NNW 1/2 - 1 Mile Higher	Click here for full text details	AQUIFLOW	53048

GEOCHECK® - PHYSICAL SETTING SOURCE MAP FINDINGS RADON

AREA RADON INFORMATION

State Database: CA Radon

Radon Test Results

Zipcode	Num Tests	> 4 pCi/L
94585	8	0

Federal EPA Radon Zone for SOLANO County: 3

Note: Zone 1 indoor average level > 4 pCi/L.

: Zone 2 indoor average level >= 2 pCi/L and <= 4 pCi/L. : Zone 3 indoor average level < 2 pCi/L.

Federal Area Radon Information for Zip Code: 94585

Number of sites tested: 4

Area	Average Activity	% <4 pCi/L	% 4-20 pCi/L	% >20 pCi/L
Living Area - 1st Floor	0.225 pCi/L	100%	0%	0%
Living Area - 2nd Floor	Not Reported	Not Reported	Not Reported	Not Reported
Basement	Not Reported	Not Reported	Not Reported	Not Reported

PHYSICAL SETTING SOURCE RECORDS SEARCHED

TOPOGRAPHIC INFORMATION

USGS 7.5' Digital Elevation Model (DEM)

Source: United States Geologic Survey

EDR acquired the USGS 7.5' Digital Elevation Model in 2002 and updated it in 2006. The 7.5 minute DEM corresponds to the USGS 1:24,000- and 1:25,000-scale topographic quadrangle maps. The DEM provides elevation data with consistent elevation units and projection.

Source: U.S. Geological Survey

HYDROLOGIC INFORMATION

Flood Zone Data: This data, available in select counties across the country, was obtained by EDR in 2003 & 2011 from the Federal Emergency Management Agency (FEMA). Data depicts 100-year and 500-year flood zones as defined by FEMA.

NWI: National Wetlands Inventory. This data, available in select counties across the country, was obtained by EDR in 2002, 2005 and 2010 from the U.S. Fish and Wildlife Service.

HYDROGEOLOGIC INFORMATION

AQUIFLOW^R Information System

Source: EDR proprietary database of groundwater flow information

EDR has developed the AQUIFLOW Information System (AIS) to provide data on the general direction of groundwater flow at specific points. EDR has reviewed reports submitted to regulatory authorities at select sites and has extracted the date of the report, hydrogeologically determined groundwater flow direction and depth to water table information.

GEOLOGIC INFORMATION

Geologic Age and Rock Stratigraphic Unit

Source: P.G. Schruben, R.E. Arndt and W.J. Bawiec, Geology of the Conterminous U.S. at 1:2,500,000 Scale - A digital representation of the 1974 P.B. King and H.M. Beikman Map, USGS Digital Data Series DDS - 11 (1994).

STATSGO: State Soil Geographic Database

Source: Department of Agriculture, Natural Resources Conservation Services

The U.S. Department of Agriculture's (USDA) Natural Resources Conservation Service (NRCS) leads the national Conservation Soil Survey (NCSS) and is responsible for collecting, storing, maintaining and distributing soil survey information for privately owned lands in the United States. A soil map in a soil survey is a representation of soil patterns in a landscape. Soil maps for STATSGO are compiled by generalizing more detailed (SSURGO) soil survey maps.

SSURGO: Soil Survey Geographic Database

Source: Department of Agriculture, Natural Resources Conservation Services (NRCS) Telephone: 800-672-5559

SSURGO is the most detailed level of mapping done by the Natural Resources Conservation Services, mapping scales generally range from 1:12,000 to 1:63,360. Field mapping methods using national standards are used to construct the soil maps in the Soil Survey Geographic (SSURGO) database. SSURGO digitizing duplicates the original soil survey maps. This level of mapping is designed for use by landowners, townships and county natural resource planning and management.

PHYSICAL SETTING SOURCE RECORDS SEARCHED

LOCAL / REGIONAL WATER AGENCY RECORDS

FEDERAL WATER WELLS

PWS: Public Water Systems

Source: EPA/Office of Drinking Water

Telephone: 202-564-3750

Public Water System data from the Federal Reporting Data System. A PWS is any water system which provides water to at least 25 people for at least 60 days annually. PWSs provide water from wells, rivers and other sources.

PWS ENF: Public Water Systems Violation and Enforcement Data

Source: EPA/Office of Drinking Water

Telephone: 202-564-3750

Violation and Enforcement data for Public Water Systems from the Safe Drinking Water Information System (SDWIS) after August 1995. Prior to August 1995, the data came from the Federal Reporting Data System (FRDS).

USGS Water Wells: USGS National Water Inventory System (NWIS) This database contains descriptive information on sites where the USGS collects or has collected data on surface water and/or groundwater. The groundwater data includes information on wells, springs, and other sources of groundwater.

STATE RECORDS

Water Well Database Source: Department of Water Resources Telephone: 916-651-9648

California Drinking Water Quality Database

Source: Department of Public Health

Telephone: 916-324-2319

The database includes all drinking water compliance and special studies monitoring for the state of California since 1984. It consists of over 3,200,000 individual analyses along with well and water system information.

OTHER STATE DATABASE INFORMATION

California Oil and Gas Well Locations Source: Department of Conservation Telephone: 916-323-1779 Oil and Gas well locations in the state.

RADON

State Database: CA Radon Source: Department of Health Services Telephone: 916-324-2208 Radon Database for California

Area Radon Information

Source: USGS Telephone: 703-356-4020 The National Radon Database has been developed by the U.S. Environmental Protection Agency (USEPA) and is a compilation of the EPA/State Residential Radon Survey and the National Residential Radon Survey. The study covers the years 1986 - 1992. Where necessary data has been supplemented by information collected at private sources such as universities and research institutions.

EPA Radon Zones Source: EPA Telephone: 703-356-4020 Sections 307 & 309 of IRAA directed EPA to list and identify areas of U.S. with the potential for elevated indoor radon levels.

PHYSICAL SETTING SOURCE RECORDS SEARCHED

OTHER

Airport Landing Facilities: Private and public use landing facilities Source: Federal Aviation Administration, 800-457-6656

Epicenters: World earthquake epicenters, Richter 5 or greater Source: Department of Commerce, National Oceanic and Atmospheric Administration

California Earthquake Fault Lines: The fault lines displayed on EDR's Topographic map are digitized quaternary fault lines, prepared in 1975 by the United State Geological Survey. Additional information (also from 1975) regarding activity at specific fault lines comes from California's Preliminary Fault Activity Map prepared by the California Division of Mines and Geology.

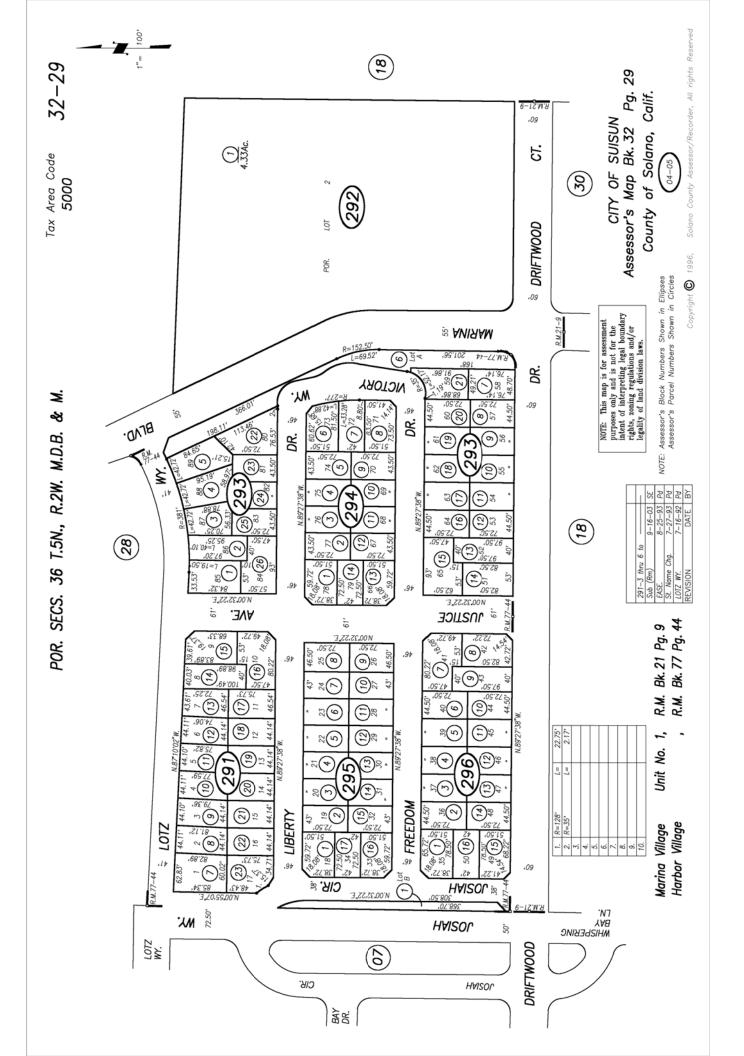
STREET AND ADDRESS INFORMATION

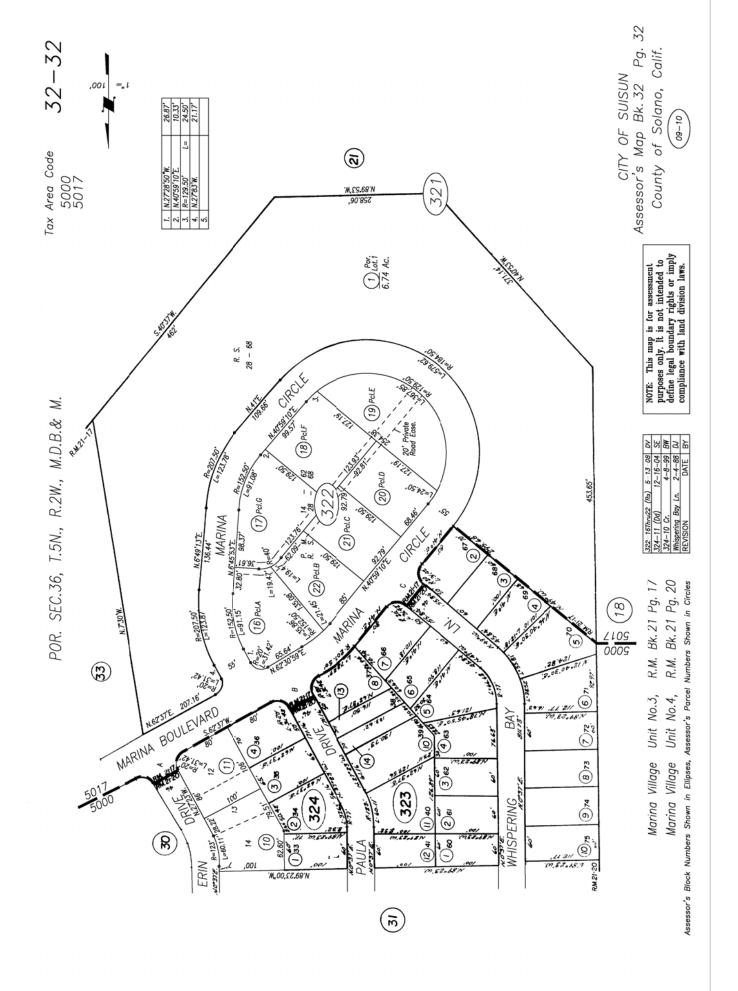
© 2010 Tele Atlas North America, Inc. All rights reserved. This material is proprietary and the subject of copyright protection and other intellectual property rights owned by or licensed to Tele Atlas North America, Inc. The use of this material is subject to the terms of a license agreement. You will be held liable for any unauthorized copying or disclosure of this material.

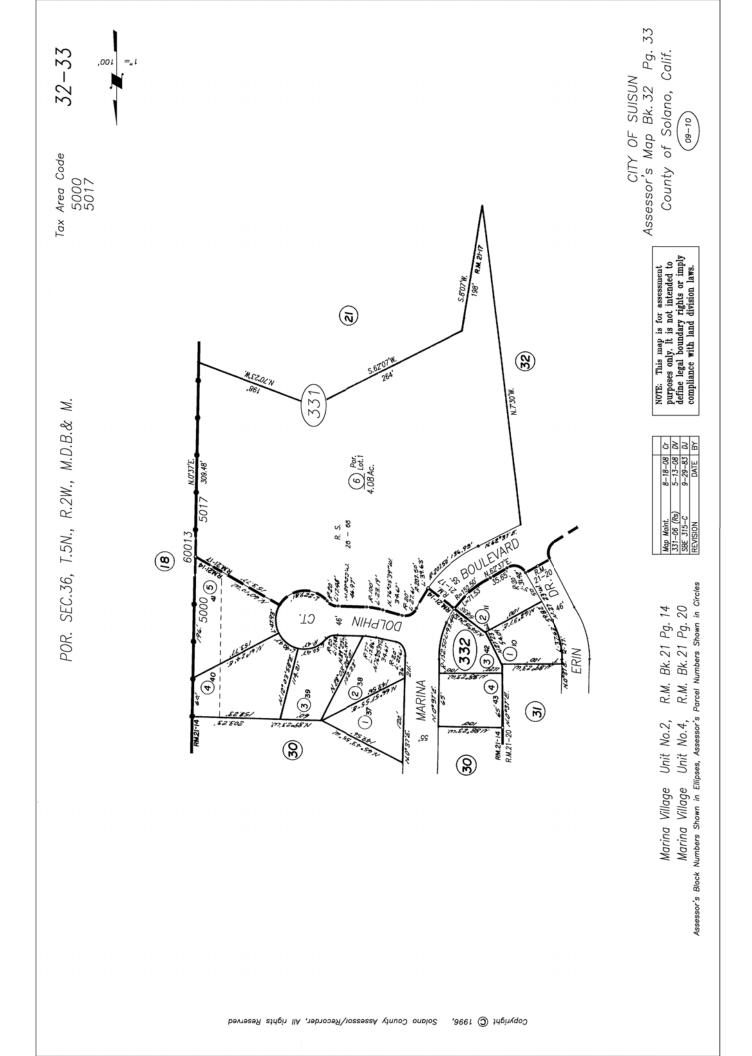
Appendix D:

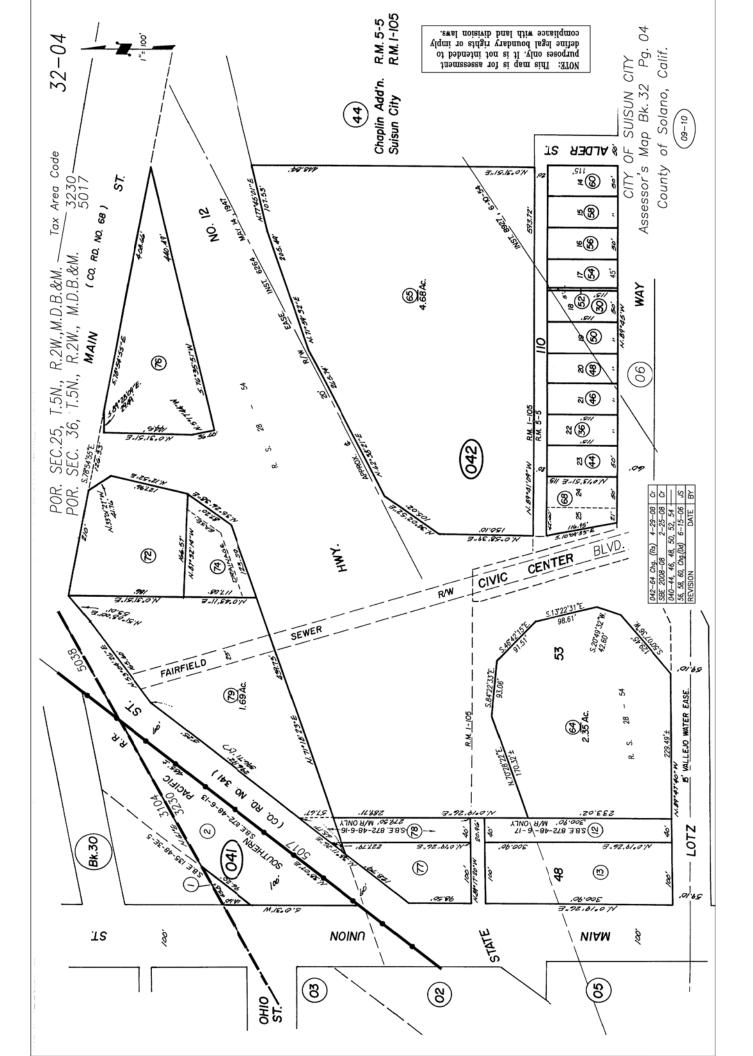
SITE DOCUMENTATION AND REGULATORY RECORDS

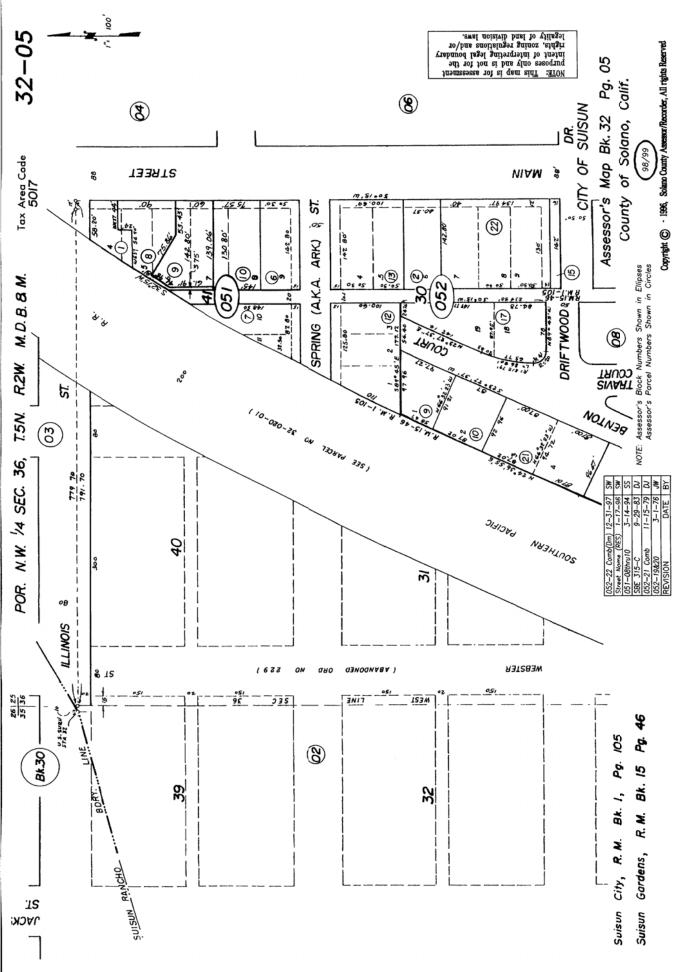


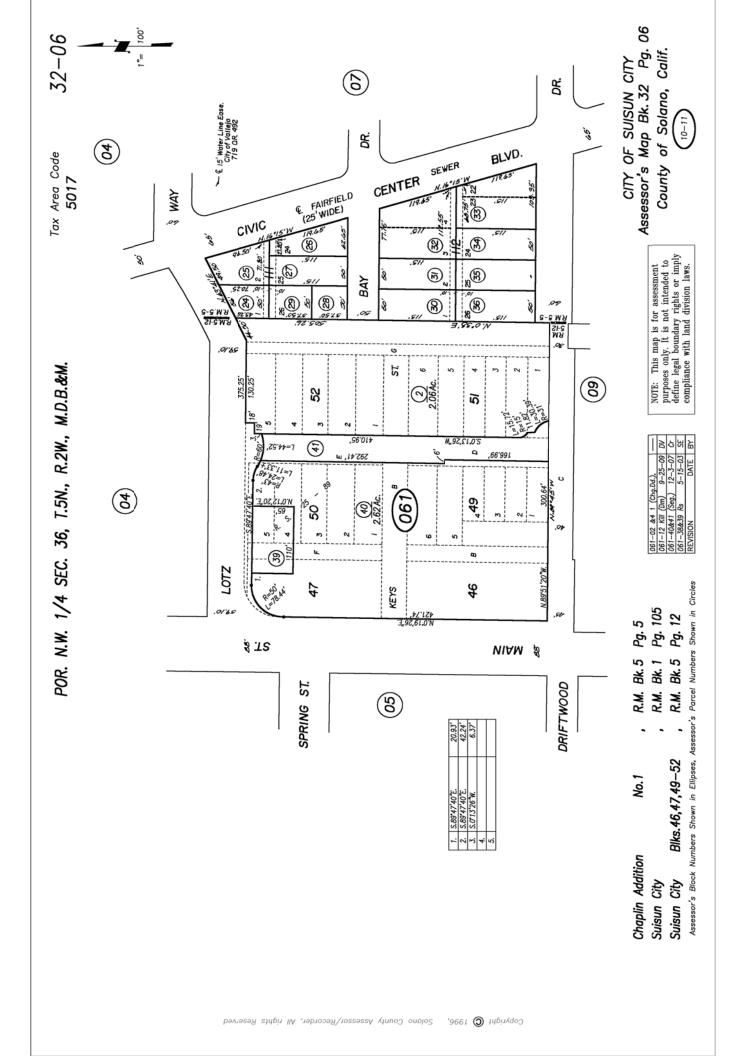


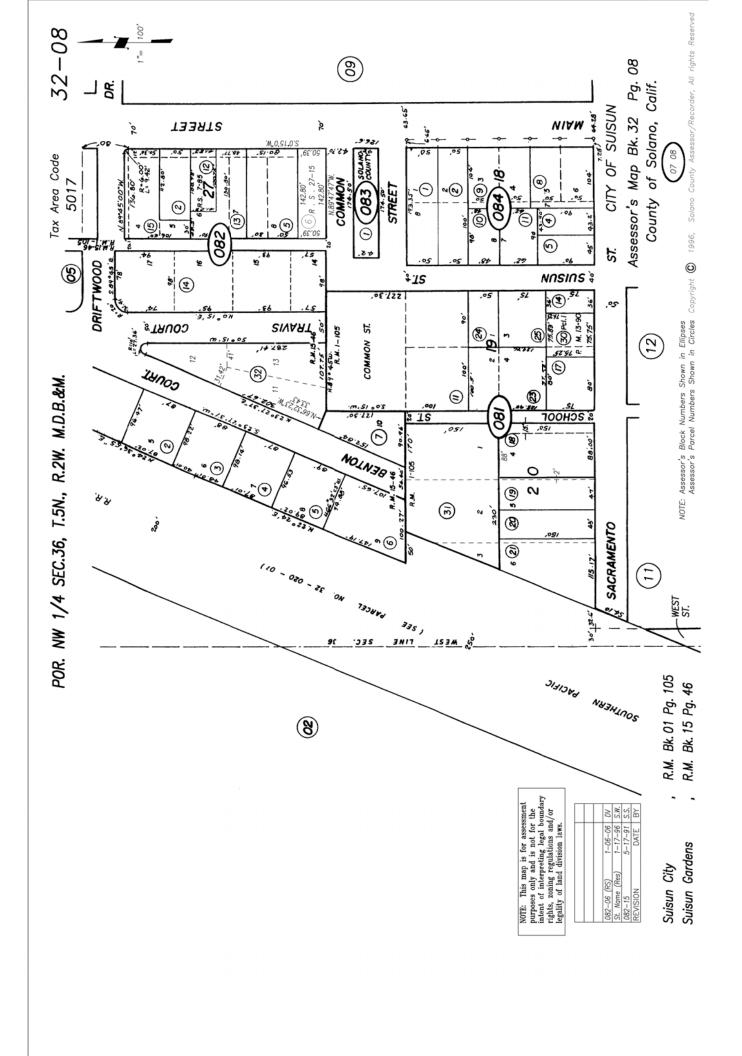


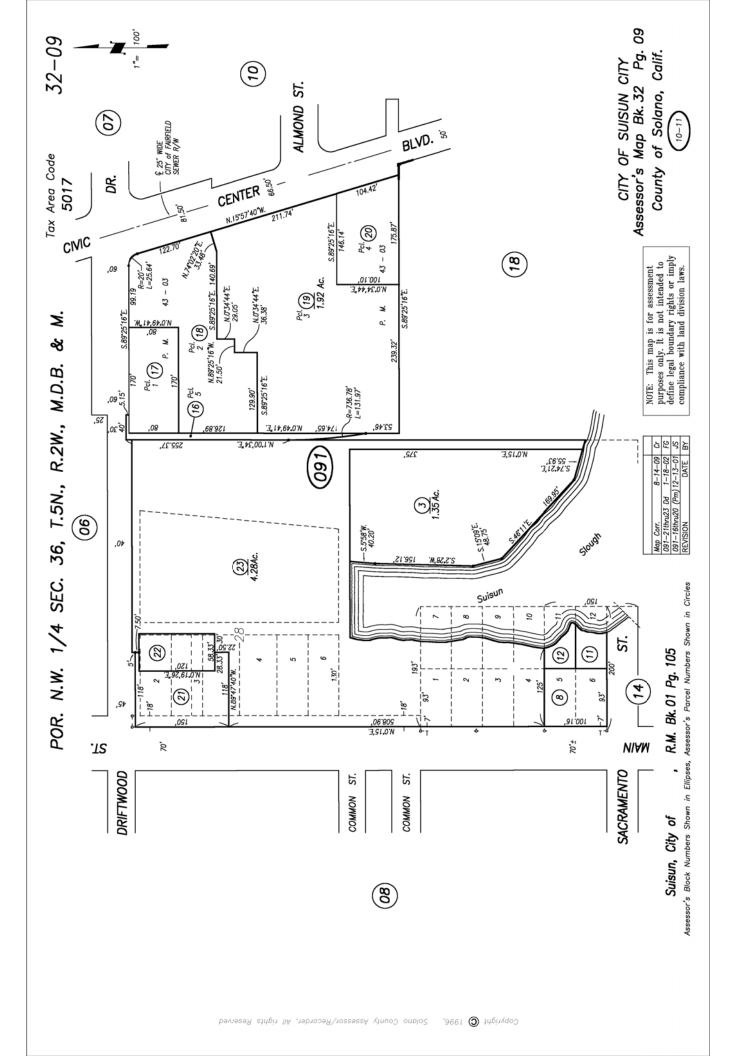


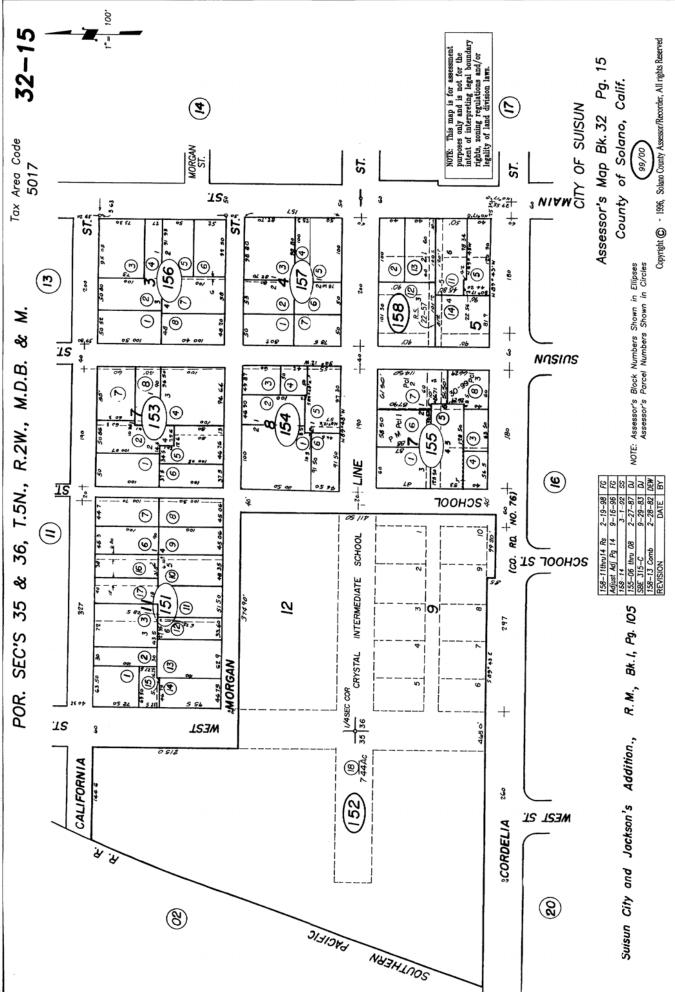


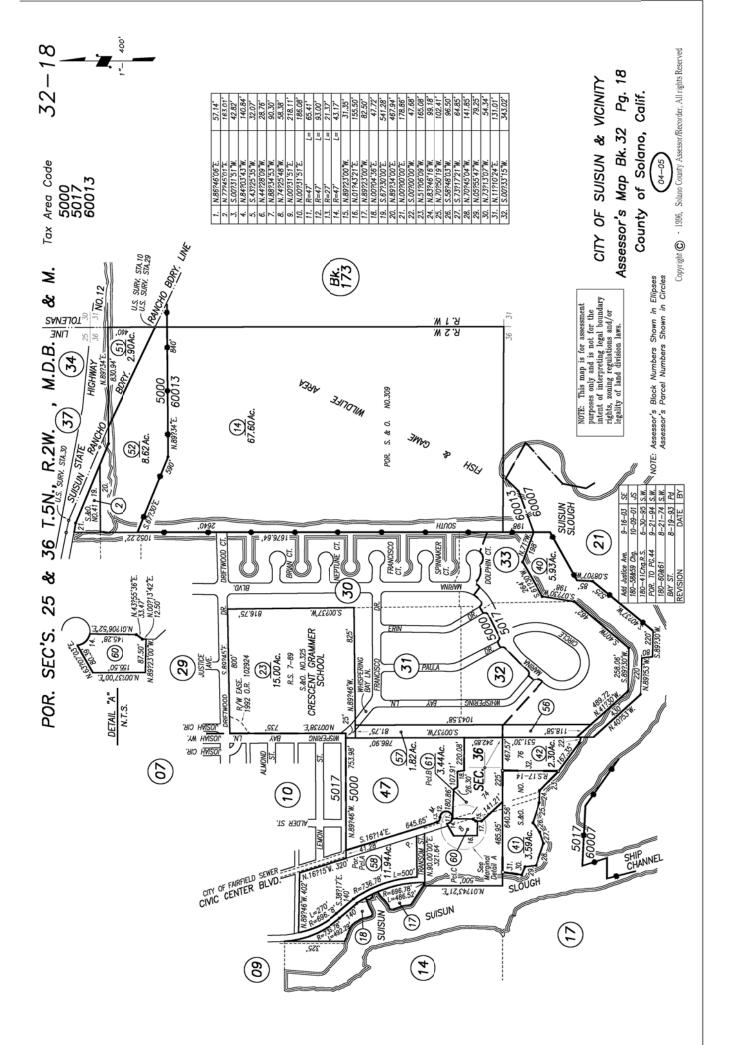


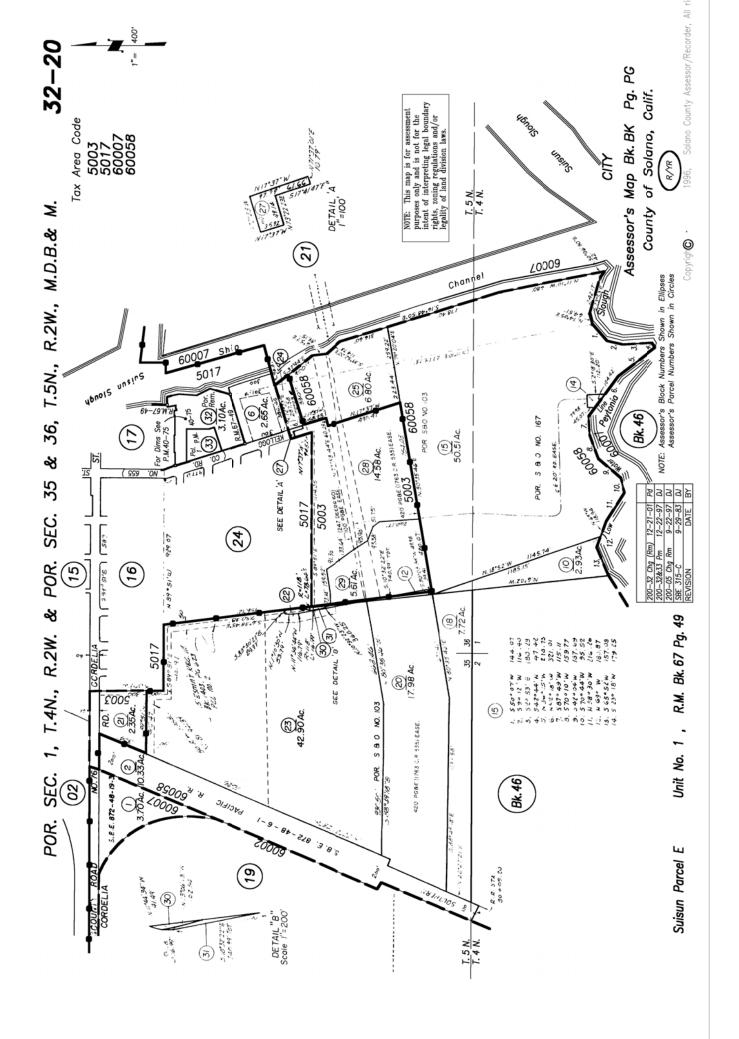


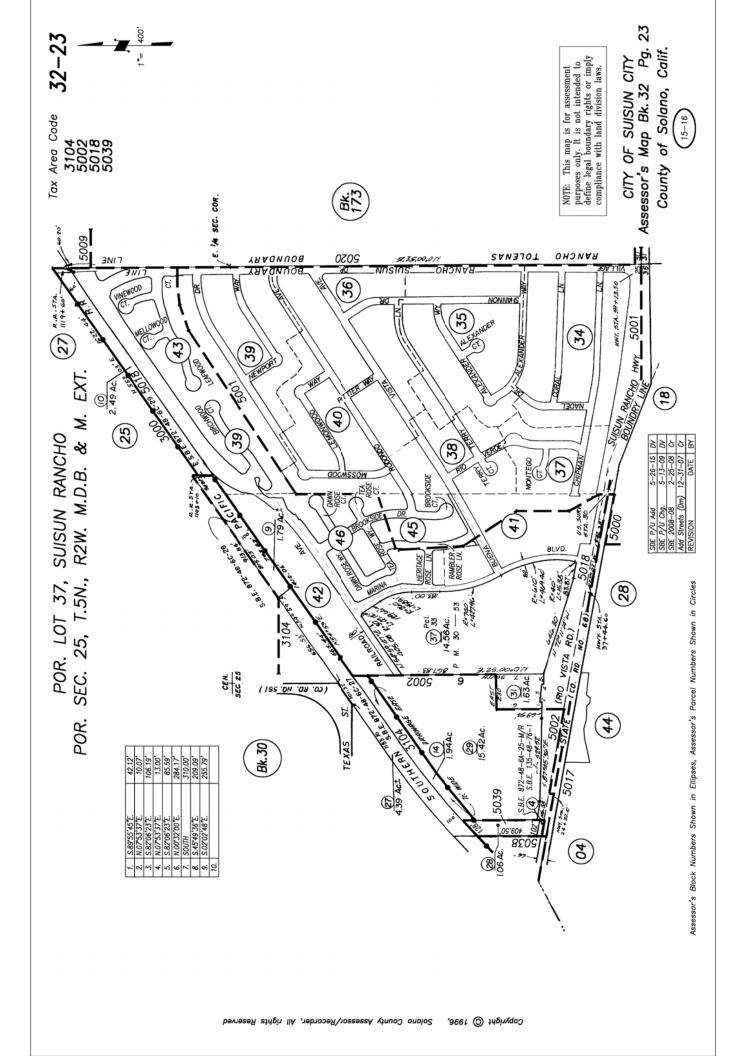


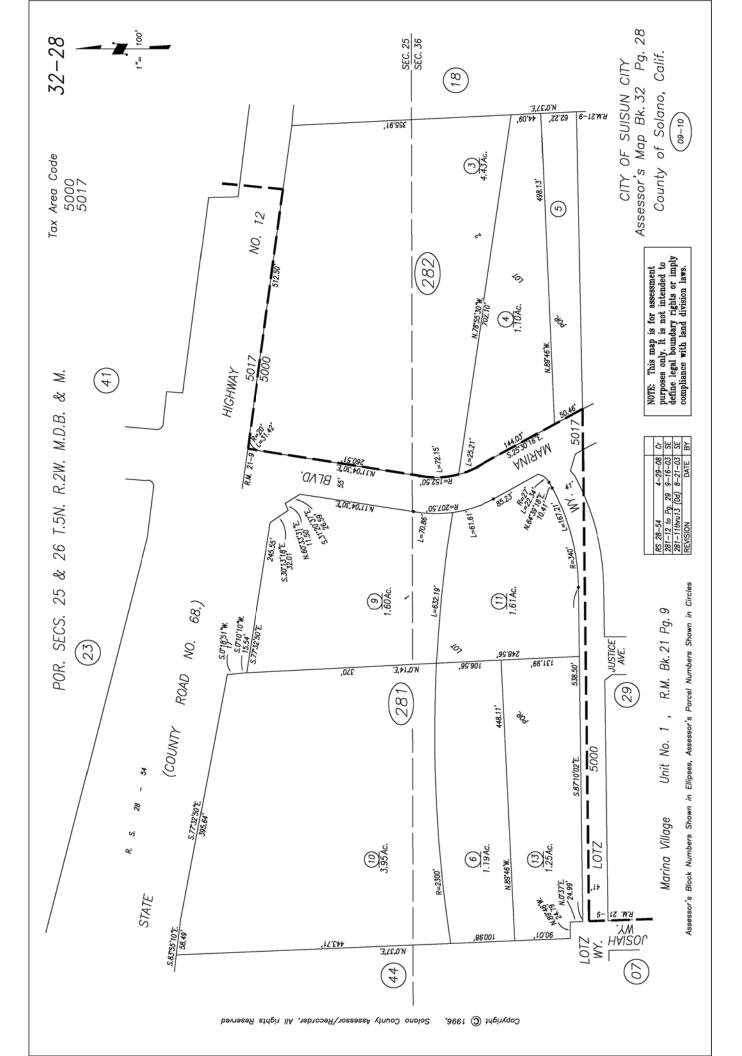












Appendix E:

HISTORICAL RESEARCH DOCUMENTATION

Downtown Waterfront Specific Plan

Main Street Suisun City, CA 94585

Inquiry Number: 4389976.3 August 21, 2015

Certified Sanborn® Map Report



6 Armstrong Road, 4th Floor Shelton, Connecticut 06484 Toll Free: 800.352.0050 www.edrnet.com

Certified Sanborn® Map Report

8/21/15

Site Name:

Downtown Waterfront Specific Main Street Suisun City, CA 94585

Client Name:

Ninyo & Moore 1401 Halyard Drive, Suite 110 West Sacramento, CA 95691

EDR Inquiry # 4389976.3 Contact: Randy Wheeler

The Sanborn Library has been searched by EDR and maps covering the target property location as provided by Ninyo & Moore were identified for the years listed below. The Sanborn Library is the largest, most complete collection of fire insurance maps. The collection includes maps from Sanborn, Bromley, Perris & Browne, Hopkins, Barlow, and others. Only Environmental Data Resources Inc. (EDR) is authorized to grant rights for commercial reproduction of maps by the Sanborn Library LLC, the copyright holder for the collection. Results can be authenticated by visiting www.edrnet.com/sanborn.

The Sanborn Library is continually enhanced with newly identified map archives. This report accesses all maps in the collection as of the day this report was generated.

Certified Sanborn Results:

Site Name:	Downtown Waterfront Specific Plan
Address:	Main Street
City, State, Zip:	Suisun City, CA 94585
Cross Street:	
P.O. #	NA
Project:	402624001
Certification #	7FB2-4946-92ED

UNMAPPED PROPERTY

This report certifies that the complete holdings of the Sanborn Library, LLC collection have been searched based on client supplied target property information, and fire insurance maps covering the target property were not found.



Sanborn® Library search results Certification # 7FB2-4946-92ED

The Sanborn Library includes more than 1.2 million fire insurance maps from Sanborn, Bromley, Perris & Browne, Hopkins, Barlow and others which track historical property usage in approximately 12,000 American cities and towns. Collections searched:

Library of Congress
 University Publications of America
 EDR Private Collection

The Sanborn Library LLC Since 1866™

Limited Permission To Make Copies

Ninyo & Moore (the client) is permitted to make up to FIVE photocopies of this Sanborn Map transmittal and each fire insurance map accompanying this report solely for the limited use of its customer. No one other than the client is authorized to make copies. Upon request made directly to an EDR Account Executive, the client may be permitted to make a limited number of additional photocopies. This permission is conditioned upon compliance by the client, its customer and their agents with EDR's copyright policy; a copy of which is available upon request.

Disclaimer - Copyright and Trademark notice

This Report contains certain information obtained from a variety of public and other sources reasonably available to Environmental Data Resources, Inc. It cannot be concluded from this Report that coverage information for the target and surrounding properties does not exist from other sources. NO WARRANTY EXPRESSED OR IMPLIED, IS MADE WHATSOEVER IN CONNECTION WITH THIS REPORT. ENVIRONMENTAL DATA RESOURCES, INC. SPECIFICALLY DISCLAIMS THE MAKING OF ANY SUCH WARRANTIES, INCLUDING WITHOUT LIMITATION, MERCHANTABILITY OR FITNESS FOR A PARTICULAR USE OR PURPOSE. ALL RISK IS ASSUMED BY THE USER. IN NO EVENT SHALL ENVIRONMENTAL DATA RESOURCES, INC. BE LIABLE TO ANYONE, WHETHER ARISING OUT OF ERRORS OR OMISSIONS, NEGLIGENCE, ACCIDENT OR ANY OTHER CAUSE, FOR ANY LOSS OF DAMAGE, INCLUDING, WITHOUT LIMITATION, SPECIAL, INCIDENTAL CONSEQUENTIAL, OR EXEMPLARY DAMAGES. ANY LIABILITY ON THE PART OF ENVIRONMENTAL DATA RESOURCES, INC. IS STRICTLY LIMITED TO A REFUND OF THE AMOUNT PAID FOR THIS REPORT. Purchaser accepts this Report "AS IS". Any analyses, estimates, ratings, environmental risk levels or risk codes provided in this Report are provided for illustrative purposes only, and are not intended to provide, nor should they be interpreted as providing any facts regarding, or prediction or forecast of, any environmental risk for any property. Only a Phase I Environmental Site Assessment performed by an environmental professional can provide information regarding the environmental risk for any property. Additionally, the information provided in this Report is not to be construed as legal advice.

Copyright 2015 by Environmental Data Resources, Inc. All rights reserved. Reproduction in any media or format, in whole or in part, of any report or map of Environmental Data Resources, Inc., or its affiliates, is prohibited without prior written permission.

EDR and its logos (including Sanborn and Sanborn Map) are trademarks of Environmental Data Resources, Inc. or its affiliates. All other trademarks used herein are the property of their respective owners.

Downtown Waterfront Specific Plan

Main Street Suisun City, CA 94585

Inquiry Number: 4389976.4 August 21, 2015

EDR Historical Topographic Map Report



6 Armstrong Road, 4th Floor Shelton, Connecticut 06484 Toll Free: 800.352.0050 www.edrnet.com

EDR Historical Topographic Map Report

Environmental Data Resources, Inc.s (EDR) Historical Topographic Map Report is designed to assist professionals in evaluating potential liability on a target property resulting from past activities. EDRs Historical Topographic Map Report includes a search of a collection of public and private color historical topographic maps, dating back to the early 1900s.

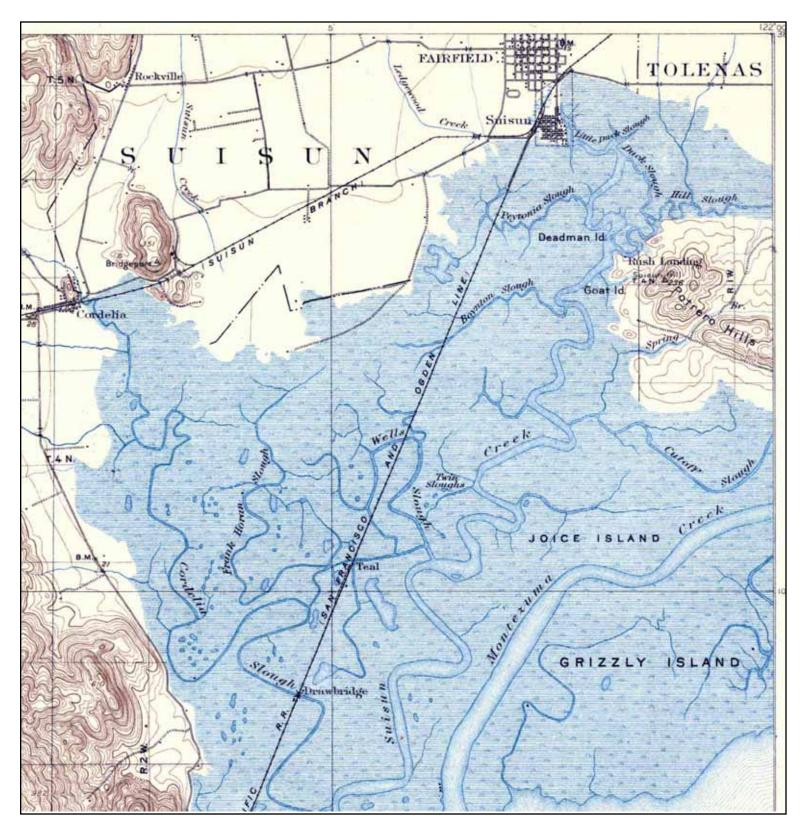
Thank you for your business. Please contact EDR at 1-800-352-0050 with any questions or comments.

Disclaimer - Copyright and Trademark Notice

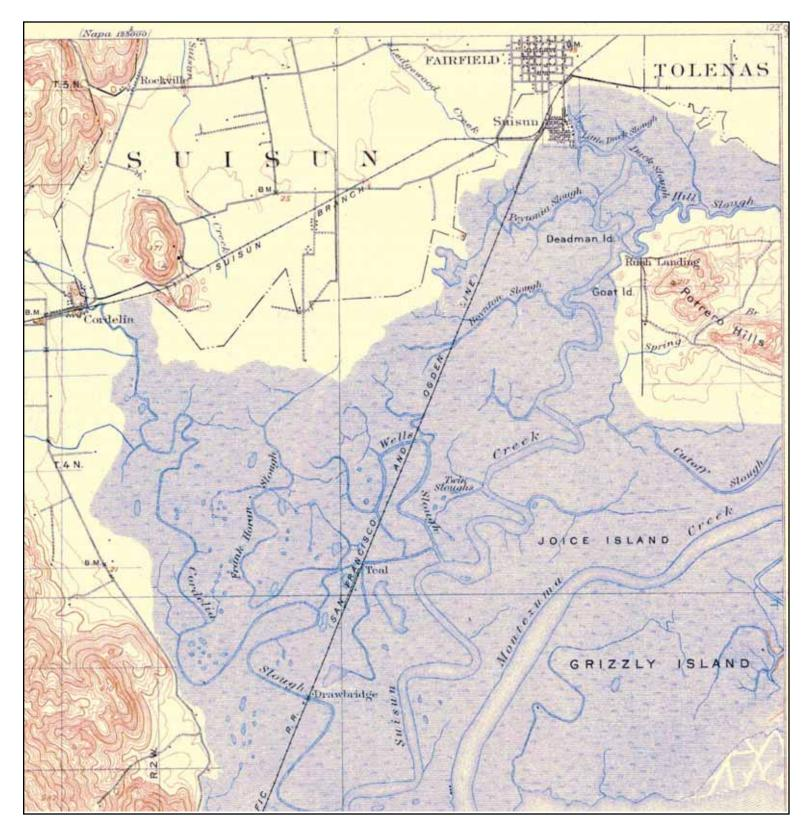
This Report contains certain information obtained from a variety of public and other sources reasonably available to Environmental Data Resources, Inc. It cannot be concluded from this Report that coverage information for the target and surrounding properties does not exist from other sources. **NO WARRANTY EXPRESSED OR IMPLIED, IS MADE WHATSOEVER IN CONNECTION WITH THIS REPORT. ENVIRONMENTAL DATA RESOURCES, INC. SPECIFICALLY DISCLAIMS THE MAKING OF ANY SUCH WARRANTIES, INCLUDING WITHOUT LIMITATION, MERCHANTABILITY OR FITNESS FOR A PARTICULAR USE OR PURPOSE. ALL RISK IS ASSUMED BY THE USER. IN NO EVENT SHALL ENVIRONMENTAL DATA RESOURCES, INC. BE LIABLE TO ANYONE, WHETHER ARISING OUT OF ERRORS OR OMISSIONS, NEGLIGENCE, ACCIDENT OR ANY OTHER CAUSE, FOR ANY LOSS OF DAMAGE, INCLUDING, WITHOUT LIMITATION, SPECIAL, INCIDENTAL, CONSEQUENTIAL, OR EXEMPLARY DAMAGES. ANY LIABILITY ON THE PART OF ENVIRONMENTAL DATA RESOURCES, INC. IS STRICTLY LIMITED TO A REFUND OF THE AMOUNT PAID FOR THIS REPORT.** Purchaser accepts this Report AS IS. Any analyses, estimates, ratings, environmental risk levels or risk codes provided in this Report are provided for illustrative purposes only, and are not intended to provide, nor should they be interpreted as providing any facts regarding, or prediction or forecast of, any environmental risk for any property. Only a Phase I Environmental Site Assessment performed by an environmental professional can provide information regarding the environmental risk for any property. Additionally, the information provided in this Report is not to be construed as legal advice.

Copyright 2015 by Environmental Data Resources, Inc. All rights reserved. Reproduction in any media or format, in whole or in part, of any report or map of Environmental Data Resources, Inc., or its affiliates, is prohibited without prior written permission.

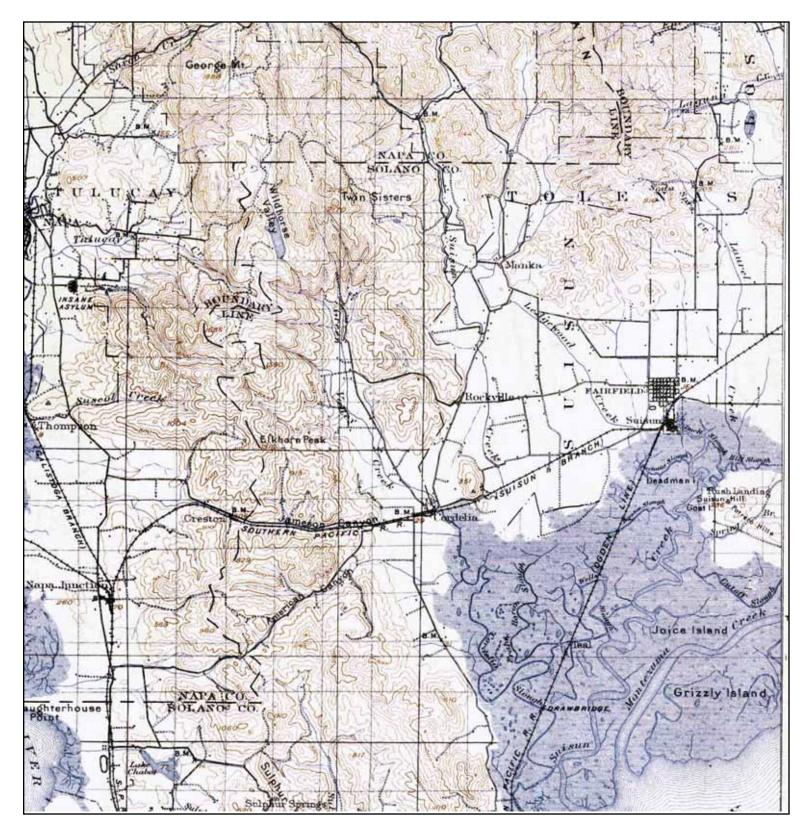
EDR and its logos (including Sanborn and Sanborn Map) are trademarks of Environmental Data Resources, Inc. or its affiliates. All other trademarks used herein are the property of their respective owners.



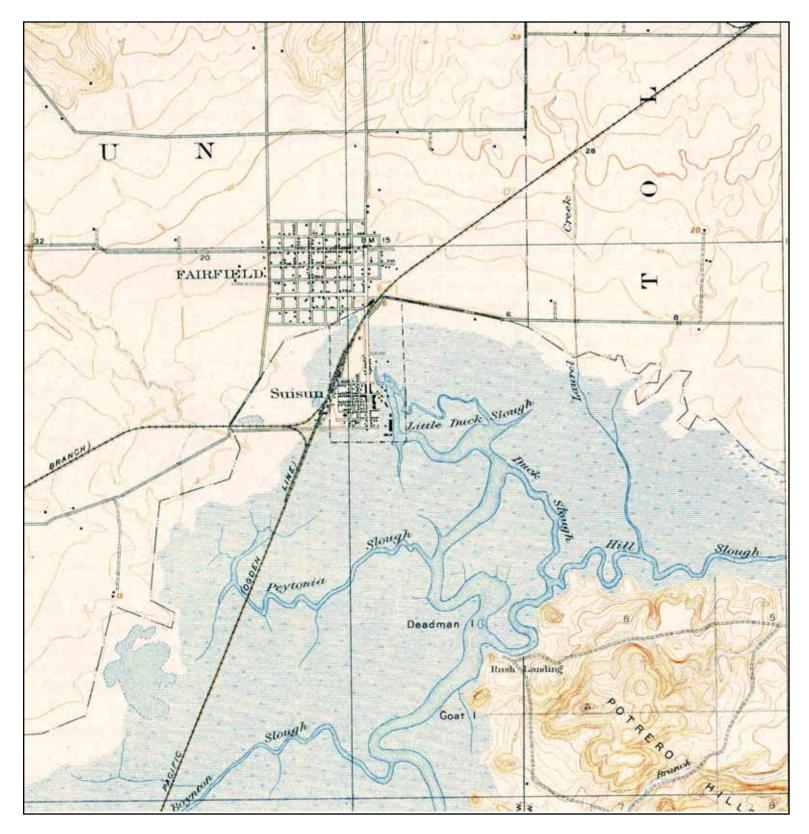
SERIES: 15 LAT/LONG: 38.2368 / -122.0356 SCALE: 1:62500



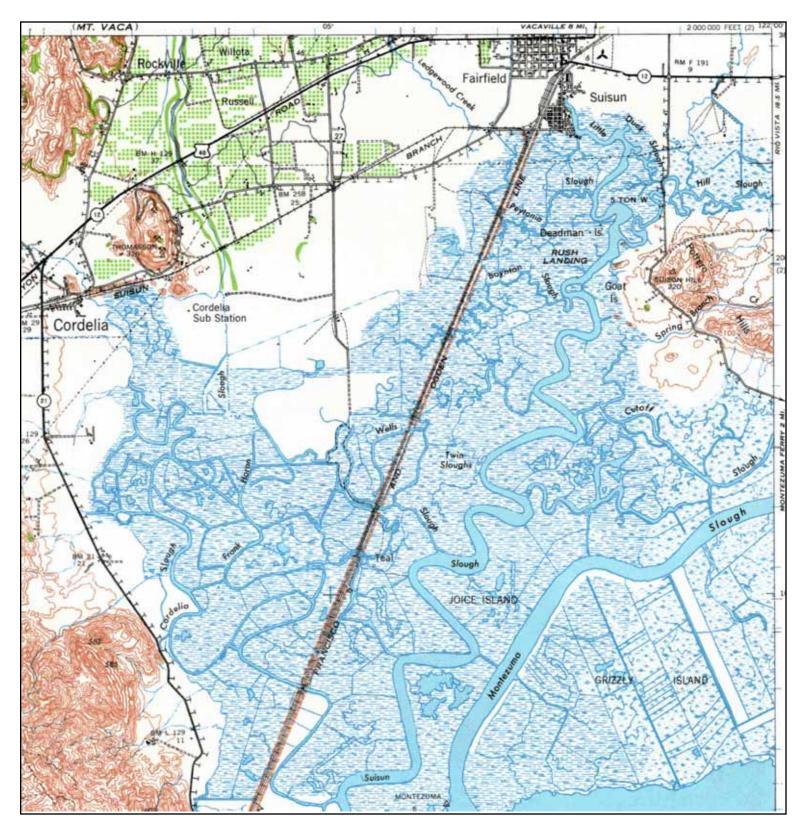
N ↑	TARGET QU NAME: MAP YEAR: SERIES: SCALE:	CARQUINEZ	SITE NAME: ADDRESS: LAT/LONG:	Downtown Waterfront Specific Plan Main Street Suisun City, CA 94585 38.2368 / -122.0356	CLIENT: CONTACT: INQUIRY#: RESEARCH	Ninyo & Moore Randy Wheeler 4389976.4 DATE: 08/21/2015
--------	--	-----------	-------------------------------------	---	--	---



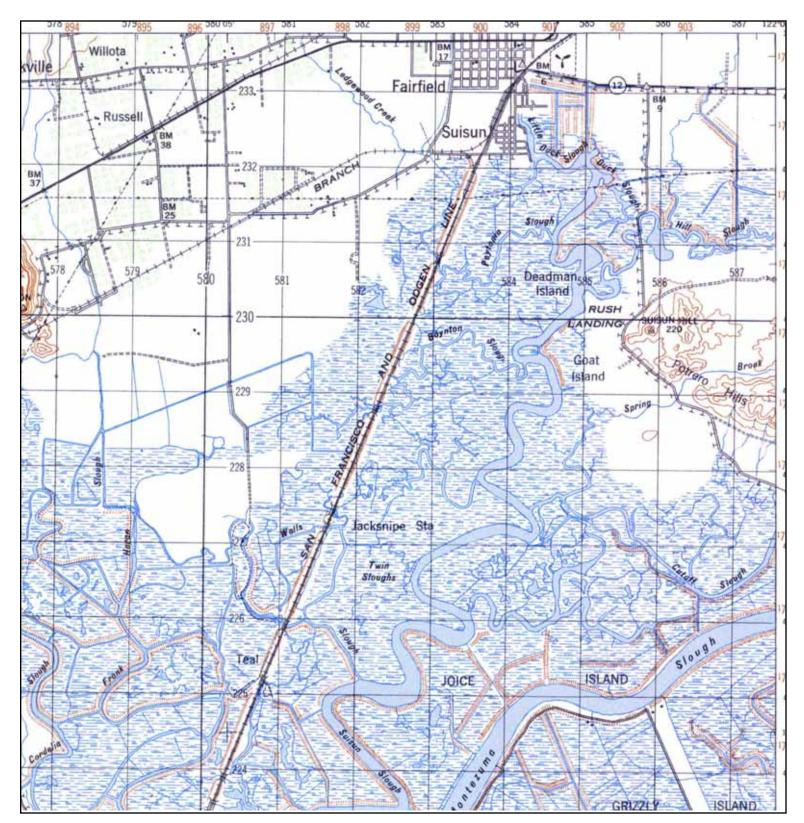
TARGET QUAD SITE NAME: Downtown Waterfront CLIENT: Ninyo & Moore Ν Specific Plan NAME: NAPA CONTACT: Randy Wheeler MAP YEAR: 1902 ADDRESS: INQUIRY#: 4389976.4 Main Street Suisun City, CA 94585 RESEARCH DATE: 08/21/2015 LAT/LONG: 38.2368 / -122.0356 SERIES: 30 SCALE: 1:125000



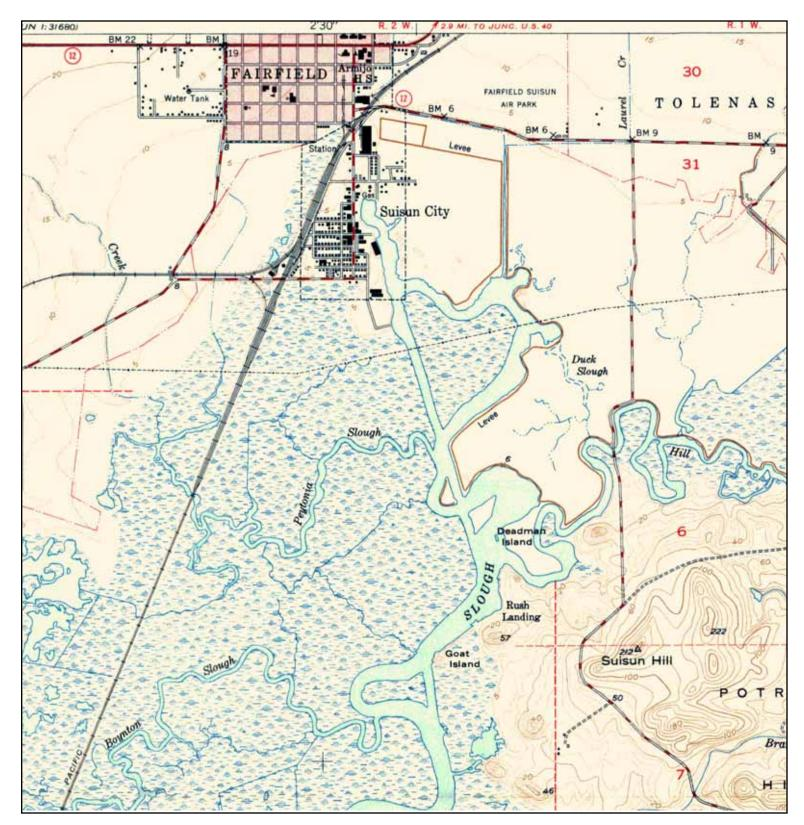
N NAME: SUISUN Specific Plan CONTACT: Randy Wheeler MAP YEAR: 1918 ADDRESS: Main Street INQUIRY#: 4389976.4 SERIES: 7.5 LAT/LONG: 38.2368 / -122.0356 RESEARCH DATE: 08/21/2015



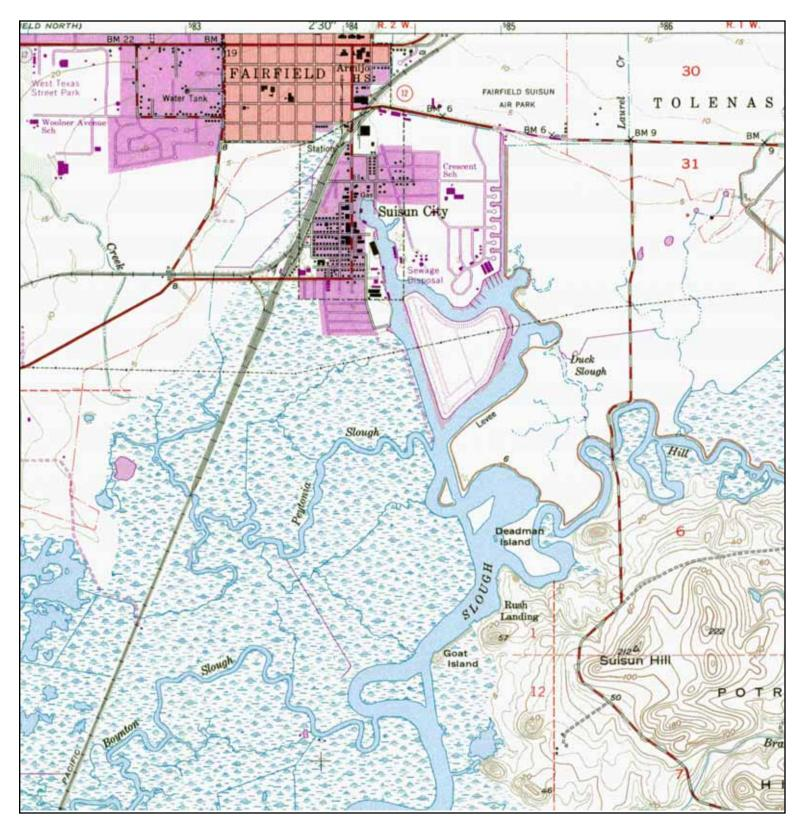
N ↑	TARGET QU NAME: MAP YEAR: SERIES:	CARQUINEZ STRAIT	ADDRESS:	Downtown Waterfront Specific Plan Main Street Suisun City, CA 94585 38.2368 / -122.0356	CLIENT: CONTACT: INQUIRY#: RESEARCH I	Ninyo & Moore Randy Wheeler 4389976.4 DATE: 08/21/2015
	SCALE:	1:62500				



SERIES: 15 LAT/LONG: 38.2368 / -122.0356 SCALE: 1:50000 1:50000 1:50000		× ↑		PORT CHICAGO 1947 15	ADDRESS:	Downtown Waterfront Specific Plan Main Street Suisun City, CA 94585 38.2368 / -122.0356	CLIENT: CONTACT: INQUIRY#: RESEARCH I	Ninyo & Moore Randy Wheeler 4389976.4 DATE: 08/21/2015
---	--	--------	--	----------------------------	----------	---	--	---

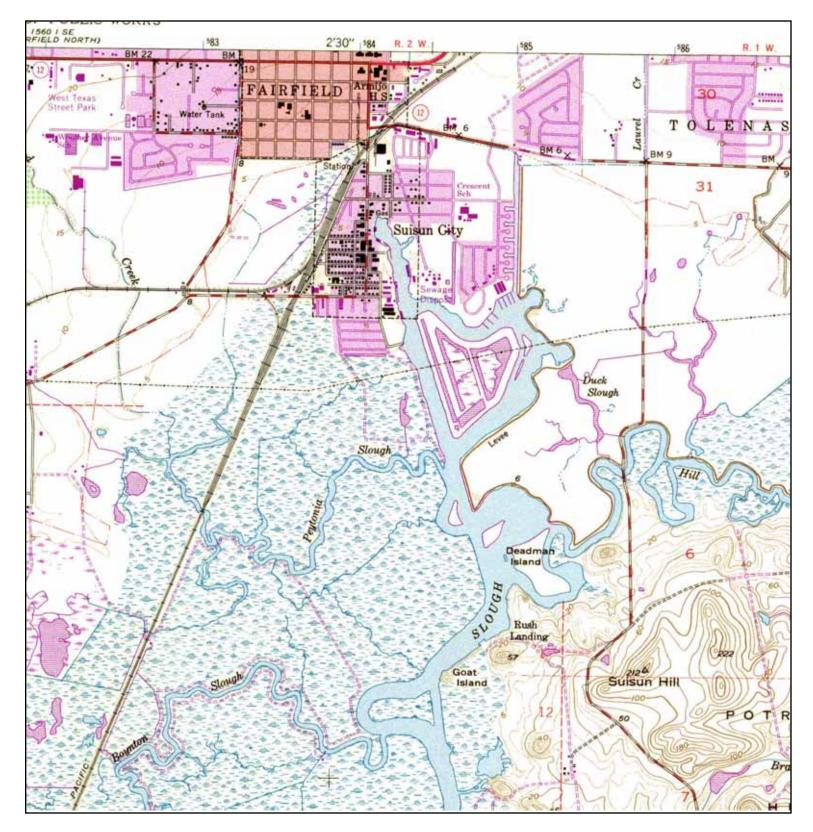


Ņ	TARGET QU NAME:	I AD FAIRFIELD SOUTH	SITE NAME:	Downtown Waterfront Specific Plan	CLIENT: CONTACT:	Ninyo & Moore Randy Wheeler
	MAP YEAR:	1950	ADDRESS:	Main Street	INQUIRY#:	4389976.4
				Suisun City, CA 94585	RESEARCHI	DATE: 08/21/2015
1 -	SERIES:	7.5	LAT/LONG:	38.2368 / -122.0356		
	SCALE:	1:24000				



	TARGET QU	IAD	SITE NAME:	Downtown Waterfront	CLIENT:	Ninyo & Moore
N	NAME:	FAIRFIELD SOUTH		Specific Plan	CONTACT:	Randy Wheeler
	MAP YEAR:	1968	ADDRESS:	Main Street	INQUIRY#:	4389976.4
	PHOTOREV	ISED FROM :1949		Suisun City, CA 94585	RESEARCH	DATE: 08/21/2015
•	SERIES:	7.5	LAT/LONG:	38.2368 / -122.0356		
	SCALE:	1:24000				

Historical Topographic Map



Ņ	TARGET QUAD NAME: FAIRFIELD SOU		: Downtown Waterfront Specific Plan	CLIENT: Ninyo & Moore CONTACT: Randy Wheeler
	MAP YEAR: 1980 PHOTOREVISED FROM :1949	ADDRESS:	Main Street Suisun City, CA 94585	INQUIRY#: 4389976.4 RESEARCH DATE: 08/21/2015
-	SERIES: 7.5 SCALE: 1:24000	LAT/LONG:	38.2368 / -122.0356	

Downtown Waterfront Specific Plan

Main Street Suisun City, CA 94585

Inquiry Number: 4389976.5 August 25, 2015

The EDR-City Directory Image Report



6 Armstrong Road Shelton, CT 06484 800.352.0050 www.edrnet.com

TABLE OF CONTENTS

SECTION

Executive Summary

Findings

City Directory Images

Thank you for your business. Please contact EDR at 1-800-352-0050 with any questions or comments.

Disclaimer - Copyright and Trademark Notice

This Report contains certain information obtained from a variety of public and other sources reasonably available to Environmental Data Resources, Inc. It cannot be concluded from this Report that coverage information for the target and surrounding properties does not exist from other sources. NO WARRANTY EXPRESSED OR IMPLIED, IS MADE WHATSOEVER IN CONNECTION WITH THIS REPORT. ENVIRONMENTAL DATA RESOURCES, INC. SPECIFICALLY DISCLAIMS THE MAKING OF ANY SUCH WARRANTIES, INCLUDING WITHOUT LIMITATION, MERCHANTABILITY OR FITNESS FOR A PARTICULAR USE OR PURPOSE. ALL RISK IS ASSUMED BY THE USER. IN NO EVENT SHALL ENVIRONMENTAL DATA RESOURCES, INC. BE LIABLE TO ANYONE, WHETHER ARISING OUT OF ERRORS OR OMISSIONS, NEGLIGENCE, ACCIDENT OR ANY OTHER CAUSE, FOR ANY LOSS OR DAMAGE, INCLUDING. WITHOUT LIMITATION, SPECIAL, INCIDENTAL, CONSEQUENTIAL, OR EXEMPLARY DAMAGES. ANY LIABILITY ON THE PART OF ENVIRONMENTAL DATA RESOURCES, INC. IS STRICTLY LIMITED TO A REFUND OF THE AMOUNT PAID FOR THIS REPORT. Purchaser accepts this Report "AS IS". Any analyses, estimates, ratings, environmental risk levels or risk codes provided in this Report are provided for illustrative purposes only, and are not intended to provide, nor should they be interpreted as providing any facts regarding, or prediction orforecast of, any environmental risk for any property. Only a Phase I Environmental Site Assessment performed by an environmental professional can provide information regarding the environmental risk for any property. Additionally, the information provided in this Report is not to be construed as legal advice.

Copyright 2015 by Environmental Data Resources, Inc. All rights reserved. Reproduction in any media or format, in whole or in part, of any report or map of Environmental Data Resources, Inc. or its affiliates is prohibited without prior written permission.

EDR and its logos (including Sanborn and Sanborn Map) are trademarks of Environmental Data Resources, Inc. or its affiliates. All other trademarks used herein are the property of their respective owners.

EXECUTIVE SUMMARY

DESCRIPTION

Environmental Data Resources, Inc.'s (EDR) City Directory Report is a screening tool designed to assist environmental professionals in evaluating potential liability on a target property resulting from past activities. EDR's City Directory Report includes a search of available city directory data at 5 year intervals.

RESEARCH SUMMARY

The following research sources were consulted in the preparation of this report. A check mark indicates where information was identified in the source and provided in this report.

<u>Year</u>	<u>Target Street</u>	Cross Street	<u>Source</u>
2013	\checkmark		Cole Information Services
2008	\checkmark		Cole Information Services
2003	\checkmark		Cole Information Services
1999	\checkmark		Cole Information Services
1995	\checkmark		Cole Information Services
1992	\checkmark		Cole Information Services
1987	\checkmark		Polk's City Directory
1982	\checkmark		Polk's City Directory
1977	\checkmark		Polk's City Directory
1973	\checkmark		Polk's City Directory
1968	\checkmark		Polk's City Directory
1963	\checkmark		Polk's City Directory

RECORD SOURCES

EDR is licensed to reproduce certain City Directory works by the copyright holders of those works. The purchaser of this EDR City Directory Report may include it in report(s) delivered to a customer. Reproduction of City Directories without permission of the publisher or licensed vendor may be a violation of copyright.

FINDINGS

TARGET PROPERTY STREET

Main Street Suisun City, CA 94585

<u>Year</u>	<u>CD Image</u>	<u>Source</u>
MAIN ST		
2013	pg A2	Cole Information Services
2008	pg A4	Cole Information Services
2003	pg A6	Cole Information Services
1999	pg A9	Cole Information Services
1995	pg A11	Cole Information Services
1992	pg A13	Cole Information Services
1987	pg A15	Polk's City Directory
1987	pg A16	Polk's City Directory
1982	pg A17	Polk's City Directory
1982	pg A18	Polk's City Directory
1977	pg A19	Polk's City Directory
1977	pg A20	Polk's City Directory
1977	pg A21	Polk's City Directory
1973	pg A22	Polk's City Directory
1973	pg A23	Polk's City Directory
1968	pg A24	Polk's City Directory
1968	pg A25	Polk's City Directory
1963	pg A26	Polk's City Directory
1963	pg A27	Polk's City Directory
1963	pg A28	Polk's City Directory

FINDINGS

CROSS STREETS

No Cross Streets Identified

City Directory Images



-

50	BODYCRAFT COLLISION CENTER FAIRFIELD
	NEW DISCOVERIES
	P & M AUTO REPAIR
177	AMTRAK STATIONSUI
	EL CAPITAN COFFEE COMPANY
	GREYHOUND BUS LINES
	SUISUN FAIRFIELD AMTRAK STATION
201	VIRGILS BAIT SHOP
203	PANE E VINO
233	CHARLES THOMAS
301	MINGLE CREATIONS
	PUERTO VALLARTA RESTAURANT
	SHARED SPOON
309	CHAPKIS DANCE
325	LA CABANA DE SUISUN RESTAURANT
411	BODY RENEW MASSAGE DELTANET MARKETING
	GOLDEN WEST ELECTRIC HUDSON BUSINESS NETWORK
	MIKE HUDSON FOR ASSEMBLY 2012
	MILLENNIUM GROUP INC THE
	SHEAR MADNESS SALON & BEAUTY SUPPLY
	SOLANO MAIDS
	TREASURES BOUTIQUE
501	CYNTHIAS WORLD OF HAIR
001	ENVY HAIR SALON
	JENNIFER KAGOSHIMA
	MAGIC TOUCH MASSAGE
	PERNELL JACKSON
	TAQUERIA TEPA
515	TRICITY GLASS & MIRROR
537	ALEX PENNINGTON
601	GOLDEN LOTUS HEALING ARTS CENTERLYN
	KNOTTY HAIR SALON
603	PAD THAI CUISINE
605	A & JS PUB & GRILL
607	BELLEZZA HAIR STUDIO
609	WATERFRONT COMICS
623	PAMELA GARANT
	STAN Y BEVERLY LODGE NO 108 PHA
627	MAIN STREET BAR & GRILL
700	CAST IRON GRILL & BAR
	CHOCOLATE CAFE
	DIMITRIS BY THE BAY
	EDWARD JONES FINANCIAL ADVISOR CA
	SUBWAY SANDWICHES
715	PORT OF CALL INC
718	CIH SERVICES
	MAIN STREET WEST PARTNERS



Source Cole Information Services

(Cont'd)

718	Z & Z REAL ESTATE	
110		

- 720 SOLANO COMMUNITY COLLEGE
- 801 COLLINS MUSIC & COLLECTIBLES
- 807 CITY DENTAL SUISUM
- SUISUN CITY DENTAL
- 815 CLEO ARCHIBALD JEANNIE LIEFER
- PETER DOMINGUEZ
- 901 CHRISTIAN SCIENCE CHURCH
- 902 MAEGHAN SANTA
- 907 CYNTHIA BENTHIEN
- 908 ROBERT THOMAS
- 1001 RONNIE CLARK
- 1004 DAVID MOOSE
- 1005 OCCUPANT UNKNOWN
- 1006 PATRICIA KERSTING
- 1008 LARRY SELINE
- 1009 BENJAMIN CARVER
- 1012 OCCUPANT UNKNOWN
- 1100 CARL LONEY
- 1101 MARIAN DURBIN
- 1102 OCCUPANT UNKNOWN
- 1103 TAMARA SKAREDOFF
- 1104 ANNE HARMON
- 1105 JACKLYNN HOFFMANN
- 1106 SUISUN BOOKKEEPING & TAX SERVICE THOMAS STAFFEN
- 1107 THOMAS ALDER
- 1108 OCCUPANT UNKNOWN
- 1110 KAREN SMITH
- 1111 JACOB CLARK



50	A FARNER
	A R T S AUTOMOTIVE RESEARCH & TECHNI
	ALLEN SULLIVAN
	ARTS
	AUTOMOTIVE RESEARCH & TECHNICAL SE
	BODYCRAFT COLLISION CENTER
	NEW DISCOVERIES
203	PACIFIC PIZZAS
233	CHARLES THOMAS
301	KENNETH GLICK
309	JUST GOTTA DANCE
325	LA CABANA MEXICO RESTAURANT
411	BODY RENEW MASSAGE
	DKF PERFORMANCE
	GOLDEN WEST ELECTRIC
	LIGHTHOUSE ELECTRIC
	MELODYS NAILS
	MILLENNIUM GROUP INC
	NAUTICAL HAIR SALON
	TREASURES

- TREASURES BOUTIQUE
- 419 MARY KEOGH
- 427 ALL NATIONS HOUSE OF PRAISE
- 501 CYNTHIAS WORLD OF HAIR DBS TAX & BUSINESS CONSULTANTS HOGS RACK JOYCE MCTYER MAGIC TOUCH MASSAGE MARC MORRISON NANCY MILLER PERNELL JACKSON PJS MOBILE DETAIL SERVICE SUISUN INK TAQUERIA TEPA
- 515 TRI CITY GLASS & MIRROR
- 537 ALEX PENNINGTON
- 601 GOLDEN LOTUS HEALING ARTS CENTER
- 603 PAD THAI THAI CUISINE
- 605 A & J S PUB & GRILL
- 623 BELLEZZA HAIR STUDIO PAMELA GARANT STAN Y BEVERLY LODGE NUMBER 108 PHA
- 627 MAIN 627 RESTAURANT MAIN STREET BAR & GRILL
- 715 SUISUN PORT OF CALL GROCERY
- 718 CALIFORNIA IND HYGIENE SERVICES
 CALIFORNIA PROPERTIES REAL ESTATE
 REIGNING CREATIVE GROUP
 720 SUISUN HARBOR THEATRE
- 720 SUISUN HARBOR THEATRE805 IOOF SUISUN LODGE 78



(Cont'd)

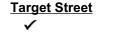
807	CARMODY MARK DDS
	SUISUN CITY DENTAL
815	CHARLIE GARRETT
	CLEO ARCHIBALD
	ROBERT RODDEN

- 901 CHRISTIAN SCIENCE CHURCH & READING R FIRST CHURCH CHRIST SCIENTIST
- 902 MADELYN MARIPOSA
- 904 DORRIS BROOKS
- 907 OCCUPANT UNKNOWN
- 908 OCCUPANT UNKNOWN
- 1000 LARRY SELINE
- 1001 OCCUPANT UNKNOWN
- 1004 DAVID MOOSE
- 1005 REGINA LUPPES
- 1006 HEADBANGERS MAGAZINE COM PATRICIA KERSTING
- 1009 OCCUPANT UNKNOWN
- 1012 HAROLD LAFON
- 1013 JUANITA HIGHTOWER
- RUNDLETTS COUNTRY CORNER WORKSHOPPE
- 1100 MARYANN TIGER
- 1101 MARIAN DURBIN MARIAN E DURBIN
- 1103 OCCUPANT UNKNOWN
- 1104 KARLA JONES
- 1105 WESLEY KING
- 1106 BARBARA STAFFEN
- SUISUN BOOKKEEPING & TAX SERVICE
- 1107 OCCUPANT UNKNOWN
- 1108 JOSHUA HUNT
- 1109 DERRICK WASHINGTON
- 1110 LAWRENCE HILL
- 1111 JACOB CLARK



-

50	ARTS
	NEW DISCOVERIES
	TIMOTHY POWER
103	ADVANCED EXPLORATION
177	CROSSLEY ENTERPRISES
	CROSSLEYS GREYHOUND BUS STTN
	GREYHOUND BUS LINES LOCATIONS
201	OCCUPANT UNKNOWN
	VIRGILS BAIT SHOP
203	FREDERICK FAIR
	PACIFICA PIZZA
300	MATTHEW LUCAS
301	BUZA FROZEN NOVELTIES
	PUERTO VALLARTA RESTAURANT
	VALLARTA PUERTO
309	JACQUIS BOUTIQUE
	JACQUIS GIFTS & DANCEWEAR BTQ
	JUST GOTTA DANCE
	OCCUPANT UNKNOWN
325	OCCUPANT UNKNOWN
	TORTELLINIS
411	BARBOZAS GOLDEN BEAR
	BRIAN ZALESKI
	CARE O CELL SKIN CARE
	CREEKSIDE CHIROPRACTIC
	GOLDEN WEST ELECTRIC
	MARTECH TECHNICAL SERVICES
	MELODYS NAILS
	NAUTICAL HAIR SALON
	SILVER SPOON
415	BALDEMAR SOLIS
	LA CABANA RESTAURANT
419	JILL KEOGH
427	VETERANS MEMORIAL BUILDING
501	DEE BS TAX & BUS CONSULTANTS
	HAIR EXPRESSO
	PAULA BLANCHARD
	REXANN CAUDLE
	THE HOGS RACK
515	
601	CYWINSKAS YANINA BALLET ACDMY
600	
603	MOCHELES SOULFOOD
607 600	
609	
600	SCNDRL WTRFRNT SALON & DAY SPA CONDOCERTSCOM INC
623	STAN Y BEVERLY LODGE NO PH A
627	ISMAEL GUILLEN
021	MAIN 627 A RESTAURANT



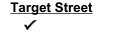
-

(Cont'd)

707	
707	
715	VICS PIONEER BAR MARGARET VEEKAMP
715	PORT OF CALL INC
717	ALL HOLISTIC
/ 1/	RONALD NIX
718	AUTO LOGISTICS SOLUTIONS
110	CALIFORNIA PROPERTIES
	CROWELL HNDRCK & PML ATTYS AT
	CROWELL PAMELA J ATTY AT LAW
	HENDRICK CROWELL
	SIMPALIFE DIGITAL DESIGN
	WHITES GRAPHICS
720	OCCUPANT UNKNOWN
•	SUISUN HARBOR THEATRE
801	CLASSIC FOUR
	MARK CARMODY
803	HALL IOOF
805	IOOF SUISUN LODGE
807	DENTAL CONSULTING SERVICES
	SUISUN CITY DENTAL
815	CLEO ARCHIBALD
	PATTY FISK
	ROBERT RODDEN
	SHARON MEARS
901	CHRSTN SCNC CHRCH & RDNG ROOM
902	MADELYN MARIPOSA
904	OCCUPANT UNKNOWN
907	OCCUPANT UNKNOWN
908	
1000	
1001	
1004 1005	JOHN RUNDLETT KAREN HURLBURT
1005	
1008	JUANITA SWITZER
1000	ROBERT UPTON
1003	LEONARD LEWANDOWSKI
1010	RUNDLETTS COUNTRY CRNR WRKSHP
1100	CARLENE HALL
1101	MARIAN DURBIN
1102	OCCUPANT UNKNOWN
1103	BUD GEBELIN
1104	MICHAEL FURMAN
1105	WESLEY KING
1106	TOMMY STAFFEN
1107	OCCUPANT UNKNOWN
1108	JAMES PITCHER
1109	HAROLD STAFFEN
	STAFFEN CONSULTING

Target Street	<u>Cross Street</u>		<u>Source</u>
\checkmark	-		Cole Information Services
	MAIN ST	2003	(Cont'd)

- 1110 LAWRENCE HILL
- 1111 JAMES CLARK



-

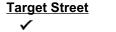
27	VETERANS MEMORIAL BUILDING
50	A & W AUTO BODY
	ALLEN SULLIVAN
	NEW DISCOVERIES
	SOLANO CYCLES
177	CROSSLEYS GREYHOUND BUS STATION
	GREYHOUND BUS LINES PICK UP & DELIVERY
201	PACIFICA PIZZA
	VIRGILS BAIT SHOP & ICE HOUSE
233	CHARLES THOMAS
301	DADS FROZEN NOVELTY COMPANY
	KENNETH GLICK
303	SECURITY PACIFIC BANK FAIRFIELD RIO VISTA OFFICE
309	JACQUIS GIFTS AND DANCEWEAR BOUTIQUE
	JUST GOTTA DANCE
325	GRIZZLY BAY BREWING COMPANY
350	RIO VISTA CITY OF LOCAL INFORMATION
411	ANDERSON ART DETAILED CONSULTING
	BARBOZAS GOLDEN BEAR
	CATHY AT THE NAUTICAL HAIR SALON
	MELODYS NAILS
	MILLENIUM GROUP INCORPORATED THE
	NAUTICAL HAIR SALON
	NOUTICAL HAIR SALON
	ROAD MATERIALS INCORPORATED
	SCARLET NAILS
	SOLANO BUSINESS NETWORK
415	
425	OCCUPANT UNKNOWN
501	
	DEE BS TAX & BUSINESS
545	PERNELL JACKSON
515	AUTO BODY WATSON
507	SUISUN BODY & FENDER WORKS
537	ALEX PENNINGTON
601	CYWINSKAS YANINA BALLET ACADEMY SOLANO CIVIC BALLET COMPANY
605	MULLINS PUB & GRILL
605 607	ANTIQUES ETC
607	
609	GREAT SUISUN COFFEE & TRADING COMPANY THE SCOUNDRALS
609	CURIOSITY SHOP THE
023	STAN Y BEVERLY LODGE NO 108 PH A
627	MAIN 627 A RESTAURANT
707	PIONEER CAFE
101	VICS PIONEER BAR
715	SUISUN PORT OF CALL GROCERY
713	LEATHER MASTERS
718	BROWN TORNAY LYNDA INS AGENT
110	



-


MAIN ST 1999 (Cont'd)

718	CALIFORNIA PROPERTIES
	CROWELL HENDRICK & PAMELA ATTORNEYS AT LAW
	CROWELL PAMELA J ATTORNEY AT LAW
	INDOFF INCORPORATED
	MURRAY WILLIAM DUNBAR ATTORNEY AT LAW
	Q E D CATALOG PRODUCTIONS
	STATE FARM INSURANCE COMPANIES BROWN TORNAY LYNDA
	TORNAY LYNDA INS AGENT
	WHITES GRAPHICS
801	COSTUMES BY JOYCE & COMPANY
805	IOOF RECREATION
803 807	CARMODY MARK DDS
007	DENTAL CONSULTING SERVICES
	SUISUN CITY DENTAL
	SUISON CITY DENTAL SUITON WAYNE DDS
815	BLANDA RODDEN
010	CHARLIE GARRETT
	CLEO ARCHIBALD
	GARY LIEFER
823	OCCUPANT UNKNOWN
823 901	CHRISTIAN SCIENCE CHURCH & READING ROOM
901 902	OCCUPANT UNKNOWN
902 904	DORRIS BROOKS
904 908	OCCUPANT UNKNOWN
1000	LARRY SELINE
1000	DAVID MOOSE
1004	REGINA LUPPES
1005	A KERSTING
1009	
1010	OCCUPANT UNKNOWN HAROLD LAFON
1012	
1013	OCCUPANT UNKNOWN
	RUNDLETTS COUNTRY CORNER WORKSHOPPE
1100	
1101	MARYANN TIGER
1101	
1102	
4405	
1105	WESLEY KING
1108	JOSHUA HUNT
1109	
1110	KAREN SMITH
1111	JACOB CLARK



-

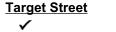
5	50	A & W AUTO BODY
		EVANS SURVEYS
		JIMS APPLIANCE
		NEW DISCOVERIES
1	177	GREYHOUND BUS LINES
-		
	201	VIRGILS TACKLE BOX
3	301	DADS FROZEN NOVELTY CO
		PUERTO, V
		SUISUN LIQUORS
3	309	CAROUSEL FURNITURE & ANTIQUES
		SUISUN AUCTION CO
4	111	GOLDEN WEST ELECTRIC CO
		LYNDA TORNAY
		MELODYS NAILS
		NAUTICAL HAIR SALONS
		RELIABLE BUILDING MAINTENANCE
		STATE FARM INSURANCE
		SUNSET REALTY
		TAX CLINIC INC
4	115	LA CABANA RESTAURANT
		OCCUPANT UNKNOWNN
4	119	FARRELL, P M
		LOVE, JAMES
		SUISUN TRAILER PARK
		WILLIAMS, CAROL R
	127	VETERANS MEMORIAL BUILDING
5	501	BABS DELTA DINER
		ILLUSTRA HAIR DESIGNS
		SUISUN CITY FLORAL
		WHITE, M J
	515	WATSON AUTO BODY
6	501	YANINA CYWINSKAS BALLET
6	605	MULLINS PUB & GRILL
6	607	FOXHOUNDS ANTIQUES
		INTERIOR SOLUTIONS
6	609	SCOUNDRALS
6	623	CURIOSITY SHOP
		L & J ANTIQUES & COLLECTIBLES
		STAN Y BEVERLY LODGE
6	627	MAIN 627 A RESTAURANT
7	701	MARGARITAS VILLAGE
7	711	PARKERS OLD TOWN TAVERN
7	714	SOLANO COUNTY MOSQUITO DIST
7	715	SUISUN PORT OF CALL GROCERY
7	717	LEATHER MASTERS
7	718	KENNETH F COHO
7	720	MCLAUGHLIN, L L
8	301	COSTUMES BY JOYCE & CO



-

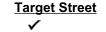
(Cont'd)

DENTAL CONSULTING SVC
SUISUN CITY DENTAL
FISK, PATTY
FIRST CHURCH CHRIST SCIENTIST
OCCUPANT UNKNOWNN
LANGSTON, SUSAN
OCCUPANT UNKNOWNN
OCCUPANT UNKNOWNN
OCCUPANT UNKNOWNN
SILVA, KAREN
HURLBURT, KAREN E
BECK, TIMOTHY J
HULSE, RICK
RUNDLETTS COUNTRY CORNER
HALL, CARL E
OCCUPANT UNKNOWNN
OCCUPANT UNKNOWNN
GEBELIN, BUD
BRUCE, EDWARD
OCCUPANT UNKNOWNN
STAFFEN, TOMMY R
OCCUPANT UNKNOWNN
SLAYTON, MICHAEL D
THOMPSON, TAYLOR
CLARK, GLORIA



-

50	A&W AUTO BODY
	JIMS FURNITURE&APPL
	NEW DISCOVERIES
201	VIRGILS BAIT SHOP
201	MONEY SAVER PROMOTN
203	TRI CITY GLASS
209	CAL ROOFING SYSTEMS
215	
301	DADS FROZEN NOVELTY
	PUERTO VALLARTA
	SUISUN LIQUORS
309	
411	GOLDEN WEST ELEC CO
	MELODYS NAILS
	NAUTICAL HAIR SALON
	RELIABLE BLDG&MNTNC
	STATE FARM INS AGNT
	TAX CLINIC INC
415	LA COPA DE ORO
	LACOPA, DE O
419	SUISUN TRAILER PARK
426	SHELDON ASPHLT MNTC
427	VETERANS MMRL BLDG
501	BABS DELTA DINER
	ILLUSTRA HAIR DSGNS
	LOPEZ, RUDY
	SUISUN CTY FLORAL
	THOMPSON, R L
515	SUISUN BODY&FNDR WK
	WATSON AUTO BODY
605	MULLINS PUB&GRILL
607	FOXHOUNDS ANTIQUES
609	SCOUNDRALS
618	A CENTURY AGO ANTQS
623	CURIOSITY SHOP THE
	STAN Y B LDG NO 108
627	627 MAIN A RESTRNT
110	
	,
700	
720	
	SUISUN AUCTION CO
627 701 706 707 711 714 715 717 718 720	627 MAIN A RESTRNT ZOWIES FURNITURE FRGHT SLS VICS PIONEER BAR STELS GOLDEN YEARS SOLANO CO MOSQUITO SUISUN PORT GROCERY LEATHER MASTERS COHO KENNETH F ATTY COHO, KENNETH F ATTY COHO, KENNETH F KAUFMAN DIANNE&ASC WILK NESSA L LCSW QUALITY NEW&USED SUISUN AUCTION CO



-

(Cont'd)

801	COSTUMES JOYCE&CO
803	I O O F HALL
805	EDS RECORD RACK
807	DENTAL CNSLTG SERVS
	SUISUN CTY DENTAL
815	HERBAUGH, ARLYS
901	FIRST CH CHRIST
908	GRABLE, RICHARD W
1004	KARP, DEBRA
1009	COCHRAN, AUBREY R
1013	RUNDLETTS CNTRY CNR
1100	HALL, CARL E
1101	DURBIN, MARIAN
1103	GEBELIN, BUD
1104	BRUCE, EDWARD
1106	STAFFEN, TOMMY R
1108	SLAYTON, MICHAEL D
8152	WOODE, MICHAEL W

Target Street ✓ Cross Street

-

Source Polk's City Directory

141		
ADRONE DR-Contd	301a Suisun Liquors 426-5415	
186 Walker David J @ 426-0660	301b City Rock Cafe 429-9384	
192 Albert Karl J @ 429-9670	301c Shamieh Realty 426-3100	
98 Vogelpohl John M @ 425-2823	301d Vacant	
04 Tucker Joseph F Jr @ 425-0787	SPRING ST BEGINS	
210 Sproule Paul W @ 429-1359	309 Verdel's Ceramics 422-7322	
13 Davis Robt G 426-2695	325 U S Postal Serv (Suisun City) 425-5447	
16 Bell Myron G @ 426-1530	LOUISIANA ST INTERSECTS	
19 Paulson Emmet 425-7241	108	
22 Mc Call James T @ 422-1644 25 Wong Joy @	LOUISIANA ST INTERSECTS	
28 Sweeney Jerry R .	400 Miracle Auto Body 427-3712	
231 Ramires Michl J 425-8573	400a Vacant	
CALAVERAS DR INTERSECTS	411 Always Remember With Love florist	
	428-3363	
17	Golden West Electric 425-0617	
AGELLAN RD -FROM 1 NORTH OF	Reliable Building Maintenance Co	
1906 W TEXAS ST SOUTH	425-0373	
	C Nautical Lady Salon beauty salon	
ZIP CODE 94533	425-1152	
49 No Return 89 Sleepy Hollow Motel 425-6722	State Farm Insurance 426-6352	
HAMILTON DR BEGINS	415 Lamplighter tavern 422-9929 418 Sheldon Asphalt Maintenance 429-5100	
SERRANO DR BEGINS	419 Suisun Auto & Trailer Park 428-9452	
53 Motel Six 427-0800	1 Vacant	
*Coleman Ronald	2 Cline Lillian	
390 Bonser's Automotive 425-4464	3 Ward Jas	
394 Big Top Corp camper shells retl	4 Demond Arlene V	
426-2048	5 Beal Ted	
199 Hopkins Steve Honda 427-1000	6 Vacant	
RALIEGH DR INTERSECTS	7 Demores Steven	
	8#Short Janice	
112	9#Holst John 422-6893	
IAGNOLIA CT -FROM 2944 JUNIPER ST WEST	10 Nolan Danny 425-5728	
SI WEST	11 No Return 12mMartinez David T	
ZIP CODE 94533	13*Ross Tom J 428-9452	
Original Bud @	426 Sheldon Oil Co Inc road oil butane-	
01 Morgan Jerry D @ 429-2734	propane 425-2951	
06 Alu Alex J @ 422-2546	Sheldon Oil Co (Tire Shop)	
07#Biard Brens	Sheldon Gas Co 425-2951	
09★Miller Pat Mrs	427 American Legion 428-9663	
12 Ownbey Steven J @ 429-4169	American Legin Auxuillary 428-9663	
3 Carper Winfred G @ 422-7940	Veterans Memorial Bldg (Meeting Hall)	
8 Daily Donna Mrs	428-9663	
19★Denning Edgar 24 West Harold L 429-3494	Disabled American Veterans V F W Simmons Sheldon Post No 2333	
5 Burrell Mark @	ladies auxilliary 864-0971	
0 No Return	Amvets 429-4583	
I Schnaitmann Paul 422-9112	COMMON ST ENDS	
6 Townsend Fred F @ 429-2860	501 Main Street Designs beauty salon	
7 Nam Yong Hui @ 426-3319	422-0411	
	Crystal Apartments	
16	501c Thompson Mary J 427-3954	
AIN ST (SUISUN CITY)-FROM 101	501d Country Kitchen restr 422-6530	
UNION AV SOUTH	501f No Return	
ZIP CODE 94585	501g#Yorks Jerry 429-8163	
	501h Cloud R 501i No Return	
OHIO ST BEGINS DENVERTON RD BEGINS	5011 No Return 501j Roberts Rocky	
outhern Pacific Transportation Co 425-4791	501k No Return	
Virgil's Bait Shop 425-5518	505 Sheldon Oil Co (Garage) 425-2955	
Ba No Return	515 Watson Auto Body repr 427-2417	
3b Middleton Gloria	522 Vacant	
5 Solano Vending Co 425-8511	SACRAMENTO ST INTERSECTS	
9 Home & Auto Glass Co 426-6184	No.	
1 Suisun Property Maintenance 428-0141	18	
Custom Overhead Door 429-1524	SACRAMENTO ST INTERSECTS	
5 La Pheatt Carpets fl covering ret	601 Sound Bank The recording studio	
429-5236	505 Sheldon Oll Co (Garage) 425-2955 515 Watson Auto Body rept 427-2417 522 Vacant SACRAMENTO ST INTERSECTS 601 Sound Bank The recording studio 428-0230 605 H Low Lownes 425-7319	
FLORIDA ST BEGINS	605 H-Jay's Lounge 425-7319	

Target Street ✓

Cross Street

-

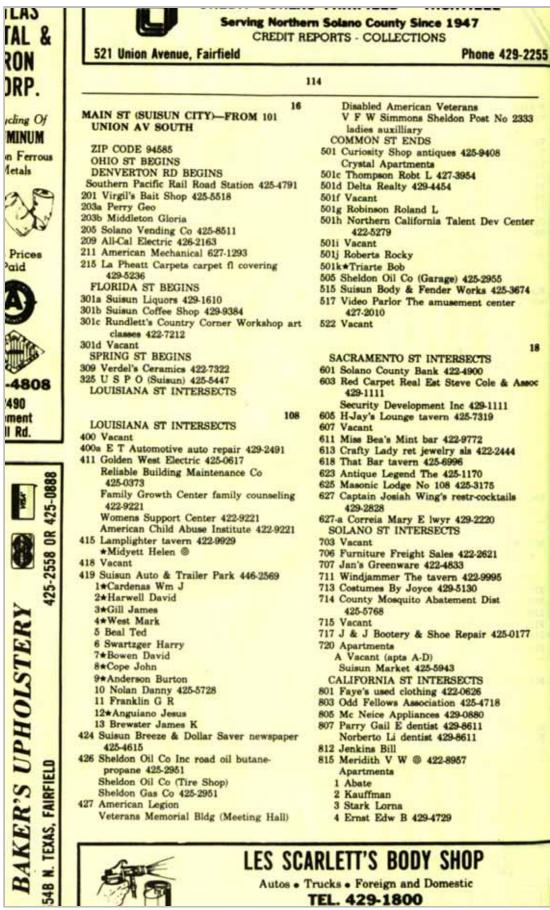
Source Polk's City Directory

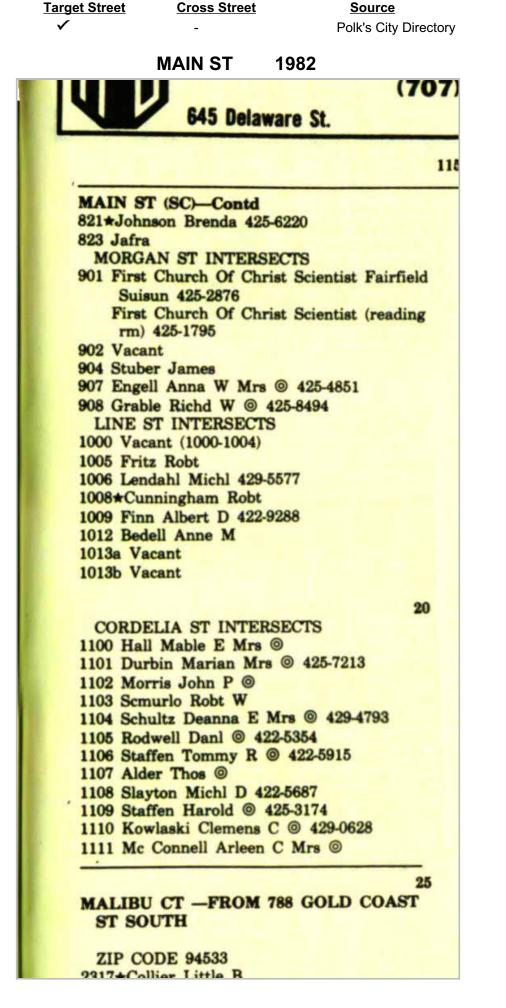
	MAIN ST	1987	
200	cruises business travel a priority	1-800-782-1800	
mes-	142		
rald	MAIN ST (SC)-Contd	1104 Bruce Edw @ 429-4793	
4-2-2	607 Vacant 611 Miss Bea's Mint bar 429-5517	1105 Rodwell Dani @ 422-5354 1106 Staffen Tommy R @ 422-5915	
	613 Crafty Lady ret jewelry sls 422-3355	1107 Alder Thos D @	
4	Tiger Loans 422-3355 618 Ice House antiques 426-6055	1108 Slayton Michl D @ 422-5687 1109 Staffen Harold @ 425-3174	
	623 Curoisity Shop antiques 425-9408	1110 Kowalski Clemens C @ 429-0628	
	625 Masonic Lodge No 108 425-3175 627 Josiah Wings restr-cocktails 429-2828	1111 Mc Connell Arleen C Mrs @	
-	SOLANO ST INTERSECTS 701 First National Bank Bar & Cafe restr	MALIBU CT -FROM 788 GOLD COAST	
27 . 20	429-2235	ST SOUTH	
8- 8 I	706 Furniture Freight Sales 422-2621 707 Vic's Pioneer Bar 425-6996	ZIP CODE 94533	
& Napa	711 Stel's Golden Years tavern 429-8632	2317 Stoddard Wm H @ 428-4229	
s Morning	713 Vacant 714 County Mosquito Abatement District	2318 Schumacher S K @ 425-3698 2337 No Return	
uspaper	425-5768	2338 Cochran M D	
The second	715 Suisun Port Of Call Grocery 429-5016 717 J & J Bootery & Shoe Repair 425-0177	2357 Bartlett David @ 425-2189 2358 Thompson Brad R 426-1302	
-3150	718 Bio Medical Exports Inc medical	2377 Albin Walter @ 425-8380	
2 7 8.	exporters 425-1015 720 Yorkie Distributors confectionery distrs	2378 Vargas Joe M 429-1675 2398 Miller Sandy K Mrs @	
440	422-7362		
la Pkwy.	Apartments A#Borchers Peggy	MALLARD CT -FROM 2200 BLK CLAY	
BJO, CA.	B#Fields Mike 422-4949	BANK RD WEST	
4590)	C#Jackson Glenn B 426-6821 D Thompson Wm A 429-4587	ZIP CODE 94533	
	CALIFORNIA ST INTERSECTS	1215 Rausch Randy R 429-0664	
	801 Costumes By Joyce's & Co 429-5130 803 Odd Fellows Association 425-4718	1216 Carr Dallas O @ 422-7613 1221 Lipps Loren W	
- · · · ·	805 Ed's Record Rack record sls 427-2577	1222 Hoffman Dennis R @ 425-5598	
1 585	807 Dushkin Elliott S dentist 429-8611 Beatie Ken H dentist 429-8611	1227 Stephens Randi @ 426-2138 1228 Bippus Jesse L @ 425-2238	
236	815#Herbaugh Alice @ 422-2264	1233 Dietz Anna M Mrs @ 422-3243	
421	Apartments 1 Bauer Steven	1234 No Return 1239#Herbaugh James	
104-D Sunset Suisun, CA 5 Tel. 427-2	2 Woode Michl W 426-0626	1240 Scruggs Frank M @	
104 S	3 Woode Walter B 426-3659 4 Liefer J	CLAYBANK RD INTERSECTS	
	821 Vacant	136-B	
688	MORGAN ST INTERSECTS 901 First Church Of Christ Scientist Fairfield	MAMMOTH WAY (SUISUN CITY) FROM WALTERS RD EAST 1 NORTH	
hant A 95 0305	Suisun 425-2876 First Church Of Christ Scientist	OF SCANDIA RD	
47-C	(reading rm)	ZIP CODE 94585	
0 1 0	902 Vacant 904 No Return	WALTERS RD INTERSECTS	
673 Vaci	907 Dixon Mike @ 425-4851	122	
	908 Grable Richd W @ 425-8494 LINE ST INTERSECTS	MANGELS RD (SUISUN CITY)-FROM LOPES RD WEST	
8-1	1000 Haber Robt J	And the second	
SIAVI	1001#Nero John 426-3290 1004#Hudson Connie	ZIP CODE 94585	
TO E	1005 No Return 1006 No Return	26	
23	1006 No Return 1008 Cunningham Doris A Mrs	MANKAS BLVD -FROM INTERSTATE HWY 80 WEST 1 NORTH OF TRAVIS	
34	1009 Finn Albert D @ 422-9288	BLVD	
SAL SAL	1012 Felder Horace A 1013a Rundlett's Country Corner Workshoppe	ZIP CODE 94533	
SSC SSC	art instr & sch 422-7212	LIGHTHOUSE DR BEGINS	
SEED	1013b*Ludford Joanne CORDELIA ST INTERSECTS	2400 No Return 2401 Nokes Derek J @ 425-4327	
Q SH Y	A DESCRIPTION OF THE OWNER OF THE	2407 Day David P @ 425-4807	
S X N	CORDELIA ST INTERSECTS 20	2410★Heard Mildred M @ 427-0664 2413 Eckhouse Grace B Mrs @ 429-9162	
≶ ĕ	1100 Hall Mable E Mrs @ 425-3501	2413 Ecknouse Grace B Mrs @ 429-9162 2419 Shepard Ralph N @ 422-1230	
REC	1101 Durbin Marian E Mrs @ 425-7213 1102 Morris John P @	2424 Berkich Michael @	
	1102 Morris John P @ 1103#Gebelin Bud H @ 429-3362	2425 No Return 2438 Vacant	
	the set instant the set of the set of the		

Target Street

Cross Street

Source Polk's City Directory





Target Street **Cross Street** Source Polk's City Directory MAIN ST 1977 SERRANO DR BEGINS 2353 Motel Six 422-4060 *****Alton Robt 2394 Lawn Sprinklers Inc 16 MAIN ST (SUISUN CITY) FROM 101 UNION AV SOUTH **ZIP CODE 94585** OHIO ST BEGINS DENVERTON RD BEGINS 201 Virgil's Bait Shop 425-5518 203a★Lewis John E 203b Vacant 205 Solano Vending Co 425-8511 206 Vacant 209 Ritchie A D Distributing whol wine & ice distrs 425-4757 213 Vacant 215 Nu-Rich Cabinets 422-3700 225 Vacant FLORIDA ST BEGINS 301a Suisun Liquors 429-1610 **301b** Paddington Station gifts 425-0854 301c Rundlett's Country Comer Work Shoppe hydracal ceramics 422-7212 301d Berger's Upholstery 422-5310



<u>Cross Street</u>

-

<u>Source</u> Polk's City Directory

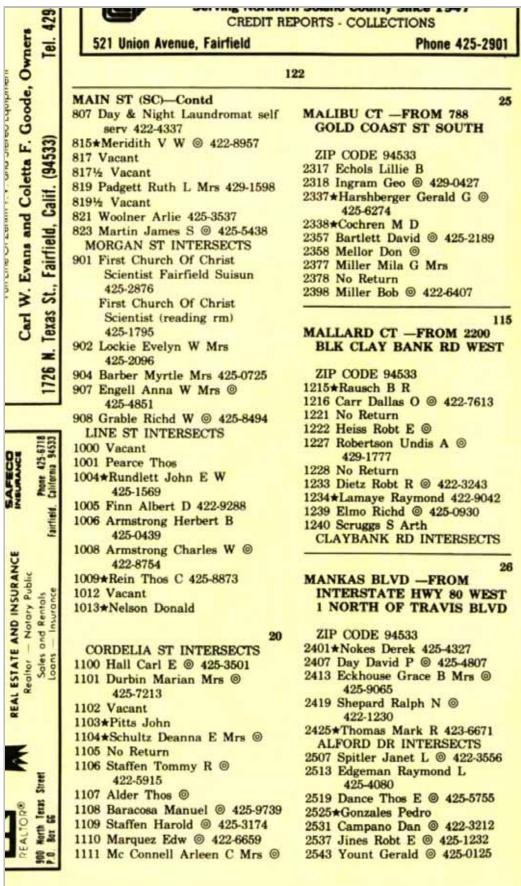
MAIN ST 1977

112	21	
1127 North Texas Street (ACRO)	501h*Chisamore Darlene	MAIN ST (SC)-Contd
⊒	501i*Mueller C	SPRING ST BEGINS
	501j Roberts Rocky	309 Verdel's Ceramics 422-7322 325 U S P O (Suisun) 425-5447
Xa	501k Roberts Walter Jr 505 Sheldon Oil Co (Garage)	000 0 0 1 0 (Sulaun) 420-0447
5 0	425-2951	108
	515 Suisun Body & Fender Works	LOUISIANA ST INTERSECTS
OSS P	425-3674	400 Best Gas Station 429-1221
-	522 Rooney's Texaco Service	400a Harlin's Auto Service 429-1221
ACROSS FROM CHURCH)	425-9962 SOLANO ST INTERSECTS	411 Golden West Electric 425-0617
£	Sound of Interdecto	Reliable Building Maintenance
La Contra	18	Co 425-0373
E.	SACRAMENTO ST	Reliable Plumbing Maintenance 425-2417
-	INTERSECTS 601 Bank Of Fairfield (Suisun Br)	American Child Abuse
ho	422-4900	Prevention Society 422-9221
Phone 422-8846	603 Security Development Inc real	Gert's Camping Center
42	estate	429-3255
	605 H-Jay's Lounge tavern	415 Lane Marie
	425-7319 607 Vacant	418*Gurry Steve 419 Suisun Auto & Trailer Park
	611 Miss Beas Mint bar	425-8353
	613 Suisun's Cab Co 425-5911	1*Anderson J
	615 Garage Sale The used furn	2 Captain Louie
5	422-1726	3★Kramer Lonni 4★Whitney Ronald
8	617 Apartments 1 Vacant	5 Vacant
×	618 That Bar tavern 425-9925	6+Wright Wilbur
1700 W. Texas St.	619 Elmo's Club pool & billiards	7*Reid Barry
12	425-5166	8*Wommack Scott
\$	623 Antique Legend The	9 Prosser David 10*Nolan Danny
419	625 Masonil Lodge No 108 627 Other Place The tavern	11 No Return
6	425-9829	12 Pearsall Margt 422-8824
SAL	SOLANO ST INTERSECTS	13 Brewster James K
ES	703 El Gran Ta Patio restr	423 Bill's Key & Locksmith Shop 422-6478
	706 Furniture Freight Sales 422-2621	424 Remco Incorporated genl
Ř	707 Suisun Self Defense Institute	contr 422-4740
≦	gymnasium 425-8754	425 Trumbull's Refrigeration
E H	711 Lovie's Club tavern 422-9971	Equipment & Service Co
70	713 Curiosity Shop used furn	425-3393 426 Sheldon Oil Co Inc 425-2951
EZ	714 County Mosquito Abatement Dist 425-5768	Sheldon Oil Co (Tire Shop)
SERVICE - RENTALS	715 Union Hall	Sheldon Gas Co
LS	717 J & J Bootery & Shoe Repair	499 Veterans Memorial Building
	425-0177	COMMON ST ENDS
	720 Campos Food Fair Inc No 3	501 California Hospital & Medical Supplies 422-2122
_	gro 422-4101 CALIFORNIA ST INTERSECTS	Crystal Apartments
Tel. 422-3754	801 Faye's used clothing 422-0626	501c*Pierre Steve
4	803 Odd Fellows Hall 425-4718	501d Louis Cafe 425-1066
12	805 Instruments Communications	501f Powder Horn The gunsmith
	Electronics Appliances	422-7476

Target Street ✓ Cross Street

Source Polk's City Directory

MAIN ST 1977



Target Street Cro	oss Street	Source	
✓	-	Polk's City Director	rv
			3
IIAM	N ST 1973	}	
			1
"WE SPE	CIALIZE IN LAND"		we
	HONE 425-1001	Canal State	Н
2255 NORTH TEXAS STREET		FAIRFIELD 94533	You
	1.000		aı
SUISUN CITY DIREC	13		Feel1
SUSON CITY DIREC	TORY OF HOUSEH	IOLDERS	With
LOUISIANA ST (SC)-Contd		D Distributing	Pro
1 * Blake Ila 2 * Gardner Dennis	shasta be 425-4757	verage & ice distrs	Pla
3 * Carter Joseph	213 Mitchell-F	lanagan	Pro
4 * Talley Harold S		ion Co genl contr	
811 Apartments	425-0740	- Linete 400 0700	4
1 * Smith Dan 2 * Howard Martin		abinets 422-3700 arage 425-2044	
3 * Moten Betty	FLORIDA ST	INTERSECTS	
4 * Ponson Calvin	225 * Mauro An		
812 Apartments		INTERSECTS tationers 422-4350	
1 Vacant 2 * Maxwell Kenneth		(Suisun) 425-5447	
3 * Sparks Thelma		ST INTERSECTS	
4 * Ebaugh J M	400 A & M At gas 425-3	ato Service Center	
813 Apartments		est Electric 425-0617	
1 Vacant 2 Lewis Cornelius		uilding Maintenance	11 L.
3 * Chargois John	Co 425-03	Contraction of Contraction	
4 * Smith Ralph	Reliable P Maintena	nce 425-2417	
814 Apartments 1 Vacant	Family Pla	anning Clinic	
2 * Mainoe Roger	425-1071 Suisup Vo	uth Council	
3 Vacant	422-4803	util Council	
4 * Mathews Tracy	415 Top Notch		-
815 Apartments 1 * Harrison John H	415b Nolan Da 415c * Bolen K		GUAR4
2 * Mc Bride Linda	418 * Lewis A		RES
3 Vacant	419 Suisun Au	to & Trailer Park	nE3
4 Vacant	423 Good Eart 424 State Farn		N
816 Apartments 1 Vacant	424 State Farm 422-1470	insurance	Cont
2 * Ricks Peter	425 Trumbull's		
3 Vacant		nt & Service Co	24 .1
4 * Taylor Walter	425-3393 426 Sheldon O	il Co Inc 425-2951	HEI
817 Apartments 1 Vega Ortega	Sheldon O	il Co (Tire Shop)	
2 * Light James		Memorial Building	Tir
3 * Johnson Anthony		Episcopal Church T INTERSECTS	C1.2
4 * Johnson Carolyn		ds & Ambulance	10
		ick rm sup 422-2120	Sa
MAIN ST -FROM 101 UNION	501c Haines D	avid E 425-4703	0
AV SOUTH CONTINUATION	501d Vacant		1738
OF UNION AV	501e * Henders		Texas
ZIP CODE 94585	501-f * Apple C 501g * Comoe H	harles 422-2120 Betty	Fair
200 Cal Sample (Whse)	501h * Wade R	ex P	94
201 Virgil's Bait Shop 425-5518	501i * Nelson I	zeung	54
203 Vacant 205 Solano Vending Cigarette	501j * Moore Jo 501k * Kershav		PH
Service 425-8511	505 Sheldon O	the second se	422-
			466-

	arget Street Cross Street	<u>Source</u>		
	✓ <u>-</u>	Polk's City Directory		
	MAINST	1973		
		Information of the Restored Street -		
FAIRFIELD		MOVING - STORAGE Us Collect 425-6756		
AIR	1336 WOOLNER AVENUE	FAIRFIELD 94533		
al Service	R L POLK & CO'S			
al s				
a lio	MAIN ST (SC)-Contd 515 Suisun Body & Fender Works	817 Brown J D 422-5632 817 ¹ / ₄ * Metts Marie		
-5889	425-3674	819 Vacant		
N NO	522 Danny's Texaco Service 425-7548	819b * Koch Mayme V 425-2116		
42.8	420-1040	821 * Woolner Arlie 425-3537 823 Martin James S @ 425-5438		
	18	MORGAN ST INTERSECTS		
0 a	SACRAMENTO ST INTERSECTS	901 First Church Of Christ		
E	cor Bank Of America National	Scientist Fairfield Suisun 425-2876		
	Trust & Savings Assoc	First Church Of Christ		
-is	425-2936 605 H-Jay's Lounge tavern	Scientist (reading rm) 425-1795		
E II	425-7319	902 Vacant		
Advertising 843A JEFFERSON STREET	607 Stets Max 425-0424 611 Miss Bea's Mint Cafe tavern	904 Barber James 425-0725		
SON	425-9901	905 Christian Science Reading Room		
E C	613 Gary's Record & Tapes	907 Engell Carl C @ 425-4851		
P	422-1726 615 Players Boutique gift shop	908 Grable Richd W @ 425-8494 LINE ST INTERSECTS		
8431	617 Apartments	1000 * Stenson Wm O 425-7037		
-	1 Mc Bride Thos	1001 Vacant		
	2 Vacant 3 Brown Charlie	1004 Cesari Guido F 425-4295 1005 Vacant		
8	4 * Woodrow Reed	1006 Vacant		
125-671	5 Vacant 618 That Bar tavern 425-9925	1008 Armstrong Charles W @		
	619 Elmo's Club pool & billiards	422-8754 1009 Attinger Maud @		
	425-5166	1012 Vacant		
÷	623 Suisun Bargain Place 422-0400	1013 * Randall Dixie		
	627 Sterling's Tavern 425-4017	2		
	SOLANO ST INTERSECTS	CORDELIA ST INTERSECTS		
	703 Limit The tavern 425-9845 707 Suisun Self Defense Institute	1100 Hall Carl E @ 425-3501 1101 Durbin Donald D @		
	gymnasium 425-9902	425-7213		
Pie Pie	711 Joe's Club tavern 713 Vacant	1102 Lynn Verdon @		
latary Pu A Rentals Insurance Fairfie	714 County Mosquito Abtement	1103 * Humphrey Wm 425-3166 1104 * Swartz Robt @ 422-1733		
- Notary P and Rental - Insurand	Dist 425-5768	1105 Mc Cartney Mae M Mrs @		
Z	715 Palmer's Second Harl Store 422-3717	425-4449 1106 Staffen Tommy @ 422-5915		
Realtor — Notary Public Sales and Rentals Loons — Insurance	717 J & J Bootery & She Repair	1107 Alders Thos		
Sale Sale Loan	425-0177	1108 Baracosa Manuel © 425-9739		
e e	720 Campos Food Fair Incgro CALIFORNIA ST INTERSECTS	1109 * Dionne D J 1110 Vacant		
i i	801 Consolidated FurnitureT V &	1111 Mc Connell Arleen C Mrs @		
Str	Appliances (Whse) 4264011 803 Odd Fellows Hall 425-718			
50	805 Instruments Communications	MAPLE ST -FROM SCHOOL		
Te	Electronics Applianceswhse	ST EAST		
hit was	807 Day & Night Laundromt self serv 425-9989	ZIP CODE 94585		
900 North Texas Street	815 Vacant	224 Under Constn		

Target Street

Certified Land Appraisers

III

2

Insurance

.

Builders .

Home

Custom

Brokers

Estate

Real

.

5

get Complete Information

Vacant

Cross Street

Source

Polk's City Directory MAIN ST 1968 SUCCESS ASSOCIATES 422-23 Henry Liggins, Jr., Fairfield Representative 48 "C" Waterman Park, Fairfield-Call 422-3196 For Types PHONE Appointment-Berkeley Office 2831 7th St., Phone 843-8884 419 Suisun Auto & Trailer Park 425-6315 Louisiana-Contd **812 Apartments** Fiegener Wm 425-3651 Vacant 423 425 'Trumbull's Refgr & Equip Serv Co 425-3393 426 Pacific Western Eng 2 Vacant 3 Glover Walter 4 Piotrowski Edw A CALIFORNIA Contrs Inc road & sts Street continued 425-2951 813 Apartments 1 Ryenhardt Thelma 425-430 Sheldon Gas Co Inc 425-2951 6120 2 Turner John 425-2109 3 Vacant **Common intersects** FAIRFIELD. 499 Veterans Mem Bldg 4 Leseberg John jr Am Legion Auxiliary 814 Apartments Am Legion Reams Post 1 Hunt R T 425-1496 2 Simons David 182 Suisun Southern Baptist 3 Gullman Edw B 4 Jones James R Mission STREET Vets of Foreign Wars 815 Apartments Simmons Sheldon Post **Gilmore** James 2 Sears Amos 3 Goethe Eug 422-1166 501 Patient Aids sick rm equip MISSOURI 422-2120 4 Vacant **Crystal Apartments** 501c Bryan Paul C jr 425-5111 **816** Apartments 501d Vacant 1 Benford J R 2 Rogers Clyde 501e-f Lacy Larry R 501g Savage John G 501h Canupp Floyd 501h Magee Greg A 3 Strait Gilbert J 425-8713 4 Medlin Don 425-1644 501j Johnson Raymond E 501k Rabeanu Jerry 505 Sheldon Oil Co (whse) 515 Suisun Body & Fender Wks 425-3674 Street continued 817 Apartments 1 Vacant 2 Averiette J L 3 Aherns Isaac 4 Price Williams 522 Marquez Texaco Serv 425-16 6466 MAIN - From 101 Union av south, continuation of Union Sacramento intersects sw cor Bk of Am Natl Trust & Sav Assn 425-2936 av 104 Allied Van Lines Agcy 603 Lacy Constn Co 425-8526 Suisun Paint Store 425-(stge) McGee Van & Stge Co 9526 (stge) Whse Trans Corp (stge) 201 Virgil's Bait Shop 425-5518 604 Vacant 605 H-Jay's Lounge tavern 425-7319 203 Haverland John L 205 Solano Vending Mach 425-606 Elmo's Barber Shop 425-3127 8511 607 Stets Furn Repr @ 425-209 Huck Bros beer distrs 0424 firm 425-4757 Stets Max 213 Vacant 608 Macedonia Ch of God In 215 Fairfield Suisun Moving Christ Co 425-9551 Global Moving & Stge 611 Jimmie's Mint Cafe tavern 425-9001 P 613 Ray's-Tronics TV repr 425-9551 425-1433 Florida intersects 225 Maure Arend 425-7279 615 Foreign Car Parts 425-Arkansas intersects ne cor Sheldon Oil Co (yd) 309 Suisun Valley Model Car Raceways 422-1988 325 US Post Ofe 425-5447 8095 erson 617 Apartments 1-2-3 Vacant 4 Vacant 5 Ghiorzo Joseph F 618 Target Club tavern 425-9995 619 Elmo's Club billiards 425-Louisiana intersects Ô. 400 Day's Flying A Serv Sta gas 425-4713 5166 623 Masonic Bidg 425-3175 Sulsun Lodge No 55 F&AAM 627 Sterlings Tavern 425-4017 rear Ruboski John 411 Golden West Elec contr 425-0617 63 415a Top Notch Cafe 425-5729 415b Nolan Danl P 701 Vacant 703 Limit The restr 425-9845 415c Mashburn Louis V @ 425-SШ 6315 707 Tiare's Hula & Tahitian 418 Vacant

4389976.5 Page: A24

Dance Studio 425-9902

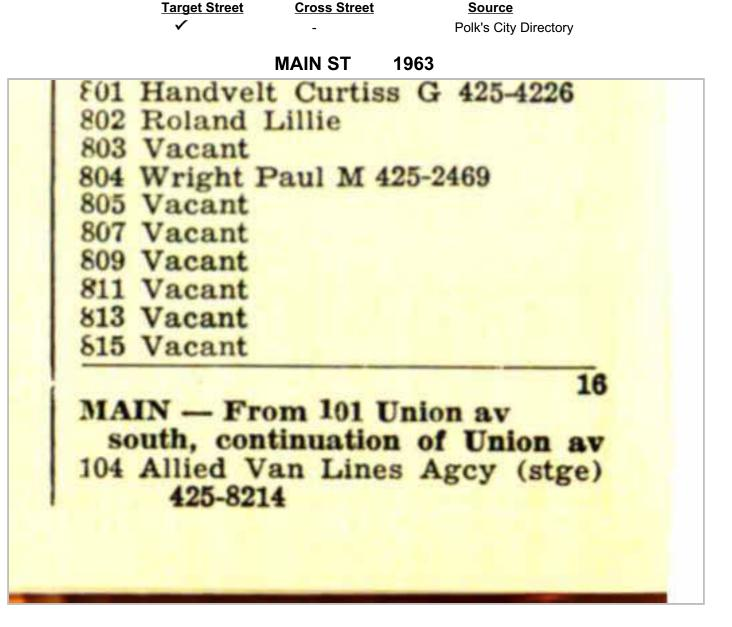
18

Target Street

Cross Street

Source Polk's City Directory

MAIN ST 1968 MONEZ FORD FAIRLANE-FORD-FALCON-THUNDERBIRD-MUSTANG Parts-Service-Body Shop-New and Used Cars-Leasing and Rent-A-Car Phone 425-4616 1350 North Texas Street, Fairfield Main-Contd 1105 McCartney Wm A @ 425-Suisun Self Defense Insti-4449 tute 425-9902 w 1106 Castro Robt A @ 425-9313 1107 Horn Willis H 425-7275 1108 Baracosa Manuel @ 425-711 Harmony Club tavern 425-A 9874 713 Hod Carriers & Genl Labor-ers Local No 326 425-2800 714 County Mosquito Abatement 9739 Line 1109 Cornett Hollis C 425-3643 and 1110 Earp Danl P 425-6294 425-5768 1111 McConell S W @ 425-2308 М 715 Vacant 20 717 Huffman's Shoe Store & Repr F MAPLE — From 1161 Washing-ton east 425-0177 720 Suisun Mkt 425-9543 720a Saenz Joe M 425-0312 720b Hagendorpher Joseph E 200 Binford Danl L 201 Booker James J 425-1972 202 Wilridge Lexsee 425-4817 203 Thomas Lorenza F 425-8963 204 Mitchell Roma Mrs 425-3649 205 Vacant 720c Howard Herbie L Lum 720 No return 721 White Elephant Store The of F 425-5870 206 Bennett Rawlvan 425-8920 207 Vacant **California** Intersects 801 Vacant 803 Odd Fellows Hall 425-4718 208 Vacant 209 McNeil Clifton 210 Williams Curtis E Crystal Rebeckah Lodge No 46 16 211 Grosse Emanuel D Improved Order of Redmen Te Apache Tribe No 290 Pythian Sisters Lodge No 212 Hall Donald E 425-9050 213 Jackson Richd E 139 214 Ruiz Juan 425-6820 215 Vacant 42 Solano Centre Encampment Suisun Council 205 Degree 216 Bernstine Cleophus 425-0862 217-218 Vacant of Pocahontas 219 Wates Orval Suisun Lodge No 78 (IOOF) 220 Vacant 805 Vacant 221 Buza John E 807 Day & Nite Laundromat 222 Etter Ernest J 425-1104 425-9989 223-224 Vacant 815 Koch Lenora D Mrs @ 425-225 Holdon Cleveland 2116 226 Washington Emy Mrs 817 Vacant 227 Smith Millard L 422-0248 228 Holmes Douglas 817 ½ Vottero Kelly M 819 Elberfeld Albert 229 Washington Robt M Orth Darrell W 425-2438 821 Wooliver Arlie F © 425-3537 823 Martin James S © 425-5438 230 Vacant 231 Young Robt L REALTOR 232 Stinger Earle B Morgan intersects 901 Christian Science Soc Ch 283 Thomas Milton V 425-5328 234 Martin Ralph A 425-2876 235 Rinehart Henry R 425-7111 236 DeWitt Viola A 422-1603 902 Kistler James 904 Leiby Dean D Weathers Geo E 425-4721 237 905 Christian Science Reading 238 Vacant Rm 239 Brown John C 240 Colbert Theophus 425-1903 907 Engell Carl C @ 425-4851 908 Grable Richd W @ 425-8494 241 Vacant Line intersects 242 Borchers Marcia S Mrs 425-1000 Castro Simon 425-9148 1001 Hindman E B 1004 Baciarini Victor P © 425-7409 243 Limlis Vorice Mrs 422-2532 244 Looze Lawrence D 425-7448 245 Spells James N 425-0392 246 Tunstall Robt W Fairfield, Phone 4295 1005 Wells Ruby 1006 Vacant 247 No return 1008 Armstrong Chas W @ 249 Bryson Melvin J 425-6270 1009 Bayona Frank F @ 425-251 Hardison Ernest 425-9280 425-8000 Californi 4788 **Kellogg** intersects 1012 Schwartz Wm J 425-5513 16 1013 Fockler Bernice Mrs O MARINA BLVD - From State 425-6135 Highway 12 south, 1 east of 20 Mulbery Cordelia intersects 1100 Threlkeld Edwin © 422-1777 513 Malpass Herbert H @ 425-1101 Durbin Donald D @ 425-7213 1102 Sutcliff Wm H 425-6965 9291 515 Blaney Joseph O 1103 Martinez Fred W 425-0992 908 Hurtado John N @ 425-8156 916 Buzzini John P 425-9165 1104 Cornett Gene B @ 425-4012

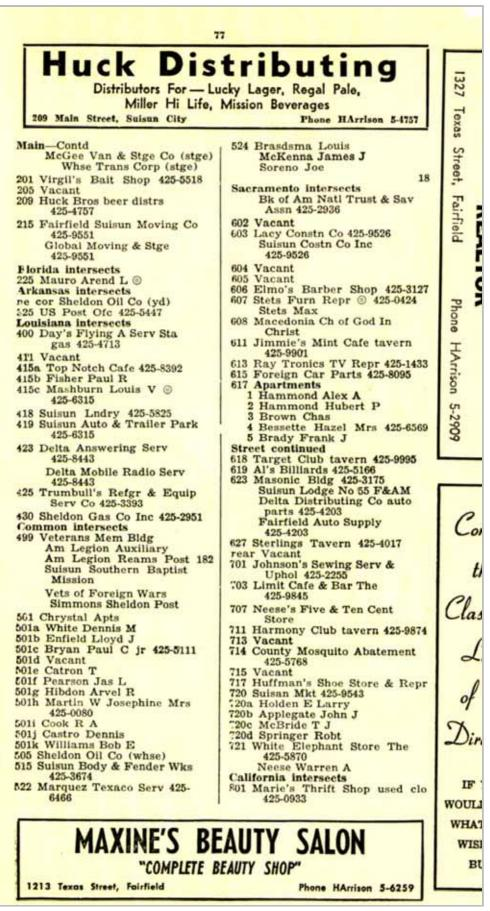


Target Street

Cross Street

Source Polk's City Directory

MAIN ST 1963



get Street	Cross Street Sour	<u>ce</u>
/	- Polk's (City Directory
	MAIN ST 1963	
<u>g</u> erud		HO
Dorau		S
uto	/ \ PHOTOGRAPHY	
luiv	Main—Contd 503 Odd Fellows Hall 425-4718	1 8
anto	Crystal Rebeckah Lodge No	
arts	46 Improved Order of Redmen	
	Apache Tribe No 290 Pythian Sisters Lodge No	22
Parts	139 Solano Centre Encampmen	2
essories	Suisun Council 205 Decree of	
Tools	Pocahontas Suisun Lodge No 78 (IOOF)	
0015	805 Vacant 807 Day & Nite Laudromat	22
Two	425-9989 815 Koch Lenora D Mrs © 425-2116	
cations	817 Hess Wm 425-1125 817 ^{1/2} Votero Kelly 425-8765	2
	E19 Elberfeld Albert	2
ir Base	Orth Darrell W 425-2438 821 Wooliver Arlie F @ 425-3537	2
arkway	Bradford Freddie 823 Martin James S © 425-5438	2
7-3361	Morgan intersects 901 Christian Science Soc Ch	2
Texas St.	425-2876	2
5-6417	902 Murfin Harold E 904 Vacant	2
3-0417	905 Christian Science Reading Rm 907 Engell Carl C ⊚ 425-4851	2
	908 Grable Richd W © 425-8494 Line intersects	22222
	1000 Turner Mary B Mrs 💿	2
	425-4561 1001 Castro Manuel © 425-2483	
OUR	1004 Baciarini Victor P ⊚ 425-4295 1005 McGinty Clements	
YTE	1006 Vacant 1008 Armstrong Chas W ©	12
D	1009 Bayona Frank	2222 2222 2222 2222 2222 2222 2222 2222 2222
100	2012 Green Donald R 425-1138 1013 Fockler Bernice Mrs	Ĩ
1	Cordelia intersects 20	
R	1100 Threlkeld Edwin R 425-5794 1101 Root Marjorie S Mrs ()	
E	425-4588	0542
С	1103 Davis Lester D ⊚ 425-4470 1102 Buzzini John P 425-9165	
T	1104 Cornett Gene B ⊚ 425-4012 1105 McCartney Wm A ⊚	2222
	425-4449	2
0	1106 Castro Robt A © 425-9313 1107 Snedeker Leslie 425-2445	
R	1108 Baracosa Manuel © 425-9739 1109 Cornett Hollis C 425-3643	2
Y	1110 Taylor Elwood A 425-8345 1111 McConnell S W © 425-2308	2
ROBE	20	1000
RORS	MAPLE — From 1161 Washing- ton east	3
mercial	200 Basa Emilio S 201 Hamilton Wm D 425-8824	8778
ife	202 Glasgow Darrel S 425-4989	2 20 2

Downtown Waterfront Specific Plan

Main Street Suisun City, CA 94585

Inquiry Number: 4389976.9 August 26, 2015

The EDR Aerial Photo Decade Package



5 Armstrong Road, 4th Floor Shelton, Connecticut 06484 Toll Free: 800.352.0050 www.edmet.com

EDR Aerial Photo Decade Package

Environmental Data Resources, Inc. (EDR) Aerial Photo Decade Package is a screening tool designed to assist environmental professionals in evaluating potential liability on a target property resulting from past activities. EDR's professional researchers provide digitally reproduced historical aerial photographs, and when available, provide one photo per decade.

When delivered electronically by EDR, the aerial photo images included with this report are for ONE TIME USE ONLY. Further reproduction of these aerial photo images is prohibited without permission from EDR. For more information contact your EDR Account Executive.

Thank you for your business. Please contact EDR at 1-800-352-0050 with any questions or comments.

Disclaimer - Copyright and Trademark Notice

This Report contains certain information obtained from a variety of public and other sources reasonably available to Environmental Data Resources, Inc. It cannot be concluded from this Report that coverage information for the target and surrounding properties does not exist from other sources. NO WARRANTY EXPRESSED OR IMPLIED, IS MADE WHATSOEVER IN CONNECTION WITH THIS REPORT. ENVIRONMENTAL DATA RESOURCES, INC. SPECIFICALLY DISCLAIMS THE MAKING OF ANY SUCH WARRANTIES, INCLUDING WITHOUT LIMITATION, MERCHANTABILITY OR FITNESS FOR A PARTICULAR USE OR PURPOSE. ALL RISK IS ASSUMED BY THE USER. IN NO EVENT SHALL ENVIRONMENTAL DATA RESOURCES, INC. BE LIABLE TO ANYONE, WHETHER ARISING OUT OF ERRORS OR OMISSIONS, NEGLIGENCE, ACCIDENT OR ANY OTHER CAUSE, FOR ANY LOSS OF DAMAGE, INCLUDING, WITHOUT LIMITATION, SPECIAL, INCIDENTAL, CONSEQUENTIAL, OR EXEMPLARY DAMAGES. ANY LIABILITY ON THE PART OF ENVIRONMENTAL DATA RESOURCES, INC. IS STRICTLY LIMITED TO A REFUND OF THE AMOUNT PAID FOR THIS REPORT. Purchaser accepts this Report AS IS. Any analyses, estimates, ratings, environmental risk levels or risk codes provided in this Report are provided for illustrative purposes only, and are not intended to provide, nor should they be interpreted as providing any facts regarding, or prediction or forecast of, any environmental risk for any property. Only a Phase I Environmental Site Assessment performed by an environmental professional can provide information regarding the environmental risk for any property. Additionally, the information provided in this Report is not to be construed as legal advice.

Copyright 2015 by Environmental Data Resources, Inc. All rights reserved. Reproduction in any media or format, in whole or in part, of any report or map of Environmental Data Resources, Inc., or its affiliates, is prohibited without prior written permission.

EDR and its logos (including Sanborn and Sanborn Map) are trademarks of Environmental Data Resources, Inc. or its affiliates. All other trademarks used herein are the property of their respective owners.

Date EDR Searched Historical Sources:

Aerial Photography August 26, 2015

Target Property:

Main Street Suisun City, CA 94585

<u>Year</u>	<u>Scale</u>	<u>Details</u>	<u>Source</u>
1937	Aerial Photograph. Scale: 1"=800'	Flight Year: 1937	Laval
1947	Aerial Photograph. Scale: 1"=800'	Flight Year: 1947	USGS
1957	Aerial Photograph. Scale: 1"=800'	Flight Year: 1957	Cartwright
1968	Aerial Photograph. Scale: 1"=800'	Flight Year: 1968	USGS
1974	Aerial Photograph. Scale: 1"=800'	Flight Year: 1974	USGS
1982	Aerial Photograph. Scale: 1"=800'	Flight Year: 1982	USGS
1993	Aerial Photograph. Scale: 1"=500'	/DOQQ - acquisition dates: 1993	USGS/DOQQ
1993	Aerial Photograph. Scale: 1"=500'	/DOQQ - acquisition dates: 1993	USGS/DOQQ
1993	Aerial Photograph. Scale: 1"=500'	/DOQQ - acquisition dates: 1993	USGS/DOQQ
1993	Aerial Photograph. Scale: 1"=500'	/DOQQ - acquisition dates: 1993	USGS/DOQQ
1998	Aerial Photograph. Scale: 1"=800'	Flight Year: 1998	USGS
2005	Aerial Photograph. Scale: 1"=500'	Flight Year: 2005	USDA/NAIP
2005	Aerial Photograph. Scale: 1"=500'	Flight Year: 2005	USDA/NAIP
2005	Aerial Photograph. Scale: 1"=500'	Flight Year: 2005	USDA/NAIP
2005	Aerial Photograph. Scale: 1"=500'	Flight Year: 2005	USDA/NAIP
2006	Aerial Photograph. Scale: 1"=500'	Flight Year: 2006	USDA/NAIP
2006	Aerial Photograph. Scale: 1"=500'	Flight Year: 2006	USDA/NAIP
2006	Aerial Photograph. Scale: 1"=500'	Flight Year: 2006	USDA/NAIP
2006	Aerial Photograph. Scale: 1"=500'	Flight Year: 2006	USDA/NAIP

Year 2009	<i>Scale</i> Aerial Photograph. Scale: 1"=500'	Details Flight Year: 2009	<i>Source</i> USDA/NAIP
2009	Aerial Photograph. Scale: 1"=500'	Flight Year: 2009	USDA/NAIP
2009	Aerial Photograph. Scale: 1"=500'	Flight Year: 2009	USDA/NAIP
2009	Aerial Photograph. Scale: 1"=500'	Flight Year: 2009	USDA/NAIP
2010	Aerial Photograph. Scale: 1"=500'	Flight Year: 2010	USDA/NAIP
2010	Aerial Photograph. Scale: 1"=500'	Flight Year: 2010	USDA/NAIP
2010	Aerial Photograph. Scale: 1"=500'	Flight Year: 2010	USDA/NAIP
2010	Aerial Photograph. Scale: 1"=500'	Flight Year: 2010	USDA/NAIP
2012	Aerial Photograph. Scale: 1"=500'	Flight Year: 2012	USDA/NAIP
2012	Aerial Photograph. Scale: 1"=500'	Flight Year: 2012	USDA/NAIP
2012	Aerial Photograph. Scale: 1"=500'	Flight Year: 2012	USDA/NAIP
2012	Aerial Photograph. Scale: 1"=500'	Flight Year: 2012	USDA/NAIP

